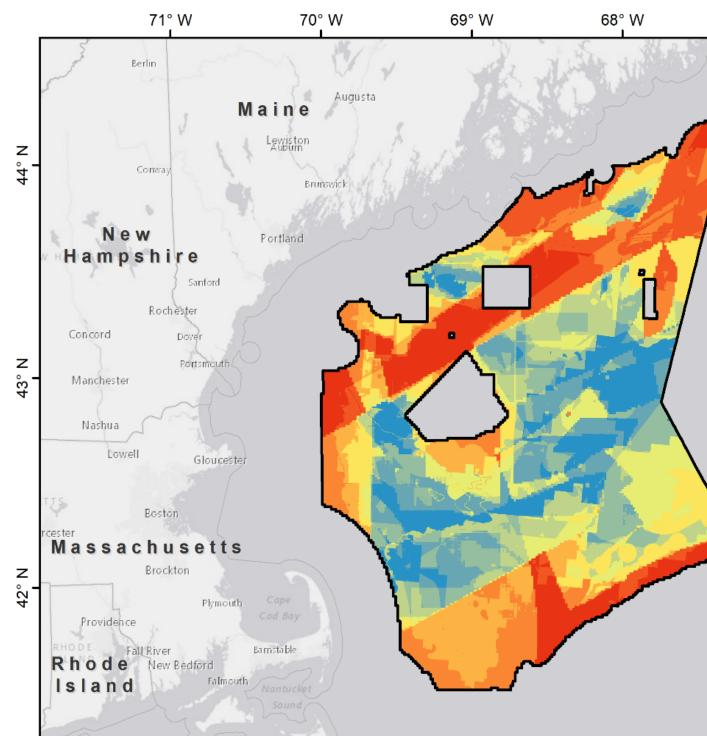
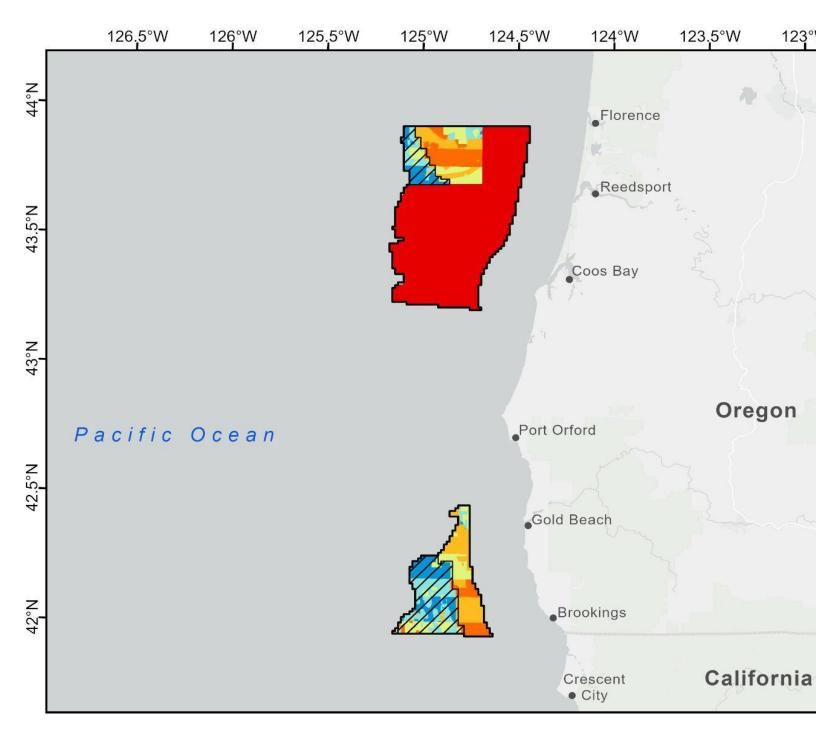


Regional spatial modeling results



Gulf of Maine

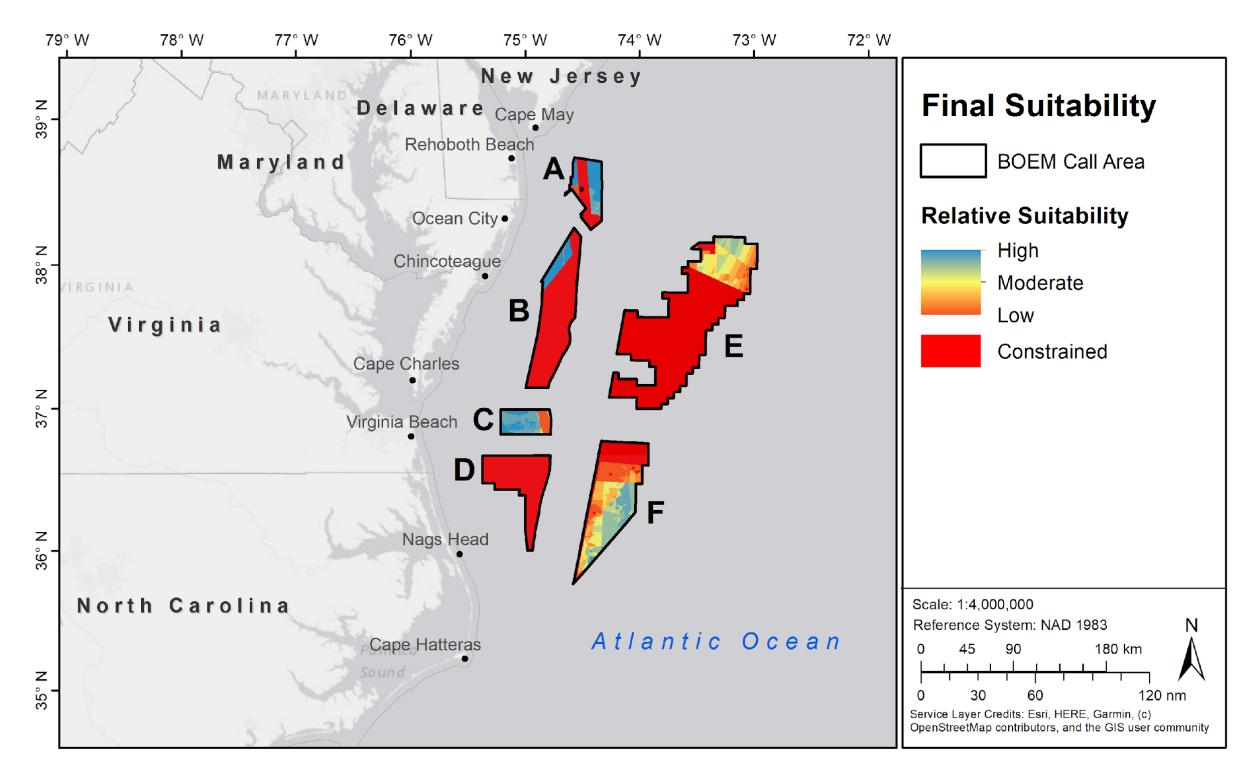


Oregon

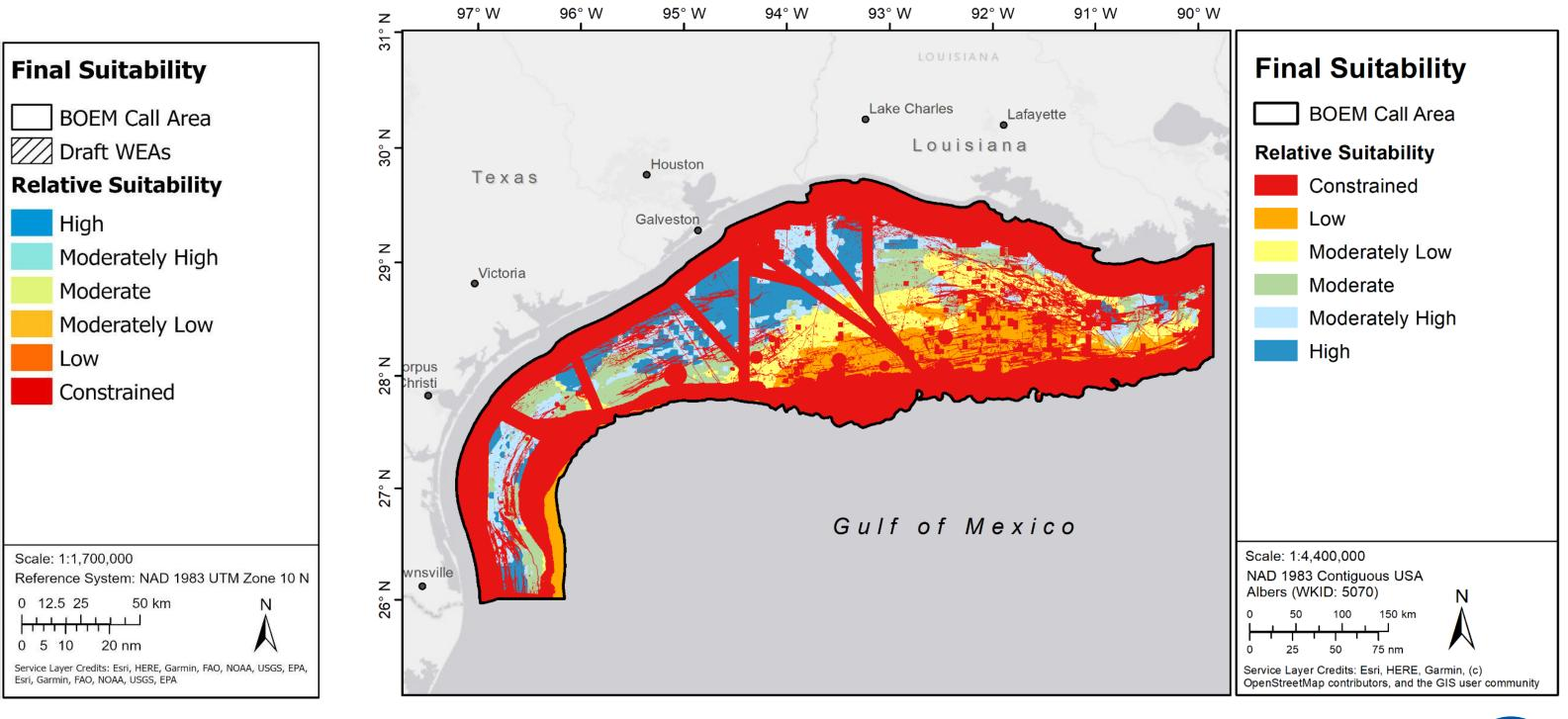
67° W	
	Final Suitability BOEM Call Area
/	Relative Suitability
	High
	- Moderate
	Low
<u>\</u>	
	Scale: 1:3,000,000
	Reference System: NAD 1983 UTM Zone 19N
	0 35 70 140 km N
	0 20 40 80 nm
	Service Layer Credits: Esri, HERE, Garmin, (c) OpenStreetMap contributors, and the GIS user community



123°W



Central Atlantic (Round One) BOEM





Gulf of Mexico



