# Finding of No Historic Properties Affected for the Issuance of a Commercial Lease for Coos Bay and Brookings Wind Energy Areas on the Outer Continental Shelf Offshore Oregon

#### **FINDING**

The Bureau of Ocean Energy Management (BOEM) has made a Finding of No Historic Properties Affected (Finding) for BOEM's potential issuance of a commercial lease for wind energy on the outer continental shelf offshore Oregon (Undertaking), pursuant to Section 106 of the National Historic Preservation Act (NHPA) (54 United States Code [U.S.C.] 306108) and the implementing regulations at 36 Code of Federal Regulations (CFR) § 800.4(d)(1), of the Section 106 regulations, "Protection of Historic Properties." BOEM will ensure this Finding is supported by BOEM's inclusion of lease and grant stipulations requiring lessees/grantees to avoid any cultural resources that are potentially eligible for listing on the National Register of Historic Places (NRHP) identified through a lessee's high-resolution geophysical surveys while conducting bottom-disturbing activities associated with site characterization activities.

#### DOCUMENTATION IN SUPPORT OF THE FINDING

# I. Description of the Undertaking

#### Summary

This document describes BOEM's compliance with Section 106 of the NHPA and documents the agency's Finding for the Undertaking including the issuing of commercial and research leases within the Coos Bay and Brookings wind energy areas (WEAs) offshore Oregon and granting rights-of-way (ROWs) and rights-of-use and easement (RUEs) in the region. BOEM has prepared this documentation in support of the Finding, following the standards outlined in 36 CFR § 800.11(d) (Documentation Standards). BOEM is providing this Finding and supporting documentation to the entities that have agreed to be consulting parties for the Undertaking (see the *Consultation with Appropriate Consulting Parties and the Public* section below). This Finding and supporting documentation will be made available for public inspection by placement on BOEM's public website prior to the Bureau issuing the leases.

#### Federal Involvement

The Energy Policy Act of 2005, Pub. L. No. 109-58, added Section 8(p)(l)(C) to the Outer Continental Shelf (OCS) Lands Act (OCSLA). This new section authorized the Secretary of the Interior to issue leases, easements, or ROWs on the OCS for the purpose of renewable energy development, including wind energy development (see 43 U.S.C. § 1337(p)(l)(C)). The Secretary delegated this authority to the former Minerals Management Service, now BOEM. Final regulations implementing the authority for renewable energy leasing under the OCSLA (30 CFR Part 585) were promulgated on April 22, 2009.

On February 7, 2024, BOEM announced that it had completed the Area Identification process to delineate the WEAs offshore Oregon, pursuant to 30 CFR § 585.211(b) (Appendix A). BOEM has determined that issuing commercial leases within the WEAs and granting ROWs and RUEs within the region constitutes an undertaking subject to Section 106 of the NHPA, and that the subsequent site characterization activities constitute activities that have the potential to cause effects on historic properties.

# Description of the Wind Energy Areas

The Oregon WEAs consists of two areas designated as Coos Bay and Brookings. (Figure 1). Table 1 provides the area in acres of each WEA, and the nearest linear distance in nautical miles from each WEA to shore.

Table 1: Oregon wind energy areas statistics.

Wind Energy Area (WEA)	Acres	Nearest point to Shore (nmi)	Max Depth (meters)	Min Depth (meters)	
Coos Bay WEA	61,203	~32	1,414	635	
Brookings WEA	133,792	~18	1,531	567	

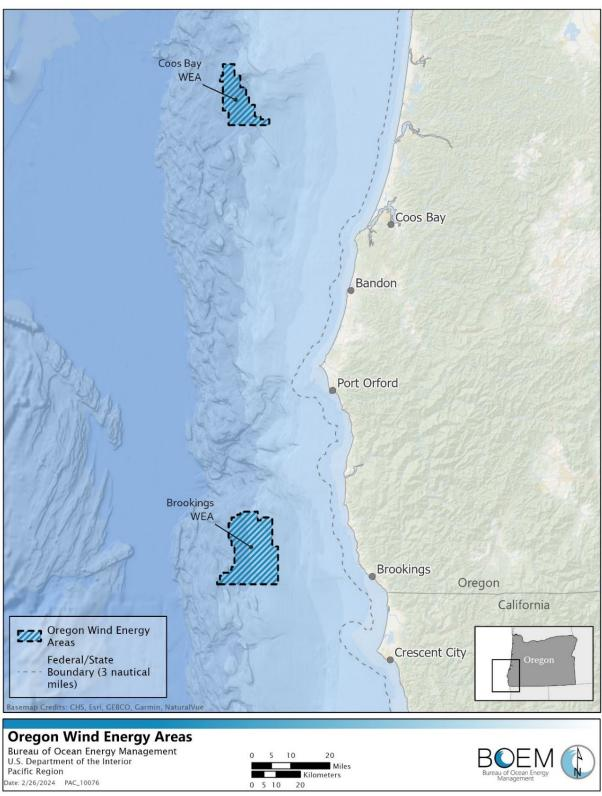


Figure 1: Coos Bay and Brookings Wind Energy Areas (black dotted outline with blue diagonal fill lines) Offshore Oregon.

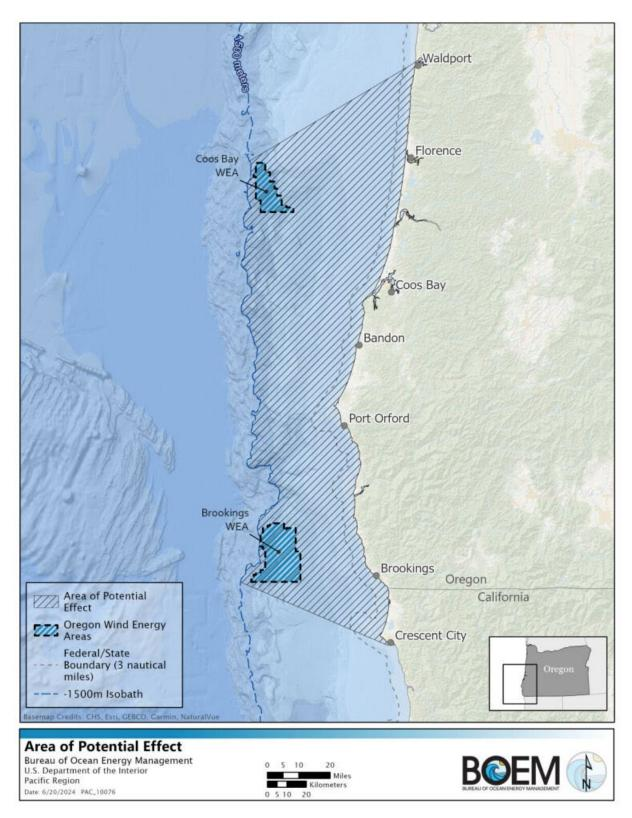


Figure 2: The Oregon WEAs (black dotted outline with blue diagonal fill lines) and area of potential effects (gray outline and diagonal fill lines)

# The Undertaking

The Undertaking includes the proposed issuance of commercial leases within the two WEAs and granting of ROWs and RUEs in the region (up to one lease per WEA) and takes into account the execution of associated site characterization activities on these leases or grants. A lessee must submit the results of site characterization surveys with their plans (e.g., 30 CFR § 585.610, § 585.626, and § 585.645). Although BOEM does not issue permits or approvals for these site characterization activities, it will not consider approving a lessee's plan if the required survey information is not included.

Site characterization activities include both high-resolution geophysical (HRG) surveys, which do not involve seafloor-disturbing activities, and geotechnical investigations, which may include seafloor-disturbing activities. Retrieval of lost equipment may occur, as necessary. HRG surveys are designed to acquire shallow hazards data, identify potential archaeological resources, characterize seafloor conditions, and conduct bathymetric charting. BOEM anticipates that HRG surveys would be conducted using the following equipment: swath bathymetry system, magnetometer/gradiometer, side-scan sonar, and shallow and medium (seismic) sub-bottom profiler systems. This equipment does not come in contact with the seafloor and is typically towed from a moving survey vessel that does not require anchoring. Within the WEAs, HRG surveys may use Autonomous Underwater Vehicles (AUVs) equipped with the same equipment to gather data at depth. AUVs also do not come in contact with the seafloor. BOEM does not consider an HRG survey to be an activity that has the potential to cause effects on historic properties, and this activity is not considered further in this Finding.

Geotechnical testing or sampling involves seafloor-disturbing activities and therefore has the potential to affect historic properties. Geotechnical testing is conducted to assess the suitability of sediments to hold an anchor or transmission cable under any operational and environmental conditions that might be encountered (including extreme events), and to document soil characteristics necessary for the design and installation of all proposed anchors and/or cables. Geotechnical investigation may include the use of equipment such as gravity cores, piston cores, vibracores, deep borings, and cone penetration tests, among others.

BOEM also anticipates cases where geotechnical testing methods may be employed as part of the identification of historic properties. In some instances, direct sampling may be the only available method of testing the presence or absence of horizons of archaeological potential within features of interest identified during geophysical survey.

The Undertaking does not, however, include cable installation or connection to shore-based facilities, installation of site assessment equipment (e.g., meteorological buoys), or consideration of commercial-scale wind energy facilities. Should a lessee propose to construct and operate a commercial-scale wind energy facility or the installation of a backbone transmission system, each would require the submittal of a separate plan to BOEM which would be reviewed in compliance with Section 106.

# Area of Potential Effects

As defined in the Section 106 regulations (36 CFR § 800.16(d)), the area of potential effects (APE) is the geographic area or areas within which an undertaking may directly or indirectly

cause alterations in the character or use of historic properties, if any such properties exist. The dimensions of the APE are influenced by the scale and nature of an undertaking and may be different for different kinds of effects caused by the undertaking.

The APE for this undertaking (Figure 2) is defined as the depth and breadth of the seabed that could potentially be affected by seafloor/ground-disturbing activities associated with site characterization activities. The APE for site characterization activities includes the discrete horizontal and vertical areas of the seafloor that may be impacted through geotechnical sampling, which may include the collection of core samples, soil borings, or other bottom-disturbing techniques that could directly affect historic properties on or below the seafloor, if present. Due to the depth of water within the WEAs, vessels involved in geotechnical sampling will likely not be anchored to the seafloor in the WEA, but rather hold station through a dynamic positioning system. In shallower waters closer to shore, vessels may anchor during geotechnical sampling.

Site characterization activities could occur within the Oregon WEAs and along corridors from the WEAs to the onshore energy grid. It is anticipated these routes (referred to in BOEM regulations as rights of way and rights of use) would consist of a minimum 200-foot-wide corridor centered on any anticipated cable locations. Because no ROW or RUE routes are considered as part of this undertaking have been issued, BOEM is uncertain of the exact location of these cable corridor surveys. However, BOEM can anticipate their geographic extent given that power generated from potential Oregon lease areas would need to be transmitted to shore, either directly from the lease areas by individual export cables to onshore cable landings and/or to offshore regional transmission system(s). These potential export cables are anticipated to be offshore Oregon near Coos and Curry Counties. Therefore, for the purposes of this undertaking, BOEM estimates that the APE associated with cable site characterization activities would occur within discrete corridors in the region between shore and the Oregon WEAs as far north as a line drawn between the northwestern corner of the Coos Bay WEA and central Oregon and as far south as a line drawn between the southwestern corner of the Brookings WEA and the northern California coastline (see Figure 1). On May 10, 2024, BOEM received a comment letter from Coquille Indian Tribe requesting an expansion of the western boundary of the APE to the 1500meter contour, northern boundary to include Waldport, OR, southern boundary to include Crescent City, CA, and eastern boundary to extend inshore to the nearest high-capacity electric transmission line. BOEM incorporated the suggested western, northern, and southern boundary, but for reasons listed below, the eastern boundary was left as the coastline.

Based on the distance from shore and the minor (in scale) and temporary manner in which site characterization studies will likely occur, BOEM has concluded that the equipment and vessels performing these activities will be indistinguishable from existing lighted vessel traffic from an observer onshore, including AUVs. Therefore, BOEM has not defined, as part of the APE, onshore areas from which the site characterization activities would be visible. In addition, there is no indication that the issuance of a lease or grant of a RUE or ROW and subsequent site characterization will involve expansion of existing port infrastructure. Therefore, onshore staging activities are not considered as part of the APE for this specific undertaking, as they would be minimal and indistinguishable from existing activities at port.

#### Consultation with Appropriate Parties and the Public

BOEM issued a Call for Information and Nominations on April 29, 2022, and released Draft WEAs on August 15, 2023, which started a 60-day comment period. BOEM held three in-person public meetings on September 26, 2023, in Gold Beach, OR; September 27, 2023, in Coos Bay, OR; and September 28, 2023, in Brookings, OR. BOEM accepted public comments in-person and virtually through October 31, 2023, extending beyond the original 60-day period. On February 7, 2024, BOEM published the Announcement of Area Identification (Area ID) Memorandum for the Commercial Wind Energy Leasing on the OCS offshore the State of Oregon. BOEM published a Notice of Intent to prepare an Environmental Assessment on February 14, 2024, which remained available for public review and comment through March 15, 2024. BOEM engaged with stakeholders through coordination with the Oregon Intergovernmental Renewable Energy Task Force (Task Force) throughout the process, including holding Task Force meetings beginning in 2011 through 2023. From October 2020 through October 2021, BOEM and the State of Oregon held 6 public webinars and over 60 meetings with Tribes, elected officials, the commercial fishing community, mariners, the academic and research community, environmental groups, industry, labor unions, and the general public. A summary of this engagement can be found in the Data Gathering and Engagement Summary Report published in January 2022 (BOEM 2022).

BOEM staff engaged and coordinated with Tribal Governments with known or potential interest in offshore wind activities offshore Oregon. In February 2021, BOEM invited engagement via formal letter to nine federally recognized Tribes in Oregon, listed below, on behalf of BOEM and Oregon's Department of Land Conservation and Development (DLCD). The letter deferred to each Tribal government's policies and preferences on whether the engagement would occur via government-to-government consultation or pre-consultation informational discussions, with preferences to include DLCD participation.

- Burns Paiute Tribe
- Confederated Tribes of Siletz Indians of Oregon
- Confederated Tribes of Coos, Lower Umpqua and Siuslaw Indians
- Confederated Tribes of the Grand Ronde Community of Oregon
- Confederated Tribes of the Umatilla Indian Reservation
- Confederated Tribes of the Warm Springs Reservation of Oregon
- Coquille Indian Tribe
- Cow Creek Band of Umpqua Tribe of Indians
- Klamath Tribes

In May 2021, BOEM invited engagement via formal letter to two federally recognized Tribes currently located in California with ancestral lands in Oregon, listed below:

- Elk Valley Rancheria
- Tolowa Dee-Ni' Nation

The Task Force includes members representing four Tribes in coastal Oregon: the Confederated Tribes of Siletz Indians of Oregon, the Confederated Tribes of Coos, Lower Umpqua and Siuslaw Indians, the Confederated Tribes of the Grand Ronde Community of Oregon, and the Coquille Indian Tribe.

BOEM continued to communicate with Tribes in a variety of ways including updates to Tribal representatives through email and telephone calls from BOEM staff, formal consultations as requested, and monthly updates to the West Coast Ocean Tribal Caucus, an entity within the West Coast Ocean Alliance.

BOEM is currently preparing an Environmental Assessment (EA) to consider potential environmental consequences of site characterization activities (i.e., biological, archaeological, geological, and geophysical surveys and core samples) and site assessment activities (i.e., installation of meteorological buoys) associated with issuing wind energy leases in the Oregon WEAs. The EA also considers potential environmental consequences of granting ROWs and RUEs for subsea cable corridors offshore Oregon and takes into account the execution of associated site characterization activities within these potential easements. The Draft EA was published on May 1, 2024, and BOEM held a public review and comment period for the EA, which closed on June 14, 2024. There were several comments requesting BOEM engage early with Tribes and other consulting parties in the Section 106 process, address sacred sites as Traditional Cultural Properties (TCPs) or Traditional Cultural Landscapes (TCLs), and analyze cumulative impacts to cultural properties. Additional comments reiterated the need for lessees to analyze high-resolution geophysical data before any geotechnical testing occurs and to avoid cultural resources that are potentially eligible for listing on the NRHP. None of the other comments received concerned historic properties, the scope of historic property identification efforts, or any other topic relevant to the Section 106 review of the Undertaking that is the subject of this Finding.

BOEM initiated Section 106 consultation for the undertaking of issuing a commercial lease and the issuance of ROW/RUE grants within the Oregon WEAs by sending an e-mail, including an electronic copy of the initiation letter, on February 15, 2024, to the Oregon State Historic Preservation Office (SHPO) and the Advisory Council on Historic Preservation (ACHP). On February 12, 2024, BOEM sent an electronic copy of the invitation letter, with a hardcopy mailed on February 13, to consult to the following 17 federally recognized Tribes:

- Burns Paiute Tribe
- Confederated Tribes of Coos, Lower Umpqua and Siuslaw Indians
- Confederated Tribes of Siletz Indians
- Confederated Tribes of the Grand Ronde Community of Oregon
- Confederated Tribes of the Umatilla Indian Reservation
- Confederated Tribes of the Warm Springs Reservation of Oregon
- Coquille Indian Tribe
- Cow Creek Band of Umpqua Tribe of Indians
- Elk Valley Rancheria
- Hoh Tribe
- Karuk Tribe
- Klamath Tribe
- Makah Tribe
- Quileute Tribe
- Quinault Indian Nation
- Shoalwater Bay Tribe

#### Tolowa Dee-Ni' Nation

Karuk Tribe, Tolowa Dee-Ni' Nation, Coquille Indian Tribe, the Confederated Tribes of Coos, Lower Umpqua and Siuslaw Indians, and Elk Valley Rancheria responded requesting to be consulting parties. Separately through consultation, Resighini Rancheria requested to be informed of Oregon offshore wind energy activities, and they have been included in this Section 106 consultation. The remaining 12 federally recognized Tribes did not respond to BOEM's invitation to consult; however, BOEM has elected to include these Tribes in the draft Findings document review. ACHP provided a letter dated February 27, 2024, declining the invitation to be a consulting party, unless determined, through consultation, the Undertaking will adversely affect historic properties.

The list of potential Section 106 consulting parties for the Undertaking was developed and included Federal and State agencies, local governments, and non-governmental organizations including historical societies, museums, and historic preservation organizations (see Appendix B). An electronic copy of the letter of invitation to consult was sent via e-mail on February 15, 2024, to 15 individuals representing over a dozen organizations, informing them about the undertaking and inviting them to be an NHPA Section 106 consulting party. These letters, in part, solicited comment and input regarding the identification of, and potential effects on, historic properties from leasing and site assessment activities for the purpose of obtaining public input for the Section 106 review (36 CFR § 800.2(d)(3)) and to determine their interest in participating as a consulting party (see Appendix B). Oregon's DLCD responded via email on March 18, 2024, accepting the invitation to be a consulting party.

BOEM received requests to become consulting parties from a total of eight entities. As mentioned above, BOEM also included the 12 federally recognized Tribes from which no response was received as reviewers of the draft Findings with an additional opportunity to accept the invitation to be a consulting party. BOEM shared this Finding in draft form with the consulting parties including federally recognized Tribes, Oregon SHPO, and Oregon DLCD on April 30, 2024 for an initial 45-day review. No comments were received from consulting parties, other than the letter from Coquille Indian Tribe on May 10, 2024 requesting changes to the APE, previously discussed in the description of the APE. On June 21, 2024, BOEM shared this Finding in draft form with the federally recognized Tribes, Oregon SHPO and Oregon DLCD for a 30-day standard review and comment period. BOEM received concurrence on this Finding from the Oregon SHPO on July 23, 2024 (Appendix C). Coquille Indian Tribe provided a comment letter on July 18, 2024 expressing there is a lack of data on historic properties and cultural resources, that transmission corridors have not been included adequately in the APE, and BOEM's requirement of qualified marine archaeologists disqualifies THPOs from contributing to analyses. BOEM provided a response letter on July 29, 2024 to Coquille Indian Tribe and consulting parties addressing all comments in the letter. The Confederated Tribes of Coos, Lower Umpqua and Siuslaw Indians provided a comment letter on July 26, 2024 stating they support Coquille Indian Tribe's comments. They added the request to incorporate conditions from the Oregon Department of Land Conservation and Development's (DLCD) Consistency Determination (CD), ensure Tribes are invited to review all plans, surveys, and results, invited to participate in bottom-disturbing activities, and receive notification within 24 hours of any discovery of unanticipated finds. These requests are incorporated as conditions within DLCD's CD. A response letter to the Confederated Tribes of Coos, Lower Umpqua and Siuslaw Indians

was also sent to all consulting parties on July 29, 2024. Both Coquille Indian Tribe and the Confederated Tribes of Coos, Lower Umpqua and Siuslaw Indians disagreed with this Finding. However, pursuant to 36 CFR § 800.3, the undertaking does not occur on Tribal lands and the Finding has followed 36 CFR § 800.4(d) for determination that no historic properties affected with concurrence from Oregon SHPO. No other comments were received on this Finding. Per 36 CFR § 800.4(d)(1)(i), "If the SHPO/THPO [Tribal Historic Preservation Officer], or the Council if it has entered the section 106 process, does not object within 30 days of receipt of an adequately documented finding, the agency official's responsibilities under section 106 are fulfilled."

# II. Description of the Steps Taken to Identify Historic Properties

BOEM has reviewed existing and available information regarding historic properties that may be present within the APE, including any data concerning potentially eligible cultural resources not yet identified. Sources of this information include consultation with the appropriate parties, including the Oregon SHPO, information gathered through BOEM-funded studies, and accessing the Oregon Historic Sites Database and Archaeological Records Remote Access (OARRA).

Relevant BOEM studies include an updated desktop assessment of archaeological resource potential on the Pacific OCS (ICF 2013). The study modelled submerged paleo-landform and pre-European contact archaeological potential based on reconstruction of sea level rise, human settlement patterns, and site formation and preservation conditions. The ICF report also compiled information on reported shipwrecks in the Pacific Shipwreck Database. While BOEM's Pacific Shipwreck Database does not have all shipwrecks located on the Pacific OCS, it does provide baseline information for corroborating and supporting identification efforts. In many cases, the locational accuracy of database entries varies greatly. BOEM built onto that study with actual testing for potential submerged, pre-contact archaeological sites on the Pacific OCS using methods such as sediment coring and other ground-truthing techniques, while refining the paleoshoreline models for the Pacific coast (BOEM 2021). To supplement this research, BOEM also reviewed the National Oceanic and Atmospheric Administration's (NOAA) Automated Wreck and Obstruction Information System (AWOIS) database to identify additional known shipwrecks or unidentified submerged obstructions within the APE (NOAA 2016). BOEM also performed file searches within the Oregon SHPO's cultural resources databases on April 19, 2024 to identify any known historic properties within the APE.

To date, the Oregon WEAs have not been subjected to a complete and comprehensive archaeological identification survey; however, the types of historic properties expected to be present within the APE include marine archaeological resources, which are the physical remnants of past human activity that occurred at least 50 years ago and are submerged underwater and can include both pre-contact and historic-period archaeological sites.

Given the water depths of the WEAs (567 to 1,531 m (1860 to 5023 ft)) and our understanding of submerged pre-contact archaeological site modeling offshore Oregon, we do not expect to find intact, submerged pre-contact sites in the WEAs. The potential for inundated pre-contact archaeological sites would be expected shoreward of the 130 m (426 ft) bathymetric contour (Clark et al. 2014). Submerged historic archaeological sites, like shipwrecks, could be present in the WEAs. The potential to encounter historic period shipwrecks shoreward of the WEA

increases closer to the coast; there are 95 verified and reported shipwreck site within the current APE (Appendix D).

# Pre-contact Historic Properties

During the Late Pleistocene, at the Last Glacial Maximum (20,000 years before present [B.P.]), the glaciers that covered vast portions of Earth's surface sequestered massive amounts of water as ice and lowered global sea level approximately 130 m (426 ft) (ICF 2013; Clark et al. 2014). We know that the WEAs are in depths that well-exceed 130 m, and we also know there are still vast portions of the APE that overlap into areas where the continental shelf off Oregon was previously exposed up until about ~2,000 BP.

The following paragraphs are borrowed from the *Inventory Analysis of Coastal and Submerged Archaeological Site Occurrence on the Pacific Outer Continental Shelf* (ICF 2013:10-12):

# Oregon Coast

The division between the Washington and Oregon coasts lies at the mouth of the Columbia River, which forms Oregon's northwestern border. Lacking influence from Late Wisconsinan ice sheet glaciers, Oregon's coastline is similar to Washington's western margin and is dominated by narrow beaches and high rocky headlands backed by abruptly rising Coast Range Mountains. Larger embayments caused by rising sea levels drowning river basins are few, represented by Tillamook Bay, Netarts Bay, Siletz Bay, Yaquina Bay, Alsea Bay, and Coos Bay.

Coastal Washington, Oregon, and northern California lie to the east of the Cascadia Subduction Zone (CSZ), a shallow reverse fault marking the convergent boundary between the Juan de Fuca oceanic plate and the North American continental plate (Darienzo and Peterson 1990; McNeill et al. 1998). Subduction of the Juan de Fuca plate beneath the continent produces strain along part of the plate interface, the locked zone, which resists slip by frictional forces. Along the coast, strain accrues slowly between earthquakes causing gradual uplift of the land (0–5 millimeters [mm] per year) (Mitchell et al. 1994). When stresses caused by the subduction process overcome the frictional strength of the locked zone, slip on the plate interface releases elastic strain as an earthquake. Coastal regions that are raised between earthquake events suddenly subside downward during an earthquake, producing widespread coastal subsidence of as much as 2–3 meters (Witter et al. 2003). As the stress is reduced during a CSZ earthquake, the subducting Juan de Fuca plate becomes locked and begins to accumulate strain once again. The accumulation of interseismic strain along the CSZ causes the coastal margin of Washington, Oregon, and northern California to resume their various rates and motions of crustal deformation once again.

Although Oregon does not share the same degree of glacioisostatic effects that are seen farther north in Washington, British Columbia and Alaska (Clark et al. 2014), its coastal landscape experiences significant neotectonic deformation due to its proximity to the CSZ, which lies offshore of the outer continental shelf. Small-scale, upper plate faults and folds associated with the CSZ also deform portions of the Oregon coast mainland (Goldfinger et al. 1992, 1997; McNeill et al. 2000). Active folds and faults on the inner continental shelf generally trend parallel and perpendicular to the coastline and deformation front, respectively (Goldfinger et al. 1992; Goldfinger 1994) and have a significant influence on the formation of raised marine terraces, headlands, estuaries, and bays (Kelsey 1990; Kelsey et al. 1996; McNeill et al. 1998;

Kelsey et al. 2002; Witter et al. 2003). Many prominent embayments along the Oregon coast are associated with synclinal folding or lie on the downthrown sides of high-angle faults or are submerged river valleys (e.g., Yaquina Bay), while headlands and differentially uplifted marine terraces generally correlate with anticlines or the upthrown side of high-angle faults (Muhs et al. 1990; Kelsey 1990; Kelsey et al. 1996; McNeill et al. 1998). The local behaviors of upper plate faults cause greater or lesser amounts of uplift, producing rocky headlands, bays, and dune-infilled lowlands. Greater or lesser degrees of coseismic subsidence may occur in any given area due to the nature and behavior of local geologic structures during great CSZ earthquakes.

The following paragraphs are adapted from the ICF (2013:21-26):

Assessing Cultural Resources on Oregon's Continental Shelf

Precontact coastal foragers used a range of natural resources that were distributed across Oregon's paleocoastal landscape and into areas of the modern North American coast. Marine transgression influenced the position of these natural paleocoastal resources and the archaeological sites related to their use. As sea levels rose after the last glacial maximum (LGM) (i.e., the most recent time during the Last Glacial Period when ice sheets were at their greatest extent), landward (i.e., eastward) compression of the Pacific OCS coastal landscape forced precontact foragers to move farther and farther inland to stay above shifting shorelines and to access shifting resource areas. Precontact sites on the Pacific OCS may hold evidence of foraging activities related to the proximal location of different kinds of environmental zones at different points in time. For example, parts of the Pacific OCS paleolandscape that are farther inland at any point in time might hold sites related to interior resource use. In time, rising sea levels cause outer coast environments (e.g., estuarine, littoral) to shift inland.

Where site formation processes promote the development of stratified geological records and where precontact peoples continued using the same sites through time, we expect to see situations where earlier archaeological components related to inland terrestrial and riverine resource use are buried by younger deposits bearing archaeological evidence of people using estuarine or littoral ecosystems at the same location. In this way, the vertical order of site functions recorded in stratified archaeological sequences should not only reflect the transgressive sequence of post-LGM environmental change but also the original lateral distribution of cultural activities in the coastal landscape. Archaeological evidence of this phenomenon has been reported from stratified sites found on Oregon's modern shoreline, examples of which include Neptune (Lyman and Ross 1988a; Ross 1976; Jenevein 2010), Devils Kitchen (Hall et al. 2005; Davis et al. 2006), and Indian Sands (Davis et al. 2004; Davis 2006; Davis 2008; Davis et al. 2008; Davis 2009a, 2009b; Davis and Willis 2011). At these three sites, older basal archaeological components contain higher quantities of lithic debitage and tools, and fire cracked rock; and lack marine shells. Younger overlying components include shell midden layers.

Any precontact sites created on the paleolandscape of the Pacific OCS would be subject to the effects of marine inundation as rising sea levels advanced the shoreline of the Pacific Ocean farther to the east. Opinions vary on how marine inundation would have affected the formation and preservation of archaeological sites. Kraft et al. (1983) suggest that rapid marine transgression might quickly inundate sites on the continental shelf without significant erosive effects, whereas Inman (1983) argues that erosion should be widespread, and sites are unlikely to

be preserved but in exceptional still-stand circumstances where protective ecological and geomorphic contexts associated with lagoons and terraces are created. In their previous review of Pacific OCS submerged site potential, Snethkamp et al. (1990: III–102) offer several insights:

In general, the same classes of physiographic locations that have a high potential for site preservation on land offer the highest potential for preservation during and following the process of inundation. For example, sites that are buried by a protective covering of sediments are much less likely to have been impacted by wave erosion during inundation than are exposed sites. At least three factors affect the degree of wave erosion likely to impact a site: burial prior to inundation, the duration of exposure in the intertidal zone, and the intensity of wave energy. Burial of terrestrial sites is one of the best mechanisms for increasing the chances of survival during inundation. Sites that are most likely to become buried in a terrestrial setting occur in alluvial environments such as river floodplains and terraces. As a result, submerged riverine meander belts have been judged to be one of the most likely settings to contain preserved precontact sites on the continental shelf.

Alluvial burial of precontact sites on the Pacific OCS prior to marine transgression seems probable, given what we know about sedimentation histories from Oregon's coastal rivers and bays. Stratigraphic evidence from Alsea Bay, located on Oregon's central coast, shows about 55 meters of sediment accumulation occurred during the Holocene (Peterson et al. 1984). From 10,000 to 7,500 radiocarbon years before present (RYBP), sedimentation rates ranged between 4 and 7 mm/year. An average of 11 meters of sediment accumulated in the bay between 7,500 and 5,000 RYBP. After 5,000 RYBP, sedimentation rates in Alsea Bay fell to ca. 2.1 mm/year, reflecting a decline in the rate of eustatic sea-level rise and corresponding alluvial aggradation. To the north, stratigraphic records from Oregon's Tillamook Bay indicate that about 32 meters of sediment accumulated during the Holocene (Glenn 1978), with depositional rates at 20 mm/year seen before 7,000 RYBP and ca. 2 mm/year after 7,000 RYBP. Punke and Davis (2006) report details of Holocene depositional patterns from a 27-meter-long core recovered from the Sixes River valley, which is located on Oregon's southern coast, just north of Cape Blanco. Wood charcoal found at the base of the core in organic-bearing marsh sediments returned a radiocarbon age of  $10,190 \pm 60$  RYBP. Kelsey et al. (2002) reported dated cores extending 7 meters into the Sixes River floodplain, which revealed a stratigraphic record spanning the last 6,000 radiocarbon years. Taken together, the Kelsey et al. (2002) and the Punke and Davis (2006) cores indicate that the Sixes River aggraded 21 meters of sediment between 10,190 and 6,000 RYBP, at a rate of 5 mm/year. After 6,000 RYBP, Sixes River sedimentation rates slowed considerably to 1 mm/year. Punke and Davis (2006: 336) state, "The rates and amount of sedimentation recorded at the Sixes River since the Late Pleistocene appear to be typical of Oregon coastal river valleys."

Coastal streams accumulate sediments in their lower reaches where sediment-laden river discharge meets an opposing influx of tidal waters or the stream enters a lower gradient, less constrained embayment. In such a context, the physical competency of coastal streams is greatly reduced, causing most of their sediment load to fall out of suspension or traction and become deposited. Past stream systems on the paleolandscapes of the Pacific OCS would also respond to marine transgression by accumulating sediment in their lower reaches. As marine transgression

moved shorelines farther inland, this sedimentation zone would translate farther and farther upstream in advance of the littoral zone. The rate of co-transgressive riverine aggradation for any particular stream system is expected to maintain a steadystate with sea level rise: all other factors being equal, riverine systems will respond to high rates of marine transgression by accumulating greater amounts of sediment over shorter periods of time; periods of slow sea level rise will be matched by relatively lower rates of alluvial aggradation. Ultimately, we may find that the total amount of stream aggradation that occurred in such a co-transgressive relationship might be the same across the Pacific OCS; only the amount of time represented by the accumulation of riverine sediments might change from place to place.

Those parts of the Pacific OCS that lie outside of the influence of stream deposition, including open coastlines and adjacent headlands, are subject to different kinds of site formation processes before and after inundation. Numerous uplifted marine-cut terraces and coastal plains are seen along the modern coastlines of Washington, Oregon, and California. Based on the stratigraphy of several headland sites from the Oregon coast, Davis et al. (2008) describe different site formation scenarios that create distinct patterns of archaeological resolution in non-riverine coastal sites. At one end of the continuum, Davis et al. (2008) describe sites that are largely cut off from receiving significant quantities of sediment through time, and, as a result, appear as timeaveraged archaeological deposits at or just beneath the surface. At the other extreme are sites bearing one or more cultural components that are entombed as discrete archaeological deposits within rapidly aggrading aeolian dunes. In terrestrial settings, the relative degree to which a coastal or headland site is buried and remains buried over time is expected to play an important role in determining whether it might survive any erosive effects of initial inundation. The accumulation of sediment over an archaeological component will offer a protective buffer against erosion, to some degree at least. Because open coastal and headland sites are associated with topographic projections, they may receive a much greater degree of erosional damage than sites buried in alluvial floodplains, which lie in topographically depressed portions of the landscape. Whether or not open coastal and headland sites could ever accumulate enough sediment to mediate the erosive effects of marine transgression is unknown; however, it seems reasonable to expect that the relative degree of burial prior to inundation could play a greater or lesser role in promoting site preservation in a context of rising sea levels. In sum, we expect that sites associated with riverine settings, including bays and estuaries, will have a far greater chance of surviving the erosional effects of coastline advance; sites located along the open coastline and on adjacent headlands will probably receive greater erosional effects as rising sea levels apply the full force of the Pacific Ocean's littoral zone.

Ultimately, marine transgression submerged nearly all parts of the Pacific OCS landscape that were once connected to the North American mainland. We might expect that surficial sites or shallow buried sites might have been destroyed as the highest energy portion of the Pacific littoral zone passed over the Pacific OCS paleolandscape; however, the erosional effects of the Pacific's wave actions are expected to be reduced through time, as archaeological sites become inundated and submerged beneath ever deeper waters. To this point, Snethkamp et al. (1990: III-105) offer several key insights:

The subtidal zone includes all of the seafloor below the normal reach of high wave energy, and thus offers a mechanically stable environment for inundated sites. All of the continental shelf within the study area now is located within the subtidal zone. As sea

level rose, the intertidal zone migrated landward, leaving behind a basal transgressive sand layer in the subtidal zone. Once having "arrived" in the subtidal zone, buried sites would be relatively safe from additional mechanical degradation. As is true of sites in the intertidal zone, burial beneath sediments prior to inundation would play a significant factor in the survival of sites in the subtidal zone. A considerable number and variety of precontact sites undoubtedly would have survived the transition from terrestrial to subtidal setting.

While current models suggest the potential for archaeological findings along the southern Oregon and northern California coast that date back 15,000 years (Jenkins et al. 2012), the first people may have arrived over 20,000 years ago (Peltier and Fairbanks 2006, Raghavan et al. 2015). The abundant natural resources of the coast became vital to the lifeways and cultural identities of the Indigenous Peoples. The ocean and rivers of the region provided food, transportation, opportunities for trade, and the coastal landscapes, seascapes, and viewsheds became sacred cultural elements. Based on the location of nearshore portions of the APE and the preceding discussion on the geoarchaeology of coastal Oregon in the Late Pleistocene to Holocene, there is high potential for the presence of submerged precontact archaeological sites within nearshore areas of the APE shallower than 130 m depth of water, in buried river floodplains and terraces. Due to the depths of the Oregon WEAs (>567 m depth of water), the current seafloor was never exposed land prior to or at the LGM and is not likely to contain submerged pre-contact archaeological sites.

# Historic Period Historic Properties

Spanish explorations in the 16th century resulted in the first contact of Europeans with the Oregon coast. Juan Rodriguez Cabrillo's 1542-1543 voyage reached today's California-Oregon state line, followed by the arrival of Spanish explorers in 1602-1603 who ventured along the northern California coast to Coos Bay (Garcia 2023). In 1693, the Spanish galleon *Santa Cristo de Burgos* wrecked on Nehalem Split on a voyage from Manila to Acapulco laden with a cargo of beeswax; "the Beeswax Wreck" is the earliest known shipwreck in the Pacific Northwest (MAS 2020).

These voyages were followed by Captain James Cook's 1778-1789 expedition that gave initial notations of the Oregon coastline on a European map, noting the challenging sea conditions and rich natural resources of the area, particularly emphasizing the potential for a sea-otter trade (Lang 2022). In 1788, the Boston-based merchant vessel *Columbia Rediviva* sailed along the Oregon coast seeking to establish a triangular Boston-Northwest Coast-Canton trading route, targeting the trade of sea otter furs and Chinese tea and other goods (Howay et al. 1969). Subsequent visits of trade and exploration, including reports from the Lewis and Clark overland expedition of 1805-1806, led to the establishment of a permanent fur-trading post at Astoria in 1811, near the mouth of the Columbia River (named for the *Columbia Rediviva*).

This lucrative trade saw increasing numbers of American and European trappers and maritime traders along the Oregon coast, as well as contact and conflict with Native groups. The Chinook played a leading role in the maritime fur trade, controlling the flow of European goods along the Pacific-Plateau corridor and the trade relations between interior Native trading networks and European and American traders, but the Indigenous peoples of southern Oregon resisted close

trade relations with Euro-Americans in the early 19th century (Jetté 2006:5, 15). More Euro-American permanent settlements followed the establishment of the Oregon Trail in 1836, and the subsequent establishment of the Oregon Territory by the U.S. Congress in 1848.

In 1851, gold was discovered in Josephine County by sailors who had deserted their ship in Crescent City. This was followed by gold discovery in the beaches of Coos and Curry Counties, leading to mining settlements across southwestern Oregon and increased coastal shipping traffic. Meanwhile, as Oregon was formally admitted to the Union as a state in 1859, other Euro-American settlers in southwestern Oregon turned to agriculture, logging, and by the late 19th century, hydraulic mining, all of which dramatically transformed the Oregon landscape in the State's interior and coastline (Atwood and Gray 2024).

The creation of the Coos Bay Shipbuilding Company in the 1850s launched the first major shipbuilding business in the Coos Bay Estuary, with ships primarily used to transport lumber and coal along the coast (Beckham 1967). In the late 19th century, the U.S. Army Corps of Engineers further transformed Coos Bay to maximize its commercial use, building jetties, dredging, and deepening the shipping channel. By the early 20th century, World War I revived the shipbuilding industry in Coos Bay, with the construction of wooden steamships, though many of these were not completed in time for active service, though some shipyards remained active in naval ship construction through World War II (Tucker 2002).

The Oregon coastline was considered a military theatre of operations during World War II given the threat of Japanese attack that materialized in attacks on Fort Stevens, two aerial bombing runs near Brookings, and balloon bombs that resulted in civilian deaths. Two Japanese Imperial Navy submarines (I-25 and I-26) were stationed to the Pacific Northwest to attack naval vessels; in 1942, I-25 torpedoed SS *Camden* and *Larry Doheny*, both private tanker vessels. *Camden* was attacked off Coos Bay, received aid, but sank off the coast of Washington State under tow several days later. *Larry Doheny* was both torpedoed and sunk off Cape Sebastian and was the subject of recent archaeological inquiry (Hartmeyer 2023). In 1943, the U.S. Navy minesweeper YMS-133 sank while trying to cross the Coos Bay bar.

The unforgiving marine environment of Oregon's coast features unpredictable conditions and rough weather, resulting in an estimated three thousand shipwrecks in Oregon waters (Dewey 2022). The BOEM Pacific Shipwreck Database indicates 95 reported and verified shipwrecks within the APE as of April 19, 2024. No verified sites are currently located within the WEAs, though reported shipwreck *C.A. Klose*, a lumber vessel lost in 1905, may be close to or within the Coos Bay WEA. Three shipwrecks are verified to be within the APE, with one near Crescent City, CA, *Brother Jonathan*, listed on the NRHP.

#### III. Required Elements in the Lease

As described in the Draft EA (BOEM 2024b: Appendix E), BOEM will require lessees to avoid or minimize potential impacts on the environment by complying with regulatory requirements and conditions imposed by consultations. A subset of these best management practices are detailed in the Proposed Sale Notice (BOEM 2024c; Appendix C) and implemented through lease stipulations to reduce or eliminate potential risks or conflicts with specific environmental resources, including resources potentially eligible for listing on the NRHP. Implementation of these requirements through lease stipulations will ensure BOEM's Finding of No Historic

Properties Affected for this Undertaking is accurate, consistent with 36 CFR § 800.4(d)(1). The following stipulation will be included in Oregon leases to ensure the identification and avoidance of historic properties.

The following stipulations, designed to avoid impacts on offshore historic properties from ground-disturbing activities associated with site characterization surveys, would be included in commercial leases issued within the Oregon WEAs and ROWs and RUEs grants in the region:

- The lessee must not knowingly affect a potential archaeological resource without BOEM's prior approval.
- The lessee must provide the results of an archaeological survey with its plans.
- The lessee must ensure that the analysis of archaeological survey data collected in support of plan submittal and the preparation of archaeological reports in support of plan submittal are conducted by a Qualified Marine Archaeologist who meets the Secretary of the Interior's Professional Qualifications Standards (48 Federal Register 44738–44739) and has experience analyzing marine geophysical data.
- The lessee may only conduct geotechnical exploration activities in support of plan submittal in locations where an archaeological analysis of the results of geophysical surveys has been completed. This analysis must include a determination by a Qualified Marine Archaeologist as to whether any potential archaeological resources are present in the area that could be affected by bottom-disturbing activities.
- Geotechnical sampling activities must avoid any potential archaeological resources by a minimum of 164 feet (50 meters). The avoidance distance must be measured by the Qualified Marine Archaeologist from the maximum discernible extent of the archaeological resource.
- Upon completion of geotechnical exploration activities, a Qualified Marine Archaeologist must certify, in the lessee's archaeological report(s) submitted with a plan, that such activities did not affect resources potentially eligible for listing on the NRHP that were identified as a result of the HRG surveys performed in support of plan submittal, except as follows: in the event that the geotechnical exploration activities did affect potentially eligible cultural resources identified in the archaeological surveys without the lessor's prior approval, the lessee and the Qualified Marine Archaeologist who prepared the report must instead provide a statement documenting the extent of these impacts and why they were not avoided.

In addition, BOEM would require that the lessee comply with the unanticipated finds requirements at 30 CFR 585.802 and use the State of Oregon's Inadvertent Discovery Plan template form for the written notification to the lessor. The following elements would be included in leases issued within the Oregon WEAs and ROW and RUE grants in the region:

- If the lessee, while conducting site characterization activities in support of plan (i.e., COP and/or GAP) submittal, discovers a potential archaeological resource such as the presence of a shipwreck or pre-contact archaeological site within the project area, the lessee must:
  - o Immediately halt seafloor-disturbing activities in the area of discovery;
  - o Notify the lessor within 24 hours of discovery;

- Notify the lessor in writing by report within 72 hours of its discovery (see State of Oregon Inadvertent Discovery Plan (IDP) template form, Appendix F)
- Keep the location of the discovery confidential and take no action that may adversely
  affect the archaeological resource until the lessor has made an evaluation and
  instructs the applicant on how to proceed; and
- Oconduct any additional investigations as directed by the lessor to determine if the resource is eligible for listing in the NRHP (30 CFR 585.802(b)). The lessor will direct the lessee to conduct such investigations if: (1) the resource has been affected by the lessee's project activities; or (2) impacts on the resource cannot be avoided. If investigations indicate that the resource is potentially eligible for listing in the NRHP, the lessor will tell the lessee how to protect the resource or how to mitigate adverse effects on the site. If the lessor incurs costs in protecting the resource, under Section 110(g) of the NHPA, the lessor may charge the lessee reasonable costs for carrying out preservation responsibilities under the OCSLA (30 CFR 585.802(c–d)).

All conditions within Oregon's Department of Land Conservation and Development Consistency Determination, issued on July 17, 2024, will be required by lessees. In addition to the use of Oregon's IDP template for reporting unanticipated discoveries, the following conditions are required:

- If Tribes indicate that staff want to be onboard vessels as observers during bottom disturbing activities, lessees must make all reasonable efforts to accommodate these requests and coordinate activity schedules to allow Tribal presence. BOEM will encourage lessees to compensate Tribes for the utilization of such observers.
- Upon request by Tribes, cores collected shoreward of 130m water depth or from areas that may have been above sea level during the last glacial maximum shall be brought to shore and opened in the presence of a QMA and Tribal observer.

# IV. The Basis for the Determination of No Historic Properties Affected

This Finding is based on the review conducted by BOEM of existing and available information, consultation with interested and affected parties, and the conclusions drawn from this information. The proposed Undertaking includes the issuance of commercial leases within the Oregon WEAs and ROW/RUE grants in the region and considers the execution of associated site characterization activities.

Based on the above information, BOEM has determined that there are not any historic properties that could be affected by the Undertaking. The activities that will be taking place in the APE are in relatively deep water (>130m depth of water), where intact archaeological sites are not likely to exist. Current available information has not identified any sites beyond historic shipwrecks. To the extent such properties exist but have not yet been identified, then the required identification and avoidance measures that will be included in commercial leases will ensure that the proposed Undertaking will not affect historic properties. Therefore, no historic properties will be affected for the undertaking of issuing a commercial lease within the Oregon WEAs, consistent with 36 CFR § 800.4(d).

#### **REFERENCES**

Atwood, Kay, and Dennis J. Gray.

2024 Oregon History Project. Oregon Historical Society.

<a href="https://www.oregonhistoryproject.org/narratives/as-long-as-the-world-goes-on-the-land-and-people-of-southwest-oregon/new-names-on-the-land/claiming-the-land/">https://www.oregonhistoryproject.org/narratives/as-long-as-the-world-goes-on-the-land-and-people-of-southwest-oregon/new-names-on-the-land/claiming-the-land/</a>.

# Beckham, Stephen Dow.

1967 Asa Mead Simpson, Lumberman and Shipbuilder. *Oregon Historical Quarterly* 68(3):259–73.

#### Bureau of Ocean Energy Management (BOEM).

- Data Gathering and Engagement Summary Report, Oregon Offshore Wind Energy Planning. Prepared by Kearns and West.

  <a href="https://www.boem.gov/sites/default/files/documents//Data%20Gathering%20and%20Engagement%20Report%20OR%20OSW%20Energy%20Planning%20January%202022.pdf">https://www.boem.gov/sites/default/files/documents//Data%20Gathering%20and%20Engagement%20Report%20OR%20OSW%20Energy%20Planning%20January%202022.pdf</a>
- 2024a BOEM Oregon Intergovernmental Renewable Energy Task Force.

  <a href="https://www.boem.gov/renewable-energy/state-activities/boem-oregon-intergovernmental-renewable-energy-taskforce#:~:text=BOEM%20coordinates%20Outer%20Continental%20Shelf,Intergovernmental%20Renewable%20Energy%20Task%20Force.">https://www.boem.gov/renewable-energy/state-activities/boem-oregon-intergovernmental-renewable-energy-taskforce#:~:text=BOEM%20coordinates%20Outer%20Continental%20Shelf,Intergovernmental%20Renewable%20Energy%20Task%20Force.</a>
- 2024b Draft Environmental Assessment for Commercial Wind Lease Issuance on the Pacific Outer Continental Shelf, Oregon. BOEM
  <a href="https://www.boem.gov/renewable-energy/state-activities/commercial-wind-lease-issuance-pacific-outer-continental-shelf">https://www.boem.gov/renewable-energy/state-activities/commercial-wind-lease-issuance-pacific-outer-continental-shelf</a>
- 2024c Pacific Wind Lease Sale 2 for Commercial Leasing for Wind Power Development on the Oregon Outer Continental Shelf-Proposed Sale Notice. BOEM.

  <a href="https://www.federalregister.gov/documents/2024/05/01/2024-09391/pacific-wind-lease-sale-2-for-commercial-leasing-for-wind-power-development-on-the-oregon-outer">https://www.federalregister.gov/documents/2024/05/01/2024-09391/pacific-wind-lease-sale-2-for-commercial-leasing-for-wind-power-development-on-the-oregon-outer</a>

#### Clark, Jorie, Jerry X. Mitrovica, Jay Alder.

2014 Coastal paleogeography of the California-Oregon-Washington and Bering Sea continental shelves during the latest Pleistocene and Holocene: implications for the archaeological record. *Journal of Archaeological Science*, vol. 52, pp. 12-23. <a href="https://www.sciencedirect.com/science/article/pii/S0305440314002866?via%3Dihub">https://www.sciencedirect.com/science/article/pii/S0305440314002866?via%3Dihub</a>

# Darienzo, M.E. and C.D Peterson.

Episodic tectonic subsidence of late Holocene salt marshes, northern Oregon central Cascadia margin. Tectonics 9: 1–22.

#### Davis, L.G.

- 2006 Geoarchaeological insights from Indian Sands. A late Pleistocene site on the southern northwest coast. Geoarchaeology: An International Journal 21: 351–361.
- New support for a late Pleistocene–aged coastal occupation at the Indian Sands Site, Oregon. Current Research in the Pleistocene 25: 74–76.

- 2009a. Clarification of and comment on Erlandson et al. "Life on the edge: Early maritime cultures of the Pacific coast of North America." Quaternary Science Reviews 28(23–24): 2542–2545.
- 2009b. Indian Sands, Umpqua-Eden, Blacklock Point, Whale Cove, and other sites. In: F.P. McManamon, ed., Archaeology in America: An Encyclopedia. Volume 4: West Coast and Arctic/Subarctic. Greenwood Press, Westport, Connecticut. Pp. 195–199.

#### Davis, L.G., R.A. Hall, and S.C. Willis.

2006 Response to Moss et al. "An early Holocene/late Pleistocene archaeological site on the Oregon coast? Comments on Hall et al. (2005)." Radiocarbon 48(3): 1–4.

#### Davis, L.G., and S.C. Willis.

Technology, mobility, and adaptation among early foragers of the southern northwest coast: The view from Indian Sands, southern Oregon coast, USA. In: N. Bicho, J. Haws and L.G. Davis, eds. Trekking the shore: Changing coastlines and the antiquity of coastal settlement. New York: Springer Publishing Company. Pp. 137–160.

#### Davis, L.G., R.L. Hall, M. Fillmore, M.L. Punke, and N. Debenham.

2008 Some natural formation processes affecting early coastal headland sites on the southern Oregon coast. In: G.L. Tasa and B.L. O'Neill, eds. Dunes, headlands, estuaries, and rivers: Current archaeological research on the Oregon coast. Eugene: Association of Oregon Archaeologists Occasional Papers No. 8. Pp. 119–136.

# Dewey, Chris

2022 Shipwrecks in Oregon. Oregon Historical Society. https://www.oregonencyclopedia.org/articles/shipwrecks-in-oregon/.

#### Garcia, Jerry

2023 Latinos in Oregon. *Oregon Encyclopedia*. Oregon Historical Society. https://www.oregonencyclopedia.org/articles/hispanics\_in\_oregon/.

#### Glenn, J.L.

1978 Sediment sources and Holocene sedimentation history in Tillamook Bay, Oregon: Data and preliminary interpretations. USGS Water Resources Division Open File Report 76-680. Denver, CO: U.S. Geological Survey.

#### Goldfinger, C.

1994 Active deformation of the Cascade forearc: Implications for great earthquake potential in Oregon and Washington. Unpublished Ph.D. dissertation, Oregon State University, Corvallis, Oregon.

Goldfinger, C., L.D. Kulm, R.S. Yeats, C. Mitchell, R. Weldon II, C. Peterson, M. Darienzo, W. Grant, and G.R. Priest.

- 1992 Neotectonic map of the Oregon continental margin and adjacent abyssal plain. State of Oregon, Department of Geology and Mineral Industries Open-File Report 0-92-4.
- Goldfinger, C., L.D. Kulm, R.S. Yeats, L.C. McNeill, and C. Hummon.
- Oblique strike-slip faulting of the central Cascadia submarine forearc. Journal of Geophysical Research 102: 8217–8243, DOI: 10.1029/96JB02655.
- Hall, R., L.G. Davis, S.C. Willis, and M. Fillmore.
- 2005 Radiocarbon, soil, and artifact chronologies for an early southern Oregon coastal site. Radiocarbon 47(3): 1–11.

#### Hartmeyer, Phil

- 2023 Search for SS Larry Doheny: 2023 Shakedown + EXPRESS West Coast Exploration (EX2301): NOAA Ocean Exploration.

  <a href="https://oceanexplorer.noaa.gov/okeanos/explorations/express/ex2301/features/ss-larry-doheny/ss-larry-doheny.html">https://oceanexplorer.noaa.gov/okeanos/explorations/express/ex2301/features/ss-larry-doheny.html</a>.
- Howay, Frederic William, John Boit, Robert Haswell, and John Box Hoskins
  1969 *Voyages of the Columbia to the Northwest Coast, 1787-1790 and 1790-1793*.
  Bibliotheca Australiana. Extra series. Da Capo Press, New York.
- ICF International, Davis Geoarchaeological Research, and Southeastern Archaeological Research.
- 2013 Inventory and Analysis of Coastal and Submerged Archaeological Site Occurrence on the Pacific Outer Continental Shelf. U.S. Department of the Interior, Bureau of Ocean Energy Management, Pacific OCS Region, Camarillo, CA. OCS Study BOEM 2013-0115. https://www.boem.gov/sites/default/files/environmental-stewardship/Environmental-Studies/Pacific-Region/Studies/pc-11-01.pdf

#### Inman, D.L.

Application of coastal dynamics to the reconstruction of paleocoastlines in the vicinity of La Jolla, California. In: P.M. Masters, ed. Quaternary coastlines and marine archaeology; towards the prehistory of land bridges and continental shelves. London: Academic Press. Pp. 1–49.

#### Jenevein, S.A.

- 2010 Searching for early archaeological sites along the central Oregon coast: A case study from Neptune State Park (35LA3), Lane County, Oregon. Unpublished, Master's thesis, Department of Anthropology, Oregon State University.
- Jenkins, D.L., L.G. Davis, T.W. Stafford, Jr., P.F. Campos, B. Hockett, G.T. Jones, L.S. Cummings, C. Yost, T.J. Connolly, R.M. Yohe II, S.C. Gibbons, M. Raghavan, M. Rasmussen, J.L.A. Paijmans, M. Hofreiter, B.M. Kemp, J.L. Barta, C. Monroe, M.T.P. Gilbert, and E. Willerslev.
- 2012. Clovis age western stemmed projectile points and human coprolites at the Paisley Caves. Science 337: 223–28.

#### Jetté, Melinda Marie

2006 "Beaver Are Numerous, but the Natives . . . Will Not Hunt Them": Native-Fur Trader Relations in the Willamette Valley, 1812-1814. *The Pacific Northwest Quarterly* 98(1). University of Washington:3–17.

## Kelsey, H.M.

Late Quaternary deformation of marine terraces on the Cascadia subduction zone near Cape Blanco, Oregon. Tectonics 9: 983–1014, DOI: 10.1029/TC009i005p00983.

#### Kelsey, H.M., R.L. Ticknor, J.G. Bockheim, and C.E. Mitchell.

1996 Quaternary upper plate deformation in coastal Oregon. Geological Society of America Bulletin 108: 843–860, DOI: 10.1130/0016-7606(1996)108<0843: QUPDIC>2.3.CO;2.

Kelsey, H.M., R.C. Witter, and E. Hemphill-Haley.

2002 Plate boundary earthquakes and tsunamis of the past 5,500 yr, Sixes River Estuary, Southern Oregon. Geological Society of America Bulletin 114(3): 298–314, DOI: 10.1130/0016-7606(2002)114<0298: PBEATO>2.0.CO;2.

#### Kraft, J.C., D.F. Bellknap, and I. Kayan.

1983 Potentials of discovery of human occupation sites on the continental shelves and nearshore coastal zone. In: P.M. Masters, ed. Quaternary coastlines and marine archaeology: Towards the prehistory of land bridges and continental shelves. London: Academic Press. Pp. 87–120.

#### Lang, William L.

James Cook (1728-1779). *Oregon Encyclopedia*. Oregon Historical Society. https://www.oregonencyclopedia.org/articles/cook james/.

# Lyman, R.L. and R.E. Ross.

1988a Harpoon stone tips and sea mammal hunting on the Oregon and Northern California coast. Journal of California and Great Basin Anthropology 10: 7387.

#### Maritime Archaeological Society (MAS)

2020 Shipwrecks of the Pacific Northwest: Tragedies and Legacies of a Perilous Coast. Editor Jennifer Kozik. Rowman & Littlefield, Guilford, CT.

#### McNeil, L.C., Goldfinger, C., Yeats, R.S., and Kulm, L.D.

The effects of upper-plate deformation on records of prehistoric Cascadia subduction zone earthquakes. In I. Stewart & C. Vita-Finzi (Eds.), *Coastal tectonics* (Geological Society of London Special Publication 146, pp. 321–342). London: Geological Society of London.

# McNeill, L.C., C. Goldfinger, L.D. Kulm, and R.S. Yeats.

2000 Tectonics of the Neogene Cascadia forearc basin: Investigations of a deformed late Miocene unconformity: Geological Society of America Bulletin 112: 1209–1224, DOI: 10.1130/0016-7606(2000)112<1209: TOTNCF>2.3.CO;2.

- Mitchell, C.E., P. Vincent, R.J. Weldon, II, and M.A. Richards.
- Present day vertical deformation of the Cascadia margin, Pacific northwest, U.S.A. Journal of Geophysical Research 99: 12,257–12,277, DOI: 10.1029/94JB00279.
- Muhs, D.R., H.M. Kelsey, G.H. Miller, G.L. Kennedy, J.F. Whelan, and G.W. McInelly.

  1990 Age estimates and uplift rates for Late Pleistocene marine terraces—Southern Oregon portion of the Cascadia Forearc. Journal of Geophysical Research 95: 6685–6698, DOI: 10.1029/JB095iB05p06685.

Peltier, W.R. and R.G. Fairbanks.

2006 Global glacial ice volume and Last Glacial Maximum duration from an extended Barbados sea level record. Quaternary Science Reviews 25: 3322–3337.

Peterson, C.D., K.F. Scheidegger, and H.J. Schrader.

Holocene depositional evolution of a small active-margin estuary of the northwestern United States. Marine Geology 59: 51–83.

Punke, M.L. and L.G. Davis.

2006 Problems and prospects in the preservation of late Pleistocene cultural sites in southern Oregon coastal river valleys: Implications for evaluating coastal migration routes. Geoarchaeology: An International Journal 21(4): 333–350, DOI: 10.1002/gea.20107.

M Raghavan, et al.

2015 Genomic evidence for the Pleistocene and recent population history of Native Americans. *Science* 349, aab3884.

#### Ross, R.E.

1976 Archaeological survey of state park lands along the Oregon coast. Report of the Department of Anthropology, Oregon State University, Corvallis. Submitted to the Oregon State Parks and Recreation. Salem, Oregon.

Snethkamp, P., G. Wessen, A.L. York, J.H. Cleland, S.D. Hoyt, and R.L. Gearhart II. 1990 California, Oregon, and Washington archaeological resource study. Volume III:

Prehistory. Prepared under MMS Contract 14-35-0001-30439 by Espey, Huston and Associates, Inc., Austin, Texas.

# Tucker, Kathy

2002 Coos Bay Shipbuilding Company. Oregon Historical Society. <a href="https://www.oregonhistoryproject.org/articles/historical-records/coos-bay-shipbuilding-company/">https://www.oregonhistoryproject.org/articles/historical-records/coos-bay-shipbuilding-company/</a>.

Witter, R.C., H.M. Kelsey, and E. Hemphill-Haley.

Great Cascadia earthquakes and tsunamis of the past 6,700 years, Coquille River estuary, southern coastal Oregon. Geological Society of America Bulletin 115: 1289–1306, DOI: 10.1130/B25189.1.

# **APPENDICES**

Appendix A: Oregon Area Identification Memorandum

Appendix B: Invited Consulting Parties and Example Invitation Letter

Appendix C: Oregon SHPO Concurrence Letter

Appendix D: Shipwrecks Within Area of Potential Effect

Appendix E: Draft EA

Appendix F: Oregon Inadvertent Discovery Plan Form

# Appendix A: Oregon Area ID Memo Pursuant to 30 CFR § 484.211(b)



# United States Department of the Interior

BUREAU OF OCEAN ENERGY MANAGEMENT
Pacific OCS Region
760 Paseo Camarillo, Suite 102
Camarillo, CA 93010-6064

#### Memorandum

To: Director

From: Douglas P. Boren

Regional Director, Pacific Regional Office

Subject: Oregon Area Identification Pursuant to 30 C.F.R. § 585.211(b)0.5

# I. <u>Purpose</u>

The purpose of this memorandum is to document the analysis and rationale used to develop recommendations for two Final Wind Energy Areas (WEAs) offshore the State of Oregon. The Bureau of Ocean Energy Management (BOEM) Pacific Region is requesting concurrence from the BOEM Director on the recommended Final WEAs.

# II. <u>Development of the Recommended Final WEAs</u>

On August 15, 2023, BOEM published a Request for Comment (RFC) for Draft Wind Energy Areas – Commercial Leasing for Wind Power Development on the Oregon Outer Continental Shelf (OCS) on Regulations.gov<sup>1</sup> for a 60-day public comment period, later extended for 15 days for a total of a 75-day comment period. The RFC provided an analysis and the rationale for the Oregon Draft WEAs. To inform development of the Draft WEAs, BOEM partnered with the National Oceanic and Atmospheric Administration's (NOAA) National Centers for Ocean Coastal Science (NCCOS) to develop an ecosystem-wide spatial suitability model. BOEM published a draft report of the background, methods, results, and next steps for the spatial suitability model on the BOEM website concurrently with the RFC.<sup>2</sup> During the Draft WEA comment period, BOEM held a BOEM Oregon Intergovernmental Renewable Energy Task Force meeting, a fisheries-specific webinar, and three in-person public meetings to provide information on the Draft WEAs and gather feedback from Tribes, Federal, state, and local governments, non-governmental organizations, fishery and maritime industries, offshore wind developers, and the public. The comment period closed on October 31, 2023, and BOEM received approximately 1,150 comments on the Draft WEAs. BOEM evaluated the comments to inform the Final WEA recommendations. A summary of the major comments received on the Draft WEAs is located in Appendix A.

The final report for the ecosystem-wide spatial suitability model developed to inform selection of Wind Energy Areas is included as Appendix B, "A Wind Energy Area Siting Analysis for the Oregon Call Areas." The recommended WEAs avoid areas that the Department of Defense (DOD) has identified as not compatible with offshore wind energy due to national security

<sup>&</sup>lt;sup>1</sup> https://www.regulations.gov/document/BOEM-2023-0033-0001

<sup>&</sup>lt;sup>2</sup> www.boem.gov/sites/default/files/documents/renewable-energy/state-activities/Oregon WEA Draft Report NCCOS.pdf

concerns, and that the U.S. Coast Guard (USCG) has identified as potential routing measures for navigational safety. BOEM took into account comments and concerns about impacts to the commercial fishing industry and avoided 98% of the areas that the National Marine Fisheries Service (NMFS) and the Oregon Department of Fish and Wildlife (ODFW) recommended for exclusion due to conflicts with commercial fishing. Additional factors, including the levelized cost of energy, scientific surveys, marine mammals, habitat, and other environmental concerns, were also considered in the suitability analysis.

# A. Major Differences Between Draft and Final WEAs

BOEM recommends changes to the size of the Draft WEAs to address issues that resulted from public engagement and analysis on the Draft WEAs, including accommodation of scientific surveys. Scientific surveys are conducted along the West Coast by universities, governmental, and non-governmental agencies (Figure 1). NOAA conducts many scientific surveys and studies offshore Oregon within survey corridors that intersect portions of the Draft WEAs. These surveys inform its fisheries and protected species management decisions and monitor living marine resources, their habitats, and the California Current Ecosystem. Included among the outcomes of these surveys are forecasts enabling timely decisions about harvest and Pacific salmon recovery. NMFS, the Pacific Fishery Management Council (PFMC), several Tribes, including the Makah Tribe, and ODFW are concerned that offshore wind development could impact these surveys, which in turn could affect stock assessments and other data, including climate and ocean change.

In response to the Call and Draft WEAs, NMFS provided data layers to support the suitability modeling process and provided information in its written comments, which further explained the importance of scientific surveys, and requested 4 nm east-west sampling corridors centered at 10 nm intervals. Implementation of the 4 nm wide corridors would make offshore wind development untenable in both WEAs because it results in discontinuous areas too small to support commercial scale projects and reduces the total area available by 40%. However, NMFS also explicitly identified a southern portion of the Brookings Draft WEA as an area warranting consideration for removal from the WEA because it includes both an east-west long-term survey corridor and discreet sampling stations (Figure 1). NMFS uses the information from these surveys to monitor ocean health and the status of the California Current, inform management of protected species, and provide information on Tribal, recreational, and commercial fisheries, including salmon stocks. See Section 8 below for additional details on scientific surveys.

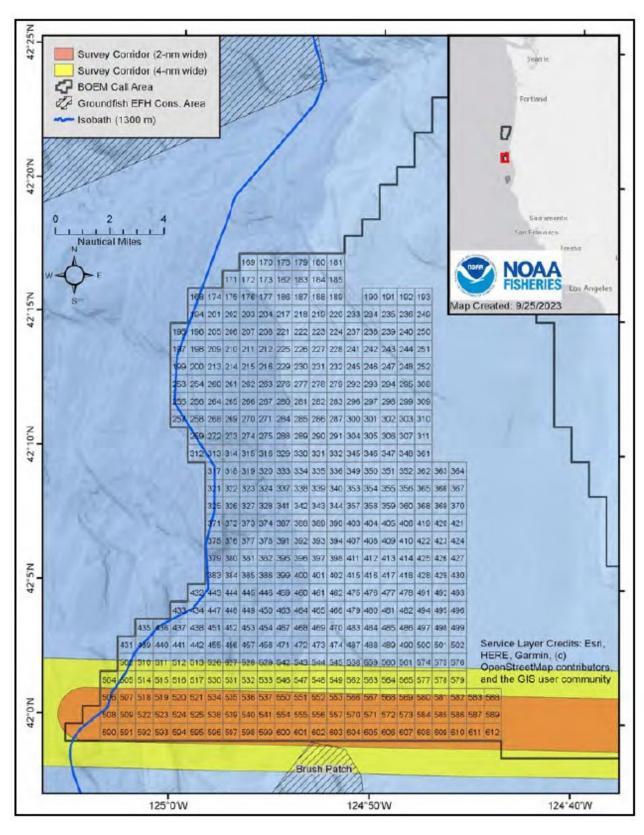


Figure 1: Areas requested by NOAA for removal from the Brooking Draft WEA due to scientific surveys.

Source: NOAA comment letter (BOEM-2023-0033-0508)

Additionally, comments from NMFS, PFMC, and ODFW indicated that there is the potential for important seafloor habitats to be dispersed throughout the WEAs, including in the southern portion of the Brookings Draft WEA. NMFS identified one specific cluster of coral habitat near the southern boundary of the Brookings Draft WEA as the Brush Patch. Although the extent of this habitat feature, including that portion identified as an Essential Fish Habitat Conservation Area, is predominantly outside of the WEA, removing the most southern aliquots of the Brookings Draft WEA to maintain a scientific survey corridor would provide some separation between a potential lease area and this seafloor habitat.

For the Final WEAs, two options are presented. With Option 1, Draft WEA-A Coos Bay and Draft WEA-B Brookings are not modified and thus are identified as the Final WEAs. (Figure 2a). With Option 2, the Draft WEA-A Coos Bay is retained while the southern boundary of the Brookings WEA is modified with removal of the bottom three rows of aliquots of the Draft WEA (Figure 2b). BOEM recommends Option 2. This option allows NMFS to continue to conduct the fixed, long-term sampling stations and surveys, and would be protective of sensitive seafloor habitat.

Table 1 provides the acreage and key statistics for the Coos Bay WEA and the Brookings WEA under Option 1 and 2.

Table 1: Oregon Wind Energy Areas Option Statistics

Wind Energy Area (WEA)	Acres	Installation Capacity (MW) <sup>3</sup>	Homes Powered <sup>4</sup>	Power Production (MWh/year): 40% Capacity Factor <sup>5</sup>	Power Production (MWh/year): 60% Capacity Factor <sup>6</sup>	Max Depth (meters)	Min Depth (meters)
Coos Bay WEA	61,204	743	260,050	2,603,472	3,905,208	1,414	635
Brookings WEA Option 1	158,364	1,922	672,700	6,734,688	10,102,032	1,531	567
Brookings WEA Option 2	133,808	1,625	568,750	5,694,000	8,541,000	1,531	567

<sup>&</sup>lt;sup>3</sup> Megawatts (MW) based upon 3 MW/sq km

<sup>&</sup>lt;sup>4</sup> Based upon 350 homes per MW

<sup>&</sup>lt;sup>5</sup> Megawatt hours per year (MWh/yr) Formula = Capacity (MW) \* 8760 (hrs/yr) \* 0.4 (capacity factor)

<sup>&</sup>lt;sup>6</sup> Megawatt hours per year (MWh/yr) Formula = Capacity (MW) \* 8760 (hrs/yr) \* 0.6 (capacity factor)

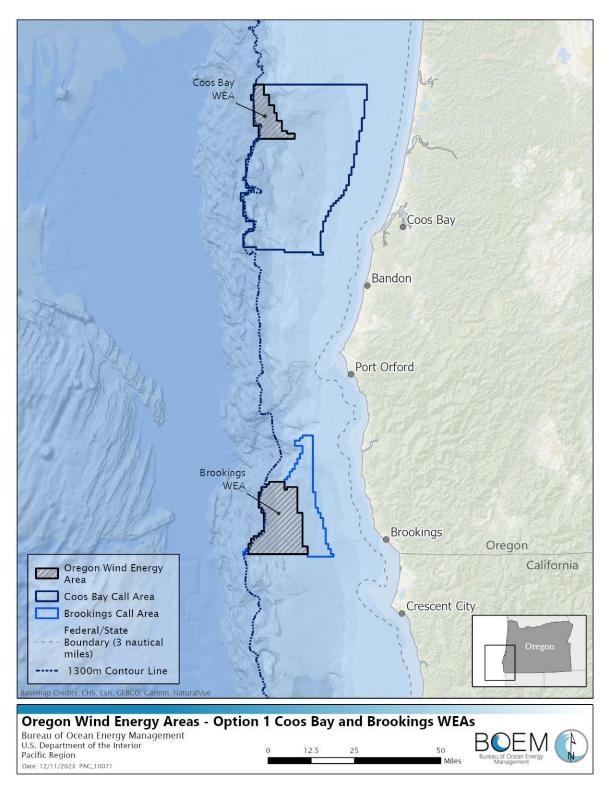


Figure 2a: Option 1 – Coos Bay and Brookings Final Wind Energy Areas Offshore Oregon Source: BOEM

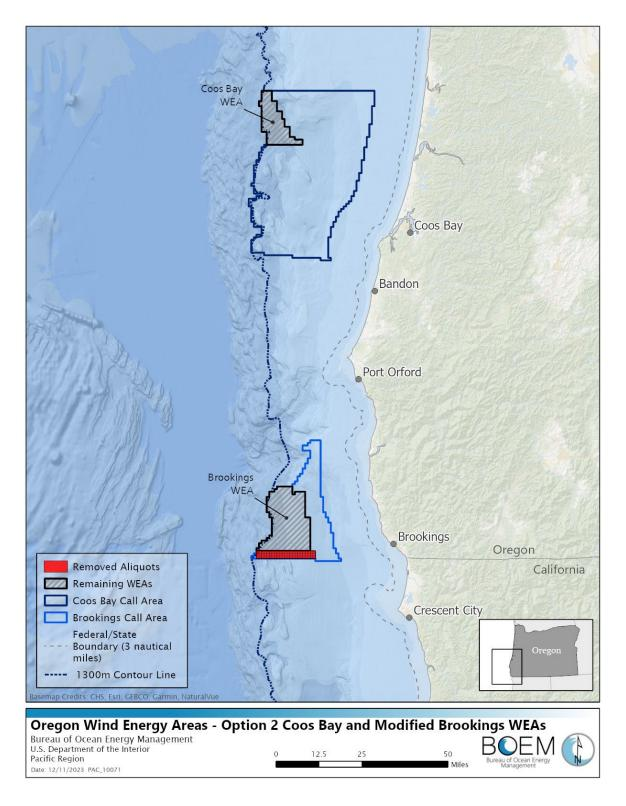


Figure 2b: Option 2 – Coos Bay and Modified Brookings Final Wind Energy Areas with Bottom Three Rows of Aliquots Removed

Source: BOEM

#### **III.** Description of the BOEM Process

# A. Planning and Analysis

At the request of former Oregon Governor Kulongoski, BOEM established an Intergovernmental Renewable Energy Task Force (Task Force) with Oregon in 2011 to facilitate coordination of offshore wind planning efforts in Oregon among relevant Federal agencies and affected federally recognized Tribal, state, and local governments. Beginning in 2019, the Task Force meetings focused on the identification of potential areas for leasing offshore Oregon. These meetings were held on September 27, 2019; June 4, 2020; October 21, 2021; February 25, 2022; and September 18, 2023.

In partnership with the Oregon Department of Land, Conservation and Development (DLCD), BOEM and the State of Oregon developed an outreach and engagement plan for the OCS within the 1,300-meter water depth along the entire coast to support offshore wind planning and analysis in Oregon in 2019. BOEM and DLCD shared a Draft Outreach and Engagement Plan (Plan) with the Task Force for review and input. Following adoption of the final Plan<sup>7</sup> with input from the Task Force, BOEM and DLCD engaged in a collaborative, data-based offshore wind energy planning outreach process to foster coordinated and informed decisions about Oregon's shared ocean resources and the many users who depend on them.

This outreach, from June 2020 through December 2021, consisted of 75 meetings, webinars, and briefings with coastal communities, fishing communities, federally recognized Tribes, state and Federal agencies, academia and scientists, environmental non-governmental organizations (NGOs), and the offshore renewable energy industry. A summary of the key findings from this outreach is contained in the *Data Gathering and Engagement Summary Report – Oregon Offshore Wind Energy Planning*, published in January 2022. BOEM reviewed data and incorporated feedback from this outreach, as well as discussions with the State of Oregon, Federal partners, and Tribal Nations to delineate three proposed Call Areas offshore Oregon. Based on feedback from Task Force members and the public at the February 16, 2022, Task Force meeting, one of the three proposed Call Areas was removed from future planning after BOEM considered input on potential commercial fishing conflicts and sensitive habitats within the Call Area. The results of BOEM's outreach and discussions were used by BOEM to inform the Call for Information and Nominations published on April 29, 2022.

#### **B.** Call for Information and Nominations

BOEM's renewable energy competitive lease issuance process starts with the publication of a Call for Information and Nominations (Call) in the Federal Register, which requests comments from the public about areas of the OCS that BOEM believes should receive special consideration and analysis for the potential development of renewable energy (30 C.F.R. § 585.211(a)). BOEM identified the Call Areas after discussion with numerous parties and consideration of relevant

<sup>7</sup> https://www.boem.gov/sites/default/files/documents/regions/pacific-ocs-region/BOEM-OR-OSW-Engagement-Plan.pdf#:~:text=The%20Data%20Gathering%20and%20Engagement,wind%20energy%20leasing%20decisions%20offshore

<sup>&</sup>lt;sup>8</sup>https://www.boem.gov/sites/default/files/documents//Data%20Gathering%20and%20Engagement%20Report%20OR%20OSW%20Energy%20Planning%20January%202022.pdf

information sources, including the State of Oregon, Tribal governments, the Task Force, coastal communities, and the fishing community. The two Call Areas are shown in Figure 3 below.

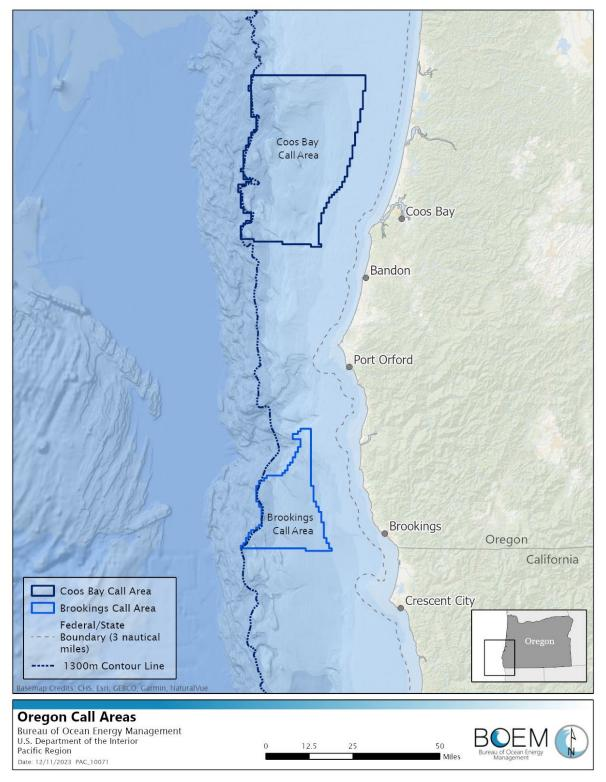


Figure 3: Oregon Call Areas

Source: BOEM

On April 27, 2022, BOEM provided notice that the public comment period would begin on April 29 and invited government-to-government consultation with all federally recognized Tribes in Oregon, as well as Tribes along the northern California coast and Tribes along the Washington coast. On April 29, 2022, BOEM published the Call for Commercial Leasing for Wind Energy Development on the OCS Offshore Oregon (Call) in the Federal Register for a 60-day public comment period. BOEM received 278 unique comments and 4 nominations in response. Comments received on the Call are available for viewing online at regulations.gov. 9

During the public comment period for the Call, several commenters provided feedback requesting BOEM to increase transparency in the Area Identification process and consider leveraging an existing ocean planning model previously used in the NOAA's Aquaculture Opportunity Area Atlases and by BOEM in the development of WEAs in the Gulf of Mexico and Central Atlantic. BOEM consulted separately with the Coquille Indian Tribe and the Confederated Tribes of Coos, Lower Umpqua and Siuslaw Indians (CTCLUSI) in May 2022 during the Call comment period. Among the issues discussed, both Tribes expressed concerns over the renewable energy leasing process described in 30 C.F.R. part 585, as well as potential impacts to commercial fisheries, submerged precontact sites offshore, and viewsheds from locations along the coast of spiritual, ceremonial, and cultural importance.

In response to public comments for the Call, BOEM modified its Renewable Energy Authorization Process in Oregon to include the identification of Draft WEAs with analysis from an ocean planning model as described in a Notice to Stakeholders issued September 16, 2022. <sup>10</sup> This new step in the Area Identification process, shown in orange in Figure 4 below, increases transparency in BOEM's process and provides for additional public input.



Figure 4: Introduction of Draft Wind Energy Areas into the BOEM Renewable Energy Authorization Process, highlighted in orange.

In addition, BOEM, with support from NOAA's National Centers for Coastal Ocean Science (NCCOS), conducted spatial analyses using the NCCOS Spatial Suitability Modeling tool recommended in the public comments described above.

#### C. Area Identification

Area ID is the second major step in the competitive wind leasing process and results in BOEM designating WEA(s) on which it will conduct an environmental review under NEPA for potential lease issuance. See 30 C.F.R. § 585.211(b). The identification of WEAs for environmental analysis does not constitute a final leasing decision, and BOEM reserves the right under its

<sup>9</sup> https://www.regulations.gov/document/BOEM-2022-0009-0001

 $<sup>\</sup>frac{10}{\text{https://www.boem.gov/newsroom/notes-stakeholders/boem-enhances-its-processes-identify-future-offshore-wind-energy-areas}$ 

regulations to issue leases in smaller areas, fewer areas, different areas, some combination of these, or to issue no leases. BOEM analyzes potential impacts of a specific proposed renewable energy facility in the identified areas during review of a proposed Construction and Operations Plan (COP), when project-specific information is available.

# 1. Draft Wind Energy Areas

For Area ID, BOEM partnered with NOAA's NCCOS to develop an Oregon suitability model by analyzing existing geospatial data sets and identifying those most useful in informing and delineating WEAs. BOEM reviewed and evaluated a total of 435 region-wide data sets and ultimately identified 30 geospatial data layers developed by various government agencies, NGOs, and academic institutions (see Appendix B – Subset Appendix I). These curated 30 data sets best represented ocean uses and ecosystem-wide analysis for offshore wind development specifically within the Oregon Call Areas. Data were organized into categories (submodels) representing the major ocean sectors, including national security, natural resources, wind, fishing, and industry and operations. All data layers were assigned scores of relative compatibility, allowing the calculation of an overall suitability score for each 10-acre grid cell of the study area. The NCCOS model included information provided by NMFS and ODFW for nine fisheries in Oregon: at-sea hake mid-water trawl, groundfish bottom trawl, shoreside hake midwater trawl, groundfish fixed gear-pot, pink shrimp trawl, groundfish fixed gear-longline, Dungeness crab, albacore commercial, and albacore charter. Ultimately, the NCCOS model used cluster analysis to identify groups of cells with the highest relative suitability to identify two Wind Energy Areas (WEAs) for potential offshore wind development within the Call Areas.

In support of BOEM's commitment to share information on Oregon planning early with Tribal Nations, BOEM hosted a virtual inter-Tribal meeting on April 25, 2023. At this meeting, BOEM shared the results of the draft Oregon suitability model, Draft WEAs, and results of a viewshed analysis for the Draft WEAs. BOEM invited sixteen Tribes to attend this meeting, including all federally recognized Tribes in Oregon, as well as two Tribes along the northern California coast and five Tribes along the Washington coast. BOEM also invited government-to-government consultation on the Draft WEAs at that time.

On June 9, 2023, two Oregon U.S. Senators, two Congressional Representatives, and Oregon Governor Tina Kotek requested the BOEM Director pause the offshore wind planning process in Oregon to further consult with Tribal Nations and stakeholders, such as coastal communities, to better identify and address local concerns. On August 08, 2023, two Senators and two Congressional Representatives also requested the BOEM Director hold a 60-day comment period for the draft Oregon WEAs. BOEM honored these requests by hosting 4 additional public meetings, 3 in-person public meetings in the coastal communities of Brookings, Gold Beach, Coos Bay, and an online fishing webinar, and extended the comment period an additional 15 days for a 75-day total comment period for the Draft WEAs.

During the Area ID process, BOEM considered the following non-exhaustive list of information sources:

- Draft NCCOS Report: A Wind Energy Siting Analysis for the Oregon Call Areas 11
- Comments received in response to the 2022 Call for Information and Nominations
- Comments received in response to the 2023 Request for Comment on the Draft WEAs
- BOEM Oregon Intergovernmental Renewable Energy Task Force meetings, including public comment at end of the meetings
- Oregon Offshore Wind Energy Planning Outreach Summary Report
- Input from Federal and state agencies
- Comments received at consultation meetings and written comments from federally recognized Tribes
- State renewable energy goals
- Domestic and global offshore wind market and technological trends
- OROWindMap data and information

On August 15, 2023, BOEM published a Notice of Draft Wind Energy Areas available for review and comment on <a href="www.regulations.gov">www.regulations.gov</a><sup>12</sup> (Figure 5). BOEM also notified over eighty federally recognized Tribes of the Draft WEAs and invited government-to-government consultation. Draft methods and results of the spatial suitability analyses summarized in a *Draft Report: A Wind Energy Siting Analysis for the Oregon Call Areas* were also published online in August 2023. 

13

<sup>&</sup>lt;sup>11</sup> boem.gov/sites/default/files/documents/renewable-energy/state-activities/Oregon WEA Draft Report NCCOS.pdf

<sup>12</sup> https://www.regulations.gov/document/BOEM-2023-0033-0001

<sup>&</sup>lt;sup>13</sup> A Wind Energy Area Siting Analysis for the Oregon Call Areas NCCOS Report August 2023 (boem.gov)

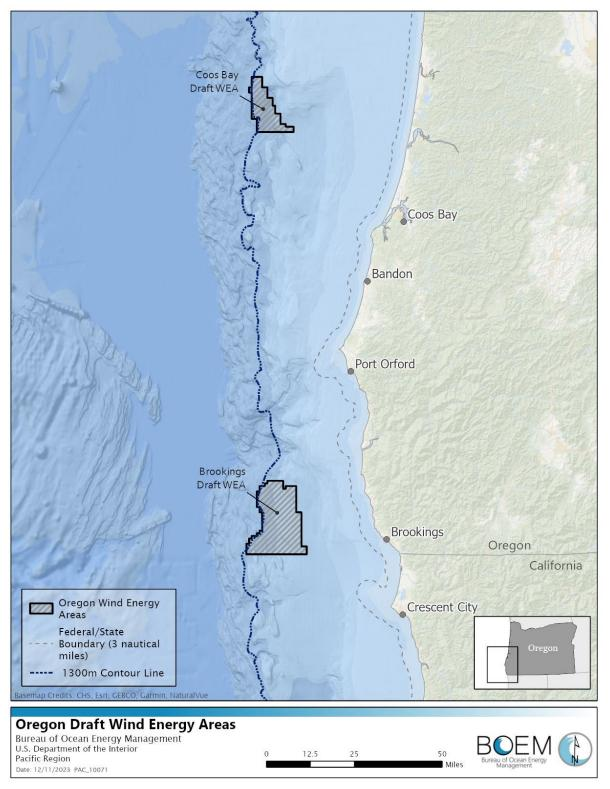


Figure 5: Oregon Draft Wind Energy Areas

Source: BOEM

BOEM received approximately 1,150 comments in response, including submissions from Tribal governments; private citizens; Federal, state, and local government agencies; environmental and other advocacy groups; industry groups; and wind developers. A *Summary of Comments* received in response to the RFC is in Appendix A.

## D. BOEM's Environmental Review and Potential Next Steps

Prior to any lease sale, BOEM will perform an environmental review and appropriate consultations of pre-construction activities expected to take place on the WEAs, typically in the form of an Environmental Assessment (EA). This review will consider the potential impacts from site characterization and site assessment activities. BOEM will publicly announce the start of this environmental review and solicit public input.

During public engagement at the Call and Draft WEA stage of this Oregon process, many commenters, including several Tribes, stated that BOEM should consider the cumulative impacts for not only the pre-construction activities that would be authorized with lease execution but the subsequent construction, operations, and decommissioning activities that would be described and analyzed as part of the COP review. Several Tribes specifically expressed the importance of cumulative analysis on potential impacts to highly migratory species of importance, impacts to commercial and treaty fisheries, impacts to submerged landforms that may contain significant cultural and archaeological sites, economic and ecosystem impacts, and visual impacts to sites and areas of importance. PFMC recommended BOEM complete a coastwide, long-term evaluation of the potential impacts from offshore wind development on the coastal and marine environment that includes a comparison of alternatives earlier in BOEM's process. PFMC recognized in its comment that BOEM's process includes additional NEPA analysis prior to any construction and operations but stated it should occur before Area Identification determinations are made, include a comparison of alternatives, and address cumulative impacts from existing BOEM wind leases in northern California.

BOEM's regulations follow the Council on Environmental Quality's NEPA regulations to analyze impacts related to the Federal actions. NEPA review occurs twice in the leasing process; potential impacts from leasing are analyzed prior to BOEM's decision to hold a lease sale and potential impacts from the construction, operation, and decommissioning of an offshore wind project are analyzed prior to a decision on a COP. This process ensures details specific to potential impacts are available for analysis and evaluates impacts resulting from a proposed project to existing and reasonably foreseeable future uses of the coastal and ocean environment. Both reviews include a cumulative effects evaluation of the natural and human environment including consideration, when appropriate, on issues such as fishing; oil and gas exploration and development; military activities; marine mineral extraction; and commercial, recreational, and military vessel traffic.

If BOEM decides to move forward with the leasing process, BOEM would publish the proposed area(s) for lease, associated lease terms and conditions, and a proposed format of the competitive auction in a Proposed Sale Notice (PSN) issued pursuant to 30 C.F.R. § 585.216. A formal public comment period follows issuance of the PSN. BOEM will review any comments received to help develop the final lease sale terms and conditions published in the Final Sale Notice (FSN). BOEM may use information from its environmental analysis, as well as information

gathered in response to the PSN, to, in the FSN, further refine lease areas and develop lease terms and conditions.

If a lease is issued and a lessee submits a COP on that lease, BOEM would invite consultation with the appropriate Tribal, Federal, state, and local governments, solicit input from the public and Task Force members and conduct a project-specific environmental analysis under NEPA. Additional opportunities for public involvement will be available during this project-specific COP analysis. BOEM uses this information to evaluate the potential environmental impacts and related socioeconomic considerations associated with the proposed project, which would inform its decision to approve, approve with modification, or disapprove a lessee's COP pursuant to 30 C.F.R. § 585.628.

#### IV. **Background on the Call Area**

# A. Oregon's Renewable Energy Goals

The State of Oregon is home to an estimated 4.2 million people. In recent years, Oregon and surrounding states have adopted aggressive decarbonization and clean electricity policies. The State of Oregon established a Renewables Portfolio Standard (RPS) in 2007, and updated it in 2016 with Senate Bill 1547, increasing Oregon's RPS requirement for large investor-owned utilities to sell electricity consisting of 50% renewables by 2040. Oregon Executive Order 20-04 (2020) established the Climate Protection Program (CPP) run by the Oregon Department of Environmental Quality. The CPP is a regulatory program designed to reduce GHG emissions through an emissions cap on fossil fuels used in the state, with an interim target of 50% reduction by 2035 and a 90% reduction by 2050. Oregon House Bill (HB) 2021 created a 100 percent clean electricity standard, requiring Oregon's retail electricity providers to eliminate GHG emissions associated with electricity serving Oregon consumers by 2040, with an 80% reduction from baseline levels by 2030 and a 90% reduction by 2035.

Other Western States, including California and Washington, have similar mid-century RPS goals. Offshore wind modeling by the National Renewable Energy Laboratory (NREL) shows the potential to develop dozens of gigawatts of offshore wind on the West Coast of the United States, which could play a critical role in helping Oregon and the region achieve its mid-century clean energy and decarbonization goals. Under HB 3375, Oregon required the Oregon Department of Energy (ODOE) to study the benefits and challenges of 3 GW of offshore wind. Results of this study, <sup>14</sup> published in September 2022, conclude the State's greenhouse gas (GHG) reduction goals and clean electricity policies are the most significant drivers for when offshore wind energy could serve Oregon customers. The report further states that while solar resources are cost effective, there are practical challenges to delivering energy in overnight hours and during winter months. As a result, a diverse portfolio of clean energy resources that complement solar, such as offshore wind, could be cost effective to achieve state and regional clean energy and climate policy objectives. 15

<sup>&</sup>lt;sup>14</sup> https://www.oregon.gov/energy/Data-and-Reports/Documents/2022-Floating-Offshore-Wind-Report.pdf

<sup>&</sup>lt;sup>15</sup> Pg. 8, https://www.oregon.gov/energy/Data-and-Reports/Documents/2022-Floating-Offshore-Wind-Report.pdf

#### B. Technical Criteria: A Buildable Environment

Oregon meets key technical criteria used to determine the feasibility of floating offshore wind development. These include sustainable wind speeds, suitable water depths, and access to existing transmission interconnections. Specifically, annual wind speeds of 7 to 10.5 meters per second are found in the Oregon WEAs, as depicted in Figure 6. Winds off Oregon's coast are some of the strongest and most consistent in the world. NREL estimates that Oregon has the technical potential for 62 GW of offshore wind electricity generation capacity. <sup>16</sup> The abundance of this high-quality wind resource provides an opportunity for gigawatt-scales of floating offshore wind to contribute toward meeting the decarbonization and clean energy goals of Oregon and other Western States. <sup>17</sup> The water depths of the WEAs, which range between 567–1,531 meters, is a reasonable limit for near-term development of floating offshore wind energy facilities based on West Coast offshore wind cost modeling studies conducted by NREL. <sup>18</sup> These water depths make pile-driven foundations (e.g., monopile or jacket) into the OCS offshore Oregon infeasible based on current technology.

The WEAs are roughly located on the relatively flatter areas of the OCS and upper slope offshore Oregon, beyond which the slope and water depths increase quickly. As water depths increase, project costs and complexity increase due to increasingly longer mooring lines, potentially longer array cables, and more difficult logistics in anchor installation. While future planning could include deeper waters, BOEM finds the most feasible floating offshore wind projects would be located in waters shallower than 1,300 meters to remain competitive with other renewable energy resources.

In 2020, BOEM and the Department of Energy's Pacific Northwest National Laboratory completed a study called "Exploring the Grid Value Potential of Offshore Wind Energy in Oregon" where model conclusions did not find significant transmission limitations on the larger Oregon transmission system, especially for a 2 GW scenario of offshore wind generation. The study found energy load percentages that existing transmission lines and systems around several southern Oregon areas can accommodate without the need for additional infrastructure for 2 GW of offshore wind generation as follows: Port Orford (98%), Reedsport (92.8%), and Newport (99.8%). However, transmission system capacity efficiency lessens under a 3 GW offshore wind scenario, without significant development to the transmission system, for Port Orford (79.5%), Reedsport (71.9%), and Newport (89.7%). 19

ODOE stated significant investments to upgrade the onshore electric transmission grid are likely needed to accommodate large-scale floating offshore wind projects. Referencing studies from NREL and Pacific Northwest National Laboratories, ODOE notes the threshold for significant transmission infrastructure development is necessary around 2.6 GW of offshore wind capacity. Per ODOE, no single interconnection point on Oregon's coastal grid can accommodate 2 GW and the Bonneville Power Administration notes that southern Oregon existing transmission system, with upgrades, can only accommodate 1 GW before transmission infrastructure

<sup>&</sup>lt;sup>16</sup> Pg. 5, https://www.nrel.gov/docs/fy20osti/74597.pdf

<sup>&</sup>lt;sup>17</sup> Pg. 24, https://www.oregon.gov/energy/energy-oregon/Pages/fosw.aspx

<sup>&</sup>lt;sup>18</sup> Arent, Douglas et al. *Improved Offshore Wind Resource Assessment in Global Stabilization Scenarios*. NREL/TP-6A20-55049. <a href="https://www.nrel.gov/docs/fy13osti/55049.pdf">https://www.nrel.gov/docs/fy13osti/55049.pdf</a>

<sup>19</sup> https://www.boem.gov/BOEM-2020-026

expansion is needed.<sup>20</sup> The NREL study notes that northern transmission centers, such as Wendson and Fairview substations, can receive up to 1.5 GWs from both WEAs.<sup>21</sup>

Any transmission infrastructure expansion in Oregon may come with benefits. ODOE notes in their "Floating Offshore Wind: Benefits & Challenges for Oregon" 2022 report that floating offshore wind can encourage alternative benefits such as replacing the development of tens of thousands of onshore acres for renewable energy to meet state goals, or the development of a nearby renewable hydrogen production facility. The 2020 BOEM PNNL study indicates annual generation cost savings due to replacement of fossil fuel plants totaling near \$86 million for 3 GW of offshore wind deployment. This savings is associated with significant emissions reductions. <sup>22</sup> In addition, ODOE notes that floating offshore wind can increase the grid reliability and power quality for local coastal communities that are more vulnerable to power disruptions from natural disasters or inclement weather. Finally, developing transmission infrastructure for offshore wind can assist Oregon in reducing the reliance on existing east-west transmission pathways (Figure 7) and providing for alternative north-south interregional lines, thereby increasing the state's overall power resilience. <sup>23</sup>

<sup>&</sup>lt;sup>20</sup> https://www.oregon.gov/energy/Data-and-Reports/Documents/2022-Floating-Offshore-Wind-Report.pdf

<sup>21</sup> https://www.nrel.gov/docs/fy22osti/81244.pdf

<sup>&</sup>lt;sup>22</sup> Pg. 44, <a href="https://www.boem.gov/sites/default/files/documents/regions/pacific-ocs-region/environmental-science/BOEM-2020-026.pdf">https://www.boem.gov/sites/default/files/documents/regions/pacific-ocs-region/environmental-science/BOEM-2020-026.pdf</a>

<sup>&</sup>lt;sup>23</sup> https://www.oregon.gov/energy/energy-oregon/Pages/fosw.aspx

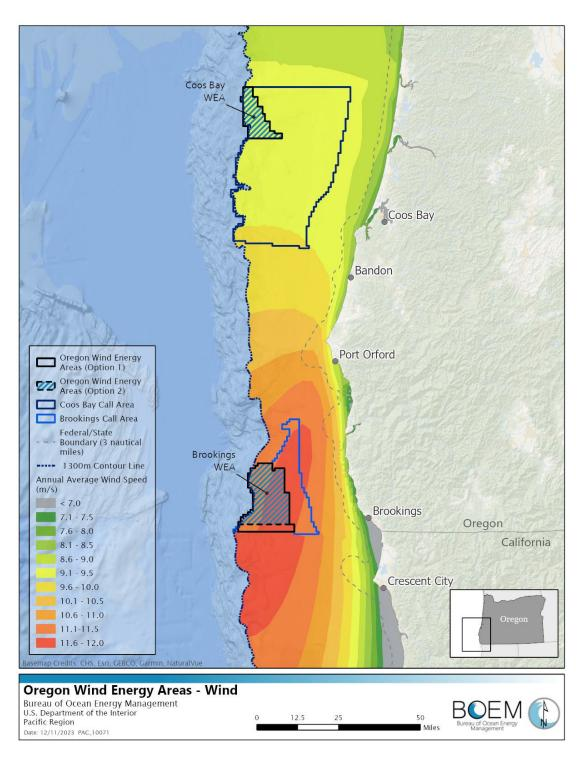


Figure 6: Offshore Wind Speeds for Oregon Source: National Renewable Energy Laboratory<sup>24</sup>

-

<sup>&</sup>lt;sup>24</sup> Draxl, Caroline, Walt Musial, George Scott, and Caleb Phillips. 2017. "WIND Toolkit Offshore Summary Dataset." NREL Data Catalog. Golden, CO: National Renewable Energy Laboratory. Last updated: September 16, 2022. DOI: 10.7799/1375460

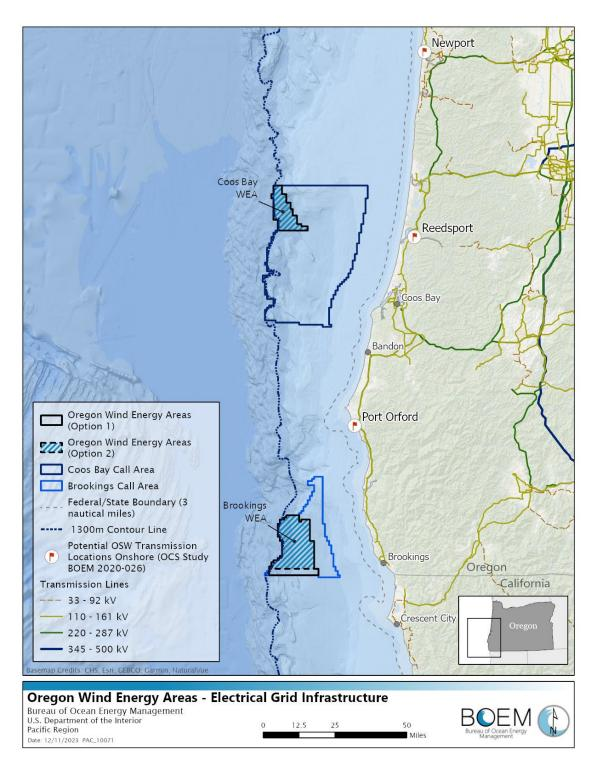


Figure 7: Oregon Transmission Distribution and Connectivity

Source: Homeland Infrastructure Foundation-Level Data<sup>25</sup>

\_

 $<sup>\</sup>frac{25}{https://hifld-geoplatform.opendata.arcgis.com/datasets/geoplatform::transmission-lines/explore?location=43.326051\%2C-123.318132\%2C7.90$ 

#### C. Nominations

In response to the 2022 Call, BOEM received nominations from four qualified entities proposing to develop offshore wind in Oregon. Nominations and locations for the Coos Bay and Brookings Call Areas are listed below and in Figure 8.

- 1. Avangrid Renewables LLC
- 2. BlueFloat Energy Oregon LLC
- 3. OW North America Ventures LLC
- 4. U.S. Mainstream Renewable Power Inc

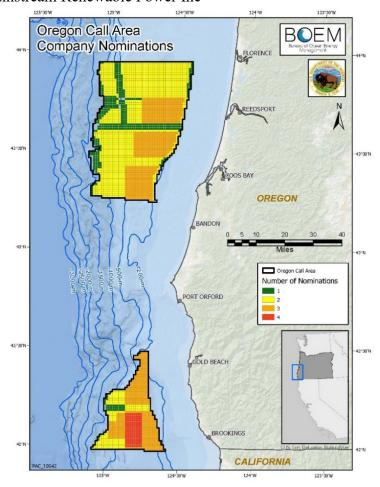


Figure 8: Oregon Call Areas Nominations of Interest

Additional information about nominations received by BOEM, including maps, nomination rationale and OCS block tables are available online at: <a href="https://www.boem.gov/renewable-energy/state-activities/Oregon#tabs-8741">https://www.boem.gov/renewable-energy/state-activities/Oregon#tabs-8741</a>.

# V. Considerations for Area ID

BOEM considered multiple existing uses of the Oregon coast in developing the Draft and Final WEAs and used NCCOS spatial modeling to identify the most suitable areas for offshore wind

development within the Call Areas. Based on the Final NCCOS Report (see Appendix B), the Final WEAs have less conflict than other areas within the Call Areas in Oregon. BOEM will continue to assess potential environmental impacts throughout its renewable energy authorization process to determine if potential impacts could be avoided, reduced, or mitigated prior to leasing or project construction. Offshore wind industry comments noted that WEAs need to be large enough (i.e., preferably 1 GW minimally) to reach economies of scale for a viable industry and that WEAs should be more regularly shaped to encourage more optimal wind turbine layout.

The topics of concern raised most about potential offshore wind development in and around the WEAs include: (1) places and resources of importance to Tribal governments, (2) commercial and recreational fishing, (3) vessel traffic, (4) Department of Defense, (5) seafloor habitat, (6) marine mammals and sea turtles, (7) avian species and (8) NOAA scientific surveys. Highlights of BOEM's analysis are included in the sections below in addition to discussions related to other concerns raised, such as (a) visual impacts, (b) coastal upwelling, and (c) general public sentiment toward wind energy development offshore Oregon.

# 1. Places and Resources of Importance to Tribal Governments

BOEM received comments and responses on the Draft WEAs from the following Tribes: CTCLUSI, the Confederated Tribes of Warm Springs, Coquille Indian Tribe, Cow Creek Band of Umpqua Tribe of Indians, Elk Valley Rancheria, Karuk Tribe, Makah Tribe, and Santa Ynez Band of Chumash Indians; comments were also received from the Affiliated Tribes of Northwest Indians (ATNI). During consultation meetings, staff-level meetings, joint Tribal outreach meetings, and in written comments, Tribes conveyed the cultural and spiritual importance of the ocean and coastal ecosystems and raised concerns about potential impacts to sacred sites, places, and resources of importance. Concerns were expressed over the implications potential offshore wind projects may have on sustainable ecosystems and how potential projects might impact the local economy, fisheries, and treaty rights and resources. Details on these comments and concerns are discussed further in the topical sections below. The recommended Final WEAs avoid potential submerged landform features, which Coquille Indian Tribe, CTCLUSI, and other Tribes previously expressed as an area of concern.

Many comments from Tribal Nations focused on potential impacts from a project build out. To ensure potential impacts from potential projects are available for analysis and supported by site-specific data, BOEM's offshore wind regulations require the submission of information about the construction, operation, and decommissioning of a lessee's proposed offshore wind facility, including transmission facilities, with the submission of a COP.

BOEM is committed to upholding Tribal trust responsibilities and fostering working relationships based on meaningful consultation. BOEM is always and will continue to engage and invite consultation throughout the offshore wind authorization process.

## 2. Commercial and Recreational Fishing

Fishing is an important activity along the Oregon coast. Floating wind facilities are likely to be incompatible with certain gear and fishing methods used in the deeper waters offshore Oregon (e.g., trawl, pot/trap, longline, nets). Fishing information, including maps and spatially

represented data, gathered during the offshore wind energy planning process is available online at: <a href="https://databasin.org/galleries/ae21ddeb4fd642f1a382f96adc898dbe">https://databasin.org/galleries/ae21ddeb4fd642f1a382f96adc898dbe</a>.

Fishing activities were considered throughout the WEA development process, including with the Call and during Area ID, to ensure that major conflicts are identified and minimized to the extent practicable. This effort included collaboration with NOAA NCCOS, NMFS, Oregon State agencies, and outreach to fishing individuals and groups, including the PFMC to identify the areas of least conflict. Figure 9 illustrates the suitability of fisheries activity in the Coos Bay and Brookings WEAs displayed as relative values determined by NMFS and ODFW. The WEAs avoid 98% of the areas NMFS and ODFW recommended for exclusion. Further outreach and consideration of fishing issues will continue throughout BOEM's offshore wind authorization process.

The waters offshore Oregon support numerous types of fishing, and many ocean users and Tribal Nations place high cultural and economic significance on these activities. Species of commercial interest in Oregon include groundfish, coastal pelagic species, crab, highly migratory species, salmon, shellfish, and shrimp. Complete spatial data are not available for all species. For instance, salmon near the Draft WEAs were best described by vessel monitoring system (VMS) report data (Figure 10).

Revenue data are also used to more fully describe fisheries. In 2021, commercial fishery landings and revenue, respectively, were 51,948 metric tons and 74.6 million dollars for the Port of Newport, 10,073 metric tons and 43.2 million dollars for the Port of Coos Bay, and 5,472 metric tons and 18.7 million dollars for the Port of Brookings, respectively (Pacific Fisheries Information Network (PacFIN) 2022b). <sup>26</sup> Many commenters, including ODFW, stated that there are few areas off the Oregon coast that are not actively used by fisheries, making marine spatial planning for offshore wind a challenge. Given the ubiquity of fishing activity along the Pacific Coast, no single exclusion area would resolve all potential commercial fishing conflicts. However, as discussed below, fisheries economic productivity declines with depth and distance from shore and the WEAs intentionally exclude 98% of the areas recommended for exclusion by NMFS and ODFW.

NOAA provided data in their comment letter that shows proportions of ex-vessel revenue for seven species (Dungeness crab, at-sea and shoreside hake, market squid, pink shrimp, albacore tuna, Chinook salmon, and sablefish) relative to totals across entire West Coast (Table 2 and Figure 11). These seven species account for about 80% of all commercial fisheries revenue on the West Coast. For instance, NMFS highlighted that 0.4799% and 0.2040% of total West Coast at-sea hake ex-vessel revenue were harvested in the Brookings and Coos Bay WEAs respectively. Their statement matches the available spatial data showing this fishery to largely occur nearshore of the WEAs (Figure 12). NMFS comments note that smaller scale assessments are necessary to fully understand socioeconomic impacts. The PFMC recommended that BOEM integrate socioeconomic values of fisheries and ports from the forthcoming Pacific Fishing Effort Mapping (PacFEM) project before finalizing WEAs. Further assessment of socioeconomic impacts will continue to occur in subsequent stages of the BOEM leasing process and will incorporate PacFEM project outputs when available.

\_

<sup>&</sup>lt;sup>26</sup> PacFIN. 2022b. Report ALL005 WOC All Species by Port Group. Reports Dashboard. [accessed 2022 Oct 22]. https://reports.psmfc.org/pacfin/f?p=501:1000

Table 2: Proportion of fisheries ex-vessel revenue from 2011–2020 captured within the original Brookings and Coos Bay Call Areas and within the Draft WEAs for the seven on the West Coast species listed. These seven species account for about 80% of all commercial fisheries revenue landed on the West Coast.

Source: NOAA comment letter BOEM-2023-0033-0508

Offshore Wind Site	Dunge- ness	At-sea Hake	Shore- side Hake	Market Squid	Pink Shrimp	Albacore	Chinook	Sable-fish	Total
Brookings Call Area	0.0003%	3.0423%	0.1689%	0.0000%	0.0072%	0.0170%	0.0474%	1.0844%	0.3127%
Brookings WEA	0.0000%	0.4799%	0.0158%	0.0000%	0.0046%	0.0138%	0.0000%	0.4320%	0.0662%
Coos Bay Call Area	0.1198%	11.7100%	3.8140%	0.0000%	5.3487%	1.3493%	0.8260%	5.3607%	2.1061%
Coos Bay WEA	0.0000%	0.2040%	0.0013%	0.0000%	0.0000%	0.1147%	0.0000%	0.3057%	0.0444%

Tribes, including CTCLUSI, Coquille Indian Tribe, the Confederated Tribes of Warm Springs, Elk Valley Rancheria, Makah Tribe, Karuk Tribe, Cow Creek Band of Umpqua Tribe of Indians, and ATNI provided comments on concerns about the potential impact of offshore wind energy to fisheries and access to fishing areas, including the potential impact to native fish and wildlife that are culturally significant species and first foods for some Tribes. Many Tribes provided comments regarding their concerns of potential impacts to salmon, lamprey, and other anadromous species, which are often used as a staple food source. The Karuk Tribe provided comments regarding concerns of electromagnetic impacts on lamprey, a traditional food source, as well as the potential to deter species from entering spawning, rearing, holding, or refugial areas hosted by the Klamath River and other freshwater tributaries leading to the Pacific Ocean. Many Tribes recommended further analysis on the impacts to fish and wildlife, including CTCLUSI who requested a more comprehensive siting analysis to include data of additional protected species. BOEM notes that many of these topics have been submitted as proposals for consideration in BOEM's annual studies planning process. These proposals will be vetted by subject matter experts and considered for funding for further scientific research. See https://www.boem.gov/environment/environmental-studies/environmental-studies-planning.

BOEM will continue to balance concerns and input from diverse ocean users, including those from Tribal Nations and fishing interests, using the spatial suitability modeling tool to help do so. The model is useful in understanding ocean ecosystems and the interactions of human uses and natural resources by using a mathematical calculation with minimal bias to support siting decisions. In the suitability model, BOEM chose to include a conservative fishing dataset with very low suitability for offshore wind to reflect the comments and concerns from the fishing industry about the incompatibility between offshore wind and the fishing industry, and the

importance of maintaining access to existing fishing grounds. BOEM finds that the Final WEAs avoid the majority of fishing grounds and, according to the NOAA comment letter, only 0.11% of the 7 fisheries that make up 80% of all commercial fisheries landed along the West Coast (Dungeness crab, at-sea and shoreside hake, market squid, pink shrimp, albacore tuna, Chinook salmon, and sablefish) is harvested within the WEAs (Figure 11). BOEM will continue to fund environmental studies to close knowledge gaps and is currently working on a study to determine how offshore wind may shift the distribution of fishing effort in relation to treaty-reserved fishing areas. BOEM also plans to fund a study to evaluate potential effects from offshore wind on salmon and lamprey and will continue to incorporate consideration of data needs identified by these commenters throughout the offshore wind authorization process and as new data acquisition initiatives and environmental studies advance.

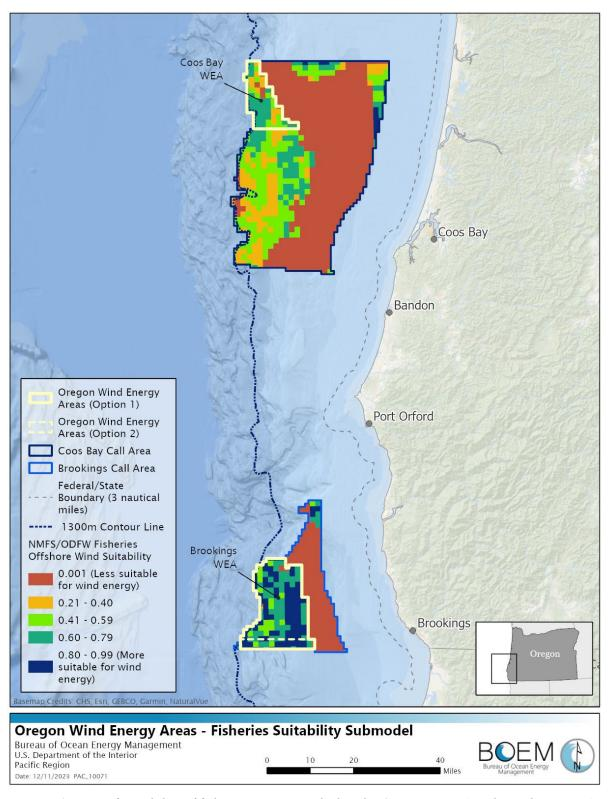


Figure 9: Map of suitability of fisheries activity ranked to the Coos Bay WEA and Brookings WEA Options displayed as relative values determined by NFMS and ODFW

Source: BOEM, NCCOS

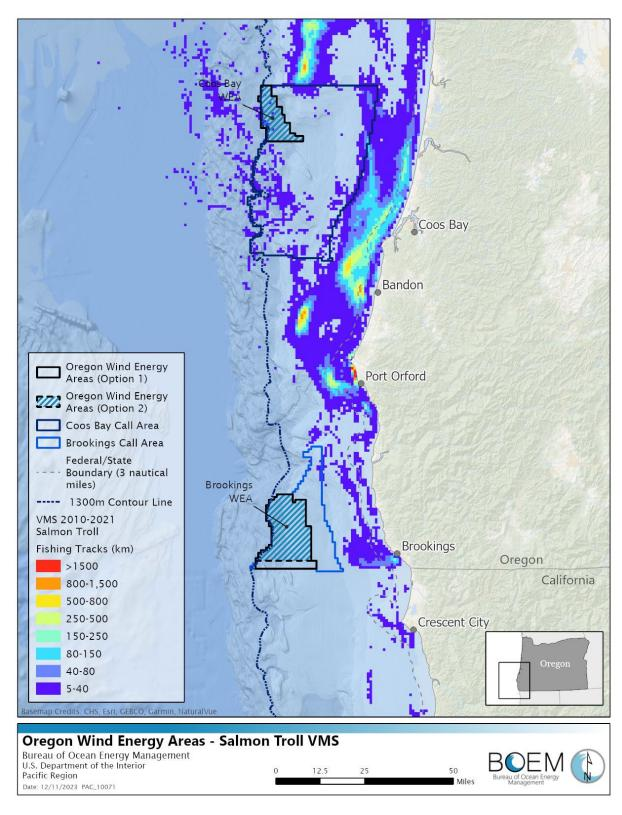


Figure 10: Map of Coos Bay and Brookings WEA Options overlayed with Pacific salmon troll data Source: NOAA Office of Law Enforcement, California State Polytechnic University, BOEM

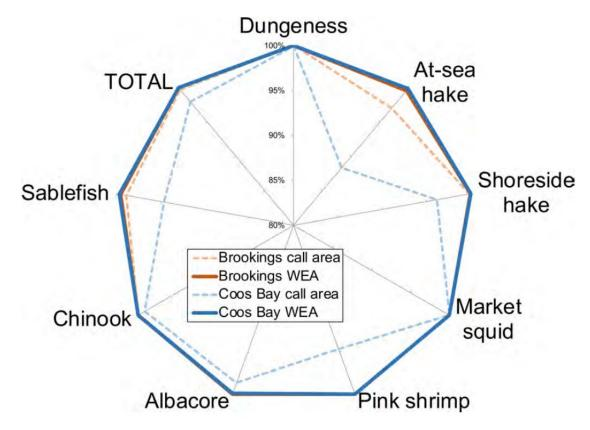


Figure 11: Radar plot of the proportion of revenue from 2011-2020 captured **outside** of the original Brookings and Coos Bay Call Areas and **outside** the Draft WEAs for the seven West Coast fisheries species listed. Note, this plot is the inverse of the values shown in Table 2.

Source: NOAA comment letter BOEM-2023-0033-0508

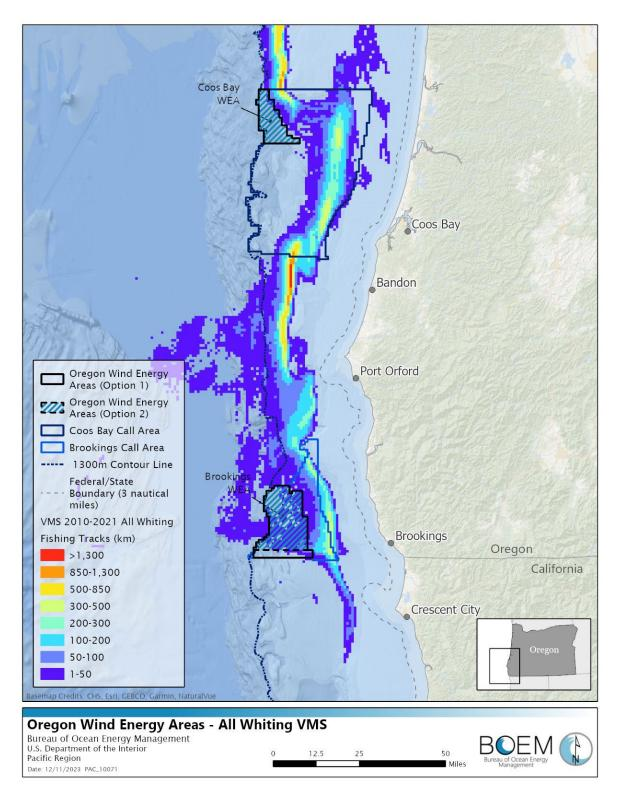


Figure 12: Map of Coos Bay and Brookings WEA Options overlayed with Pacific whiting (hake) track data

Source: NOAA Office of Law Enforcement, California State Polytechnic University, BOEM

# 3. Vessel Traffic

Ocean transportation for shipping, commercial, and recreational purposes occurs continuously offshore Oregon. Transit between ports and areas of north-south transit lanes, north-south coastal traffic, and the fishing efforts described above all occur offshore Oregon (Figure 13). USCG's future traffic planning and the 2019 offshore traffic patterns, based on AIS data, are shown in Figure 13 along with the Call Areas, Draft WEAs, and recommended WEAs.

Multiple commenters, including many fishing individuals and groups, such as the American Albacore Fishing Association, Western Fishboat Association, Responsible Offshore Development Alliance (RODA), and West Coast Seafood Processors Association, recommended access plans due to concerns that the WEAs may create navigational difficulties for the fishing industry.

As shown in Figure 13, both the Draft WEAs and the recommended WEAs avoid the final PACPARS port access routes proposed by the USCG.<sup>27</sup> BOEM will continue to work with the USCG to ensure safe navigation in and around any potential future offshore wind facilities.

<sup>&</sup>lt;sup>27</sup> <u>https://www.federalregister.gov/documents/2023/06/05/2023-11878/port-access-route-study-the-pacific-coast-from-washington-to-california</u>

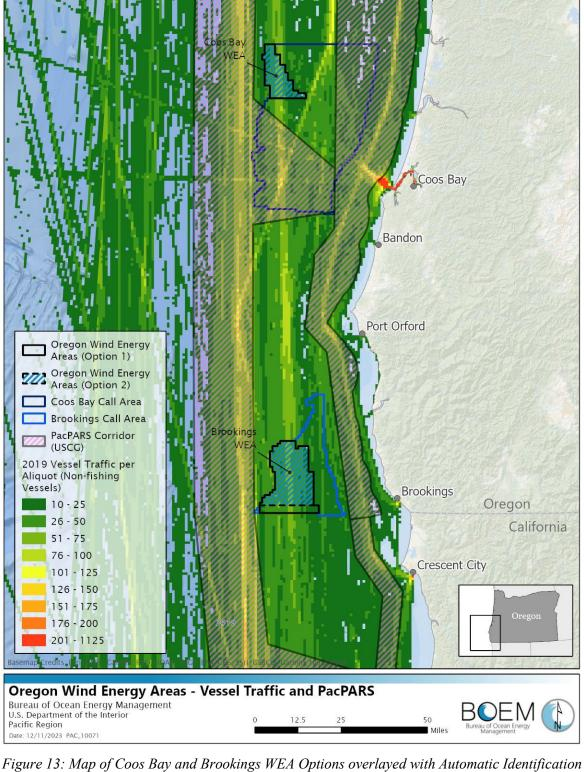


Figure 13: Map of Coos Bay and Brookings WEA Options overlayed with Automatic Identification System (AIS) data for all ship traffic traveling through an aliquot (1.2 x 1.2 kms) in 2019 and USCG PACPARS Routing Map

AIS Source: U.S. Coast Guard Navigation Center, NOAA Office for Coastal Management, BOEM. PACPARS Source: U.S. Coast Guard.

# 4. Department of Defense (DOD)

On May 17, 2022, the DOD submitted comments and a map to BOEM outlining areas of national security concern that should be considered for removal from future offshore wind development (see Appendix B: Appendix H – National Security Data). The DOD identified 570,053 acres in the Coos Bay Call Area that conflict with national security. These areas identified by the DOD reduced the Coos Bay Call Area by 65.3% and did not include any reductions to the Brookings Call Area.

BOEM used the areas identified by DOD as a constraint in the NCCOS spatial suitability model. As shown in Figure 14, the WEAs avoid the areas identified by the DOD. BOEM will continue to work with the DOD to ensure our nation's national security concerns are incorporated into BOEM's offshore wind planning process.

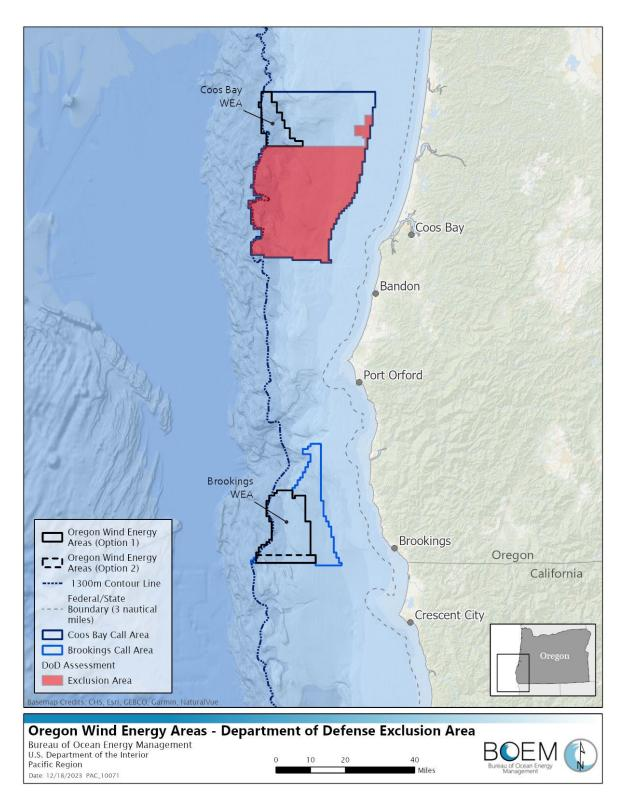


Figure 14: Map of Coos Bay and Brookings WEA Options overlayed with DOD Assessment Map of the Oregon Call Areas

Sources: BOEM, Military Aviation and Installation Assurance Siting Clearinghouse (DOD)

## 5. Seafloor Habitat

The seafloor off the Oregon coast includes numerous types of habitats that have distinct geological features, are biologically important for marine life, and support commercial and recreational fisheries. Floating wind facilities would anchor and have structures and cables that disturb and could permanently alter the seafloor. These recommended WEAs avoid prominent features, including underwater canyon systems and banks. For instance, a prominent geologic feature offshore southern Oregon is Heceta Bank where rocky margins and seasonal currents provide vital nutrients that support biodiversity and high fish abundance. BOEM does not recommend any changes from the Draft WEAs based on seafloor habitat. Our rationale is explained further below, with a focus on information from the ODFW, NOAA, and PFMC letters.

In the recommended WEAs, there are no areas designated as Essential Fish Habitat Conservation Areas (EFHCAs) or Habitats of Particular Concern (HAPCs) (Figure 15). These are areas identified by the PFMC, as required by the Magnuson-Stevens Fishery Conservation and Management Act (MSA), to conserve and enhance essential fish habitat for PFMC managed species. In response to the Call, PFMC requested that the northern regions of both Coos Bay and Brookings Call Areas be excluded due to potential concerns with rock habitat, coral and sponge density, and concentrations of methane bubbles. PFMC noted the importance of Rogue Canyon in the Brookings Call Area to the EFHCA. The recommended WEAs avoid the prominent geological features, including underwater canyon floors and walls; larger seafloor features including Heceta Bank and the Brush Patch; and currently designated essential fish habitats (Figure 15).

BOEM recognizes the importance of seafloor habitats to the regional ecosystems, as well as commercial and recreational fisheries they support. Seafloor habitats of interest include deep sea corals, methane seeps, carbonate deposits, and hard substrate areas such as rocky reefs. Hard substrate areas, for instance, provide a foundation for long-lived sessile organisms, shelter for invertebrates, and support many species contained within the Pacific Groundfish Fishery. BOEM started contributing to a regional seafloor mapping effort in the vicinity of the WEAs in 2010, when BOEM funded Oregon State University to collect data for use in a PFMC Groundfish Fishery Management Plan review. Through the establishment of a multi-year, multi-institutional combined research campaign known as Expanding Pacific Research and Exploration of Submerged Systems (EXPRESS)<sup>28</sup> in 2017, BOEM now works with multiple partners to collaboratively prioritize and fund new mapping and sampling initiatives on the West Coast. A map of the current status of mapped and unmapped areas near the Call Areas and WEAs is shown in Figure 16. In April 2024, EXPRESS plans to map potential cable routing areas along the 200 m depth contour, which was outlined as a priority data gap for PFMC and ODFW.

Seafloor data sets used in the NCCOS Report are largely interpreted using available data and, when combined with limited visual surveys, indicate more surveys are needed. The Oregon Conservation Coalition (OCC) noted that sponge habitats were not included in the NCCOS analysis since sponge data is not available. Commenters, such as ODFW and PFMC, noted new

-

<sup>28</sup> https://www.usgs.gov/centers/pcmsc/science/express-expanding-pacific-research-and-exploration-submerged-systems

high-resolution data exists for sensitive habitats that should be incorporated into models. BOEM will continue to use the best available data, including any new or recently obtained data, with future site-specific benthic characterization surveys within potential lease and cable corridors areas to identify sensitive habitat areas.

ODFW, PFMC, and others recommended BOEM conduct an analysis of the potential impacts on larval recruitment and community structure from offshore wind development, as well as better understand spawning ground locations. Several Tribes, including the Makah Tribe, expressed concerns about the potential impacts to larval nurseries. BOEM will continue to analyze potential impacts to commercial and recreational fisheries throughout the offshore wind authorization process, a process that will include NEPA analysis of leasing activities prior to holding a lease sale and NEPA analysis of the construction, operation, and decommissioning of a proposed facility with the submission of a COP.

Several commenters, such as PFMC, ODFW, and NMFS, were concerned that offshore wind activities could damage unique sea floor habitats and recommended BOEM analyze cable routes and remove particular seafloor features at the 1,200-meter (i.e., aliquot) scale from further consideration. Seafloor features at this scale, such as rocky reefs and carbonate deposits, are emphasized as sensitive habitats because they correlate with the presence of rare and/or fragile deep-water coral and sponge species along with higher densities of commercially fished species (Figure 17).

Should a lease sale proceed, BOEM will require extensive, high-resolution habitat mapping and data collection as described in the 30 C.F.R. part 585, BOEM's guidance, and potential future lease stipulations. Avoidance or mitigation strategies will be developed and reviewed with the submission of a COP, prior to BOEM's decision to approve, approve with modification, or not approve. Additionally, if areas are leased, lease holders will be required to avoid sensitive seafloor habitats.

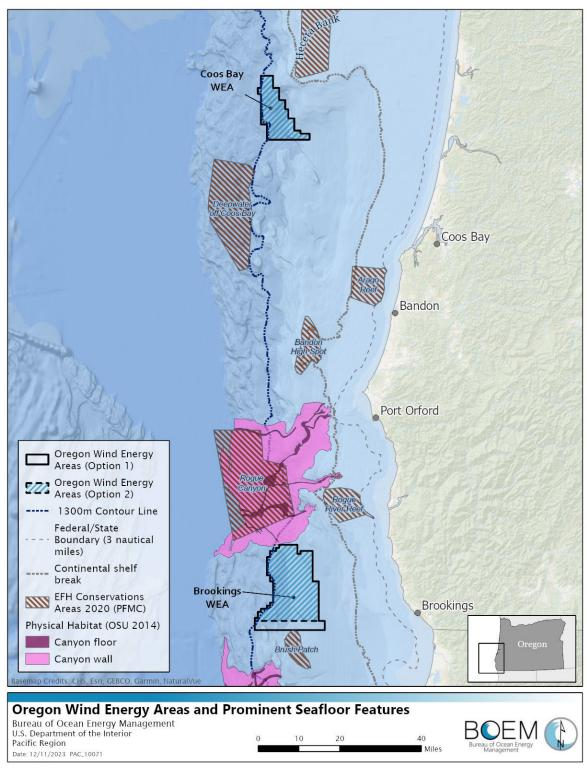


Figure 15: Map of prominent sea floor features and designated areas in relation to Coos Bay and Brookings Option 1 WEAs. PFMC areas include Essential Fish Conservation Areas and Habitats of Particular Concern as described in the PFMC's Amendment 28 document downloaded from OROWindMap and their comment letter. Canyon features and the shelf break depth contour come from Oregon State University data set and report also cited as Goldfinger et. al. 2014 by commenters.

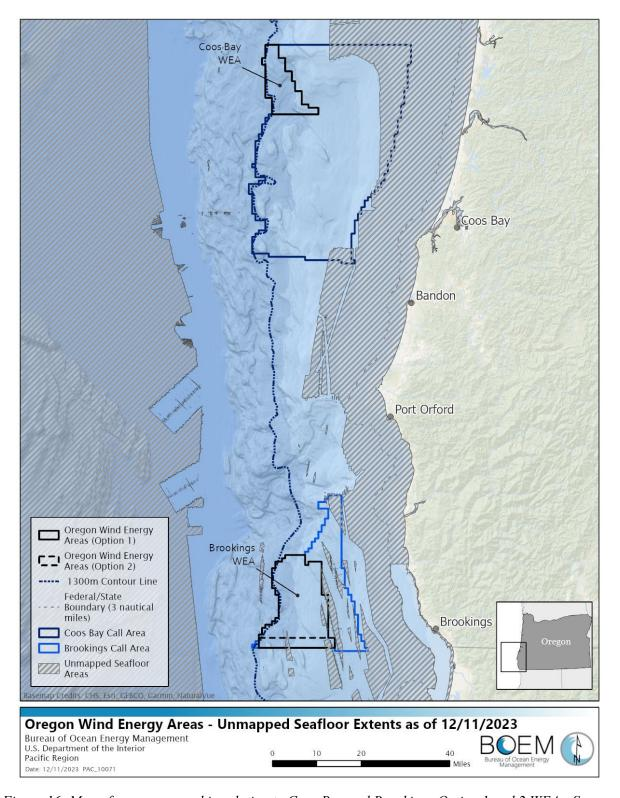


Figure 16: Map of areas surveyed in relation to Coos Bay and Brookings Option 1 and 2 WEAs. Surveys are a compilation of many sources mostly from multibeam echosounder systems. This is a type of sonar that can indicate changes in depth typically at a 10- to 60-meter resolution.

Source: USGS

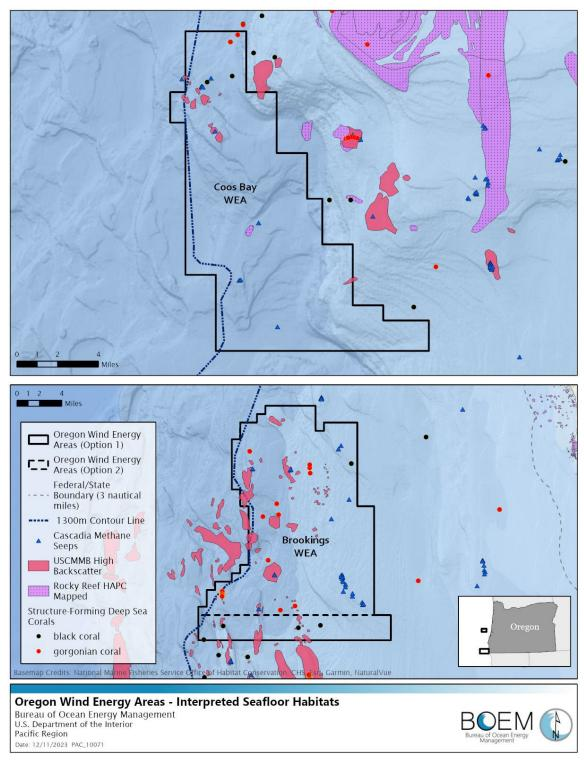


Figure 17: Maps of Coos Bay and Brookings Option 1 and 2 WEAs overlayed with available seafloor data sets largely interpreted from high-resolution physical data sources.

Seeps source: Johnson et al. 2015, Merle et al. 2021, NOAA Office of Coast Survey, Riedel et al. 2018, Rudebusch et.al 2023. Hardbottom source: U.S. Cascadia Margin MultiBeam (USCMMB). HAPC source: Oregon State University, Active Tectonics & Seafloor Mapping Lab (AT&SML), NOAA Fisheries Northwest Fisheries Science Center, BOEM. Corals source: NOAA

#### 6. Marine Mammals and Sea Turtles

Leatherback sea turtles and multiple species of marine mammals occur off the Oregon Coast. The state of the best available scientific knowledge regarding Endangered Species Act (ESA) listed marine mammal and leatherback sea turtle distribution and critical habitat and the geographic overlap with the WEAs is described below. BOEM also considered biologically important areas (BIAs) for all marine mammal species in relation to the Final WEAs. No changes are recommended to the WEAs due to considerations related to marine mammals and sea turtles.

As is standard BOEM policy, avoidance of critical habitat and biologically important or sensitive areas is a priority wherever possible. In accordance with BOEM's regulations, issuance of a lease does not convey development rights to the lessee, and all plans will undergo additional environmental review and BOEM will comply with regulatory consultation responsibilities under Section 7 of the ESA. During these assessments, the best available scientific information will be used to assess the potential impact from the proposed actions, including vessels transiting to and from the Proposed Action Area that would likely intersect with critical habitat and BIAs; proposed cable routes; and potential impacts to oceanographic processes and prey species. The potential impacts from the proposed actions will be evaluated and mitigated, as appropriate, to minimize any potential impacts to protected species. Typically, BOEM, through consultation with NOAA Fisheries, develops 'Project Design Criteria' and 'Best Management Practices' to minimize impacts to protected species related to lease issuance and site characterization and site assessment activities, and expects to continue this process if COPs are received.

Comments received from Federal and state agencies, researchers, Tribes, and members of the public were concerned largely with potential impacts to cetaceans, pinnipeds, and leatherback sea turtles from offshore wind development and operations. These concerns included potential entanglement, vessel strikes, and impacts to migratory routes and food sources, such as salmon populations for southern resident killer whales, as well as the effects of electromagnetic fields produced by turbines and cables and cable locations on foraging activities of gray whales and leatherback sea turtles. CTCLUSI and ATNI requested expansion of data analysis to include all marine mammal use in the project areas and assess potential impacts to migration, feeding, and residential use, and CTCLUSI specifically expressed concerns regarding collisions with wildlife, impacts to abundance and distribution, entanglement, and displacement due to noise and vessel traffic. BOEM finds these concerns are associated with the construction and operation of an offshore wind facility and thus will continue to analyze these issues and work with partners and stakeholders as required in the regulations before a decision is made to authorize development in any area leased.

Many commenters were concerned with whale mortality events on the East Coast, and some attributed this to offshore wind activity while others noted there is no statistical uptick in whale casualty events since the start of offshore wind activities on the Atlantic. One commenter remarked that wind turbines should not be built in the WEAs until it is understood what is killing whales in the East Coast and a mitigation plan is implemented. To date, no whale mortality has been attributed to offshore wind activities. According to NOAA, at this time, there is no scientific evidence that noise resulting from offshore wind site characterization surveys could

potentially cause mortality of whales.<sup>29</sup> There are no known links between recent large whale mortalities and ongoing offshore wind surveys.

The Coos County Commission Board Chair was concerned that offshore wind development would reduce wind turbulence and impact plankton distribution resulting in potential impacts to, or the elimination of, food resources for plankton feeders such as certain whale species. A recent study report evaluating potential hydrodynamic impacts from offshore wind energy on Nantucket Shoals regional ecology, including impacts to zooplankton prey for North Atlantic right whales, states that knowledge of the effects of offshore wind turbine structures on hydrodynamics is limited and primarily based on modeling studies in the North Sea that have not been validated by observations. The report explains that offshore wind structures could result in increasing or decreasing zooplankton densities, or turbines may have no appreciable impact on right whale foraging dynamics. In line with recommendations from this report, BOEM is currently funding studies to expand scientific understanding of these potential hydrodynamic effects from offshore floating wind in the Pacific which will be used to inform future decision-making.

Several comments suggested removing portions of the WEAs from further consideration due to overlap with BIAs that are considered high use or important areas for many marine mammal species. For instance, NMFS requested during public comments for the Call that BOEM should avoid areas south of 42°10' N latitude and areas shallower than 250 m isobath to protect marine mammals such as blue and humpback whales. Others requested BOEM use the latest BIA data, not information from 10 years ago. This new, as yet unpublished, BIA data was provided to BOEM after the Draft WEAs were published for comment and includes updated and new parent and core BIAs. NMFS recommends removing areas that overlap with newly identified core BIAs. This consists of the southeastern corner of the Brookings WEA that overlaps with a portion of the core BIA for humpback whales and the western portion of the Coos Bay WEA due to overlap with a newly defined fin whale core BIA.

There were also concerns about offshore wind development and operations overlapping with leatherback sea turtle critical habitat, particularly near Heceta Bank (Figure 18). RODA noted sea nettles, a favorite prey for leatherback sea turtles, are prevalent in the WEAs. Some commenters said leatherback sea turtles were not fully considered in drafting the WEAs. Many organizations, including NMFS and individual commenters, recommended removing the northwest portion of the Coos Bay WEA to protect leatherback sea turtles.

After publishing the Call, BOEM and the State of Oregon worked extensively to gain access to all existing data sources relevant to marine mammal and sea turtle species likely to occur in the Call Areas and made those data available through OROWindMap. These data were analyzed in the spatial suitability modeling process and specifically consider areas of biological importance (including migratory corridors) and critical habitat. In comments on the Draft WEAs, NOAA

National Academies Press. https://doi.org/10.17226/27154

38

<sup>&</sup>lt;sup>29</sup> https://www.fisheries.noaa.gov/new-england-mid-atlantic/marine-life-distress/frequent-questions-offshore-wind-and-whales#:~:text=At%20this%20point%2C%20there%20is,and%20ongoing%20offshore%20wind%20surveys <sup>30</sup> National Academies of Sciences, Engineering, and Medicine. 2023. Potential Hydrodynamic Impacts of Offshore Wind Energy on Nantucket Shoals Regional Ecology: An Evaluation from Wind to Whales. Washington, DC: The

<sup>&</sup>lt;sup>31</sup> Calambodikis J, Kratofil MA, Palacios DM, Lagerquist B, Schorr GS, Hanson MB, Baird RW, Forney KA, Becker EA, Rockwood RC, Hazen EL. In review. Frontiers in Marine Science.

provided unpublished BIA data updates, and BOEM considered these data as described below.

North Pacific right whales (listed as Endangered under the ESA) remain in the southeastern Bering Sea from May through December with peak call detection in September. <sup>32</sup> No North Pacific right whale calls were detected from January to April in the southeastern Bering Sea, which supports the theory that North Pacific right whales migrate out of the Bering Sea during winter months.<sup>33</sup> Outside of the Bering Sea and Gulf of Alaska, from 1950 to present, there have been at least four sightings of North Pacific right whales from the eastern population. Most recently, a right whale was sighted off Vancouver Island in May 2020. One North Pacific right whale was seen off La Jolla, California in April 2017, and a different animal was sighted off the Channel Islands in May 2017. Sightings have occurred in Mexican waters and thus there is some evidence that North Pacific right whales travel through Oregon waters to reach southern California or Mexico in the summer months, though by what route and in what number species utilize this unconfirmed migratory route is unknown.<sup>34</sup> There is no North Pacific right whale critical habitat in Oregon waters. 35 Low numbers of sightings of individuals from a very small population makes any kind of demographic analysis challenging. Since the 1950s, there have been no sightings offshore Oregon, the small population size (approximately 31 individuals) indicates that North Pacific right whales are unlikely to be present in the Oregon WEAs, and there is no overlap with critical habitat.

There are fewer than 75 animals left in the endangered Southern resident killer whale (SRKW) (listed and Endangered under the ESA) distinct population segment (DPS), and the population has been steadily declining over the last decade. Disturbance from vessels and their associated sound has been identified as one of three primary threats to SRKWs, since it can impact their behavior and feeding, increase their energy expenditure, and possibly reduce their ability to successfully find and capture prey.

Critical habitat for SRKWs was revised on August 2, 2021<sup>36</sup> and includes "passage conditions to allow for migration, resting, and foraging" as a habitat feature essential to the conservation of the DPS. Within the geographical area occupied by SRKWs, six coastal areas were identified as critical habitat and incorporate all three essential features; these areas are located in U.S. waters from Cape Flattery, Washington, south to Point Sur, California, between the 6.1-m and 200-m depth contours.

Two of three pods of SRKWs have been reported using central and southern Oregon waters in the winter months (primarily January through March). Critical habitat Area 3 is an important

<sup>32</sup> Muto MM, Helker VT, Delean B, Young N, Freed J, Angliss R, Friday N, Boveng P, Breiwick J, Brost B. 2021. Alaska marine mammal stock assessments, 2020. U.S. Department of Commerce, NOAA. 398 p. Report No.: NMFSAFSC-421.

39

-

<sup>&</sup>lt;sup>33</sup> Wright, D. L. 2017. Passive acoustic monitoring of the critically endangered Eastern North Pacific right whale (*Eubalaena japonica*). Final Report to Marine Mammal Commission, Bethesda, MD. 58 p.

<sup>&</sup>lt;sup>34</sup> Muto MM, Helker VT, Delean B, Young N, Freed J, Angliss R, Friday N, Boveng P, Breiwick J, Brost B. 2021. Alaska marine mammal stock assessments, 2020. U.S. Department of Commerce, NOAA. 398 p. Report No.: NMFSAFSC-421.

<sup>&</sup>lt;sup>35</sup> NMFS. 2008. Endangered and threatened species; designation of critical habitat for North Pacific Right Whale. Federal Register. 73(19000):19001-19014.

<sup>&</sup>lt;sup>36</sup> NMFS. 2021. Endangered and threatened wildlife and plants; revision of critical habitat for the Southern Resident Killer Whale distinct population segment. Federal Register. 86(41668):41668-41698.

migratory corridor between the northern and southern areas, which are primary feeding areas.<sup>37,38</sup> Within critical habitat, SRKWs may be impacted by vessels through ship strikes,<sup>39</sup> disturbance and noise, and chemical pollutants/contaminants. The Oregon WEAs do not overlap with SRKW critical habitat nor with updated, but yet unpublished, BIAs (Figure 18 and Figure 19).

Two populations of blue whales (listed as Endangered under the ESA) exist in the eastern and western North Pacific, respectively, with some geographic overlap. 40,41,42,43 According to the NOAA Fisheries Stock Assessment Reports, two stocks are currently recognized in the North Pacific: 1) the Eastern North Pacific Stock, and 2) the Central North Pacific Stock, with an unknown population trend. 44 Although Eastern North Pacific stock feeding occurs further to the north and south of the U.S. West Coast, the U.S. West Coast remains an important feeding area for blue whales in the summer and fall. Updated, but yet unpublished, BIAs identify a large parent BIA that overlaps with the Brookings WEA but the child/core feeding areas are to the east and south of the Oregon WEAs and do not overlap with the Oregon WEAs (Figure 19). There is no critical habitat currently designated for blue whales.

Fin whales (listed as Endangered under the ESA) are distributed throughout the world's oceans and occur in both pelagic and coastal waters, where they feed primarily on krill and fish. The NOAA Fisheries Stock Assessment Reports recognize two stocks, the Northeast Pacific stock (Alaska) and the California, Oregon, and Washington stock. Fin whales occur from the tropical Pacific up to Arctic waters, and are seasonal visitors offshore California, Oregon, and Washington. The number of fin whales off the U.S. West Coast has been increasing since the 1990s. Current research suggests that only some fin whales undergo long-distance migrations, with some individuals remaining resident in warmer waters of the Southern California Bight.

\_

<sup>&</sup>lt;sup>37</sup> NMFS. 2021. Endangered and threatened wildlife and plants; revision of critical habitat for the Southern Resident Killer Whale distinct population segment. Federal Register. 86(41668):41668-41698.

<sup>&</sup>lt;sup>38</sup> NMFS. 2021. Revision of the critical habitat designation for Southern Resident Killer Whales final biological report (to accompany the final rule). 112 pp + Appendices.

<sup>&</sup>lt;sup>39</sup> Raverty S, St Leger J, Noren DP, Burek Huntington K, Rotstein DS, Gulland FMD, Ford JKB, Hanson MB, Lambourn DM, Huggins J, et al. 2020. Pathology findings and correlation with body condition index in stranded killer whales (*Orcinus orca*) in the northeastern Pacific and Hawaii from 2004 to 2013. PLOS ONE. 15(12):e0242505.

<sup>&</sup>lt;sup>40</sup> Stafford KM, Nieukirk SL, Fox CG. 2001. Geographic and seasonal variation of blue whale calls in the North Pacific. Journal Cetacean Research and Management. 3:65-76.

<sup>&</sup>lt;sup>41</sup> Stafford KM. 2003. Two types of blue whale calls recorded in the Gulf of Alaska. Marine Mammal Science 19(4):682-693

<sup>&</sup>lt;sup>42</sup> McDonald MA, Hildebrand JA, Mesnick SL. 2006. Biogeographic characterization of blue whale song worldwide: using song to identify populations. Journal of Cetacean Research and Management 8:55–65.

<sup>&</sup>lt;sup>43</sup> Monnahan, CC, Branch TA, Stafford KM, Ivashchenko YV, Oleson EM. 2014. Estimating historical eastern North Pacific blue whale catches using spatial calling patterns. PLOS ONE, 9(6), e98974.

<sup>&</sup>lt;sup>44</sup> Carretta JV, Oleson EM, Forney KA, et al. 2023. U.S. Pacific marine mammal stock assessments: 2022. La Jolla, CA: US Department of Commerce. Report No.: NMFS-SWFSC-684.

<sup>&</sup>lt;sup>45</sup> Carretta JV, Oleson EM, Forney KA, Weller DW, Lang AR, Baker J, Orr AJ, Hanson B, Barlow J, Moore JE, et al. 2023. U.S. Pacific marine mammal stock assessments: 2022. La Jolla, CA: US Department of Commerce. Report No.: NMFS-SWFSC-684.

<sup>&</sup>lt;sup>46</sup> Mizroch SA, Rice D, Zwiefelhofer D, Waite J, Perryman W. 2009. Distribution and movements of fin whales in the North Pacific Ocean. Mammal Rev. 39(3):193-227.

<sup>&</sup>lt;sup>47</sup> Moore JE, Barlow J. 2011. Bayesian state-space model of fin whale abundance trends from a 1991-2008 time series of line-transect surveys in the California Current. Journal of Applied Ecology 48:1195-1205.

Satellite-tracked fin whales seemed to favor nearshore habitats along the mainland coast, the northern Catalina basin in autumn and winter, and then disperse to the outer waters of the Southern California Bight, offshore and further north in spring and summer. Across the tag data sample years, fin whale use of the Northwest Training and Testing Study Area occurred primarily in late summer and fall. Habitat-based density models built with these data indicate that fin whales are more likely to be present seaward of the continental shelf in offshore waters of Oregon, consistent with sightings from systematic ship surveys out to 300 nm off the U.S. West Coast and satellite tag data (Becker et al. 2020). Survey and acoustic data indicate that fin whale distributions shift both seasonally as well as annually. Survey and acoustic data indicate that fin whale distributions shift both seasonally as well as annually. He parent fin whale BIA overlapping both Oregon WEAs, while only the northwestern side of the Coos Bay WEA overlaps with the fin whale child/core feeding BIA (Figure 19). As yet, there is no designated critical habitat for fin whales.

NMFS identified 14 DPSs of humpback whales (listed as Endangered under the ESA) worldwide under the Endangered Species Act (ESA),<sup>52</sup> based on genetics and movement data.<sup>53,54</sup> In the North Pacific, four DPSs are recognized: Western North Pacific, Hawai'i, Mexico, and Central America. Humpback whales undertake two migrations per year between mostly polar, cold water feeding grounds in the summer months, and subtropical mating and calving grounds in the winter months. During these migrations in the Pacific, concentrations of humpback whales increase with proximity to shore. Seasonal shifts in humpback distribution offshore Oregon occur both up and down the coast, as well as inshore and offshore.<sup>55</sup> Abundance of humpback whales off California/Oregon has increased since the late 1980s.<sup>56</sup>

Humpback whale critical habitat was designated for the Central America and Mexico DPSs in

\_

Mate B, Palacios D, Baker C, Lagerquist B, Irvine L, Follett T, Steel D, Hayslip C, Winsor M. 2018. Baleen whale tagging in support of marine mammal monitoring across multiple navy training areas covering the years 2014, 2015, 2016, and 2017. (Prepared for Commander, US Pacific Fleet. Submitted to Naval Facilities Engineering Command Southwest under Contract No. N62470-15-8006-17F4016 issued to HDR, Inc., San Diego, California).
 U.S. Department of the Navy (U.S. Navy). 2017. Criteria and thresholds for U.S. Navy acoustic and explosive effects analysis (Phase III). Technical Report. 183 p.

<sup>&</sup>lt;sup>50</sup> Calambokidis J, Steiger GH, Curtice C, Harrison J, Ferguson MC, Becker E, DeAngelis M, Van Parijs SM. 2015. Biologically Important Areas for selected cetaceans within U.S. waters – West Coast region. Aquatic Mammals. 41(1):39-53. doi:10.1578/am.41.1.2015.39.

<sup>&</sup>lt;sup>51</sup> Burnham RED, Duffus DA, Mouy X. 2019. The presence of large whale species in Clayoquot Sound and its offshore waters. Continental Shelf Research, 177, 15–23.

<sup>&</sup>lt;sup>52</sup> NMFS. 2016. Endangered and threatened species; identification of 14 distinct population segments of the humpback whale (*Megaptera novaeangliae*) and revision of species-wide listing. Federal Register. 81(62259):62260-62320.

<sup>&</sup>lt;sup>53</sup> Calambokidis J, Falcone EA, Quinn TJ, Burdin AM, Clapham PJ, Ford JKB, Gabriele CM, LeDuc R, Mattila D, RojasBracho L, et al. 2008. SPLASH: Structure of Populations, Levels of Abundance and Status of Humpback Whales in the North Pacific. Olympia, WA: Cascadia Research.

 <sup>&</sup>lt;sup>54</sup> Bettridge S, Baker CS, Barlow J, Clapham PJ, Ford M, Gouveia D, Mattila DK, Pace III RM, Rosel PE, Silber GK, et al. 2015. Status Review of the Humpback Whale (*Megaptera novaeangliae*) under the Endangered Species Act (NOAA Technical Memorandum NMFS-SWFSC-540). La Jolla, CA: Southwest Fisheries Science Center.
 <sup>55</sup> Derville S, Barlow D, Hayslip C, Torres L. 2022. Seasonal, annual, and decadal distribution of three rorqual whale species relative to dynamic ocean conditions off Oregon, USA. Frontiers in Marine Science. 9:868566.
 <sup>56</sup> Calambokidis J, Barlow J. 2020. Updated abundance estimates for blue and humpback whales along the U.S. West Coast using data through 2018. NOAA Technical Memorandum NMFS-SWFSC-634.

April 2021,<sup>57</sup> encompassing much of the West Coast of the U.S. Both the endangered Central America DPS and threatened Mexico DPS forage in relatively high densities off Oregon from May through November, and their critical habitat overlaps with the Coos Bay and Brookings WEAs (Figure 18). However, feeding areas for humpbacks are generally broadly distributed and range widely in terms of latitude, and the whales are usually over the continental shelf in shallow (~10 m) to moderate depths (~50–200 m) and cooler waters. The WEAs occur in water depths between 567 and 1,531 meters and do not overlap with the humpback whale core feeding areas. Updated, but yet unpublished, BIAs show that the parent humpback whale BIA overlaps with both Oregon WEAs, while the child/core BIA overlaps only with the southeastern side of the Brookings WEA (Figure 19).

Gray whales are commonly found in the North Pacific, migrating south to calve in Baja California in the winter, and then migrating north to Alaska to feed in the summer. Genetic studies indicate there are distinct Eastern North Pacific (ENP) and Western North Pacific (WNP) population stocks. The ENP stock has recovered from whaling exploitation and was delisted under the ESA in 1994. The WNP stock is listed under the ESA as endangered and there has been no critical habitat designated for this stock. Recent data has indicated that a small group of gray whales, known as the Pacific Coast Feeding Group (PCFG) generally winter in the lagoons of Baja California and spend the summer and fall foraging along the northwest Pacific Coast of the United States and Canada, extending primarily between northern California and northern British Columbia (41°–52° N, excluding the Puget Sound region). The migratory and feeding BIAs occur in coastal waters of the Oregon coast and do not overlap with the Oregon WEAs (Figure 19).

Steller sea lions are present year-round, hauling out on offshore islands and along the coast in southern Oregon and foraging in the coastal and shelf habitats nearby. <sup>62</sup> The Eastern DPS of Steller sea lions was delisted in 2013 but is still being monitored to ensure its continued recovery. Pyramid Rock at Rogue Reef and Long Brown Rock and Seal Rock at Orford Reef are designated critical habitat for this population (50 C.F.R. 226.202) and includes an aquatic zone extending 3,000 feet (0.9 km) seaward from the baseline of the rookery. Increased ocean noise, ship traffic, and possible disruption to prey resources may result in prolonged disruption to Steller sea lion critical life history activities. These major rookeries occur between the WEAs, but the WEAs do not overlap with critical habitat (Figure 18).

<sup>-</sup>

<sup>&</sup>lt;sup>57</sup> NMFS. 2021. Endangered and threatened wildlife and plants: designating critical habitat for the Central America, Mexico, and Western North Pacific distinct population segments of humpback whales. Federal Register. 86(21082):21082-21157.

<sup>&</sup>lt;sup>58</sup> Muto MM, Helker VT, Delean B, Young N, Freed J, Angliss R, Friday N, Boveng P, Breiwick J, Brost B. 2021. Alaska marine mammal stock assessments, 2020. U.S. Department of Commerce, NOAA. 398 p. Report No.: NMFSAFSC-421.

<sup>&</sup>lt;sup>59</sup> Swartz SL, Taylor BL, Rugh DJ. 2006. Gray whale, *Eschrichtius robustus*, population and stock identity. Mammal Review, 36(1), 66–84.

<sup>&</sup>lt;sup>60</sup> Muto MM, Helker VT, Delean B, Young N, Freed J, Angliss R, Friday N, Boveng P, Breiwick J, Brost B. 2021. Alaska marine mammal stock assessments, 2020. U.S. Department of Commerce, NOAA. 398 p. Report No.: NMFSAFSC-421.

<sup>&</sup>lt;sup>61</sup> Calambokidis J, Steiger GH, Curtice C, Harrison J, Ferguson MC, Becker E, DeAngelis M, Van Parijs SM. 2015. Biologically Important Areas for selected cetaceans within U.S. waters – West Coast region. Aquatic Mammals. 41(1):39-53. doi:10.1578/am.41.1.2015.39.

<sup>62</sup> https://geo.maps.arcgis.com/home/item.html?id=b6799b1342db4ca68466d3b213420ede

When the ESA was enacted in 1973, the leatherback sea turtle was listed as endangered, wherever found (50 C.F.R. 17.11). Leatherback sea turtles have the most extensive range of any living reptile and have been reported globally throughout the oceans of the world. There are two distinct populations in the Pacific; the West Pacific population of leatherbacks has declined more than 80% and the East Pacific population of leatherbacks by more than 97%. They face significant threats from bycatch in fisheries (entanglement and/or hooking), direct harvest of both eggs and turtles, coastal development, and the effects of climate change (habitat loss due to sea level rise, alteration of hatchling sex ratios, and decreased nest success). Additional threats include vessel strikes, ingestion of plastics, and entanglement in marine debris, including lost or discarded fishing gear. <sup>64</sup>

Migratory routes of leatherbacks are not entirely known. However, turtles tagged after nesting in July at Jamursba-Medi, Indonesia, arrived in waters off California and Oregon during July—August coincident with the development of seasonal aggregations of jellyfish. Other studies similarly have documented leatherback sightings along the Pacific Coast of North America during the summer and fall months, when large aggregations of jellyfish form. NMFS published a final rule designating critical habitat for leatherback sea turtles in 2012. This critical habitat contains the observed and likely suitable feeding habitat for leatherback sea turtles and stretches along the California coast from Point Arena to Point Arguello east of the 3,000-meter depth contour; and 25,004 mi² (64,760 km²) stretching from Cape Flattery, Washington to Cape Blanco, Oregon east of the 2,000-m depth contour. The Oregon Coos Bay WEA overlaps with a small portion of critical habitat (feeding) for leatherback sea turtles, however, this area has few recorded sightings of leatherback sea turtle occurrence.

BOEM is collaborating with researchers to conduct studies to inform current and future assessments and mitigations, if a COP is received, including a) the development of a 3-D simulator to assess entanglement risk to whales, dolphins, and leatherback sea turtles, b) collecting passive acoustic soundscape and biological baseline data, c) digital aerial surveys to identify species distribution, d) vessel-based line transect surveys to collect acoustic and visual data on marine mammal and avian species, e) collation of existing movement data derived from telemetry tagging for whale species, and f) aerial surveys for marine wildlife, with a focus on leatherback sea turtle detection and vessel-based satellite tagging. In addition, to accurately evaluate and validate the potential impacts on these above-mentioned populations, it will be essential to continue to monitor these populations and oceanographic processes if the development of offshore wind in the WEAs progresses. BOEM will continue to fund monitoring studies via the Environmental Studies Program and monitoring is expected to be required and/or supported by lessees, as a condition of plan approval, to accurately evaluate the impacts on these populations and inform future decision-making.

<sup>&</sup>lt;sup>63</sup> NMFS, USFWS. 2020. Endangered Species Act status review of the leatherback turtle (*Dermochelys coriacea*). Silver Springs, MD: Department of Commerce. 396 p.

 <sup>&</sup>lt;sup>64</sup> Benson SR, Fahy C, Lauritsen AM, Possardt E, Seminoff J, Tiwari M, Dutton P, Kelly IK, Martin S, Schroeder B, et al. 2021. Species in the spotlight, priority actions 2021-2025, Pacific leatherback turtle. National Marine Fisheries Service. Silver Spring. https://media.fisheries.noaa.gov/2021-04/SIS-Action-Plan-2021-leatherback-FINAL-508.pdf
 <sup>65</sup> NMFS. 2012. Endangered and threatened wildlife and plants: final rule to revise the critical habitat designation for the endangered leatherback sea turtle. Federal Register. 77(4170):4170-4201.

<sup>&</sup>lt;sup>66</sup> NMFS, USFWS. 2020. Endangered Species Act status review of the leatherback turtle (*Dermochelys coriacea*). Silver Springs, MD: Department of Commerce. 396 p.

BOEM acknowledges the potential for marine mammal and sea turtle impacts during project construction and operation including the risk of vessel strike, entanglement, noise disturbance, and displacement. However, BOEM believes that through the Area ID process, significant efforts have been made to avoid as much overlap with critical habitat and BIAs as possible. The resultant Coos Bay and Brookings WEAs warrant further consideration while BOEM is conducting studies and processing data, which will provide a deeper understanding of marine mammal and leatherback sea turtle habitat use within and outside of the Oregon WEAs. Based on this information, and the information we have evaluated from public comments, BOEM has determined that impacts to marine mammals and leatherback sea turtles from the construction and operation of potential offshore wind facilities will be more accurately addressed, and appropriate mitigations identified, when, as required in 30 C.F.R. 585, project details and site-specific data and information are available at the COP review stage. This period of analysis will also include consultation with NMFS on any potential impacts to marine mammal and sea turtle species that are listed as threatened or endangered under the ESA.

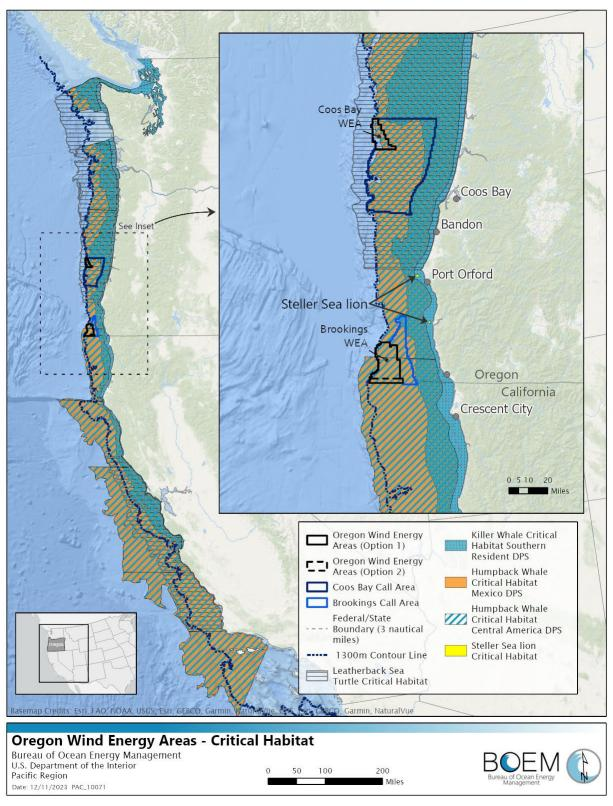


Figure 18: Coos Bay and Brookings WEA Options Overlayed with Critical Habitat for Leatherback Sea Turtle, Steller Sea Lion, Humpback Whale, and South Resident Killer Whale

Source: NOAA

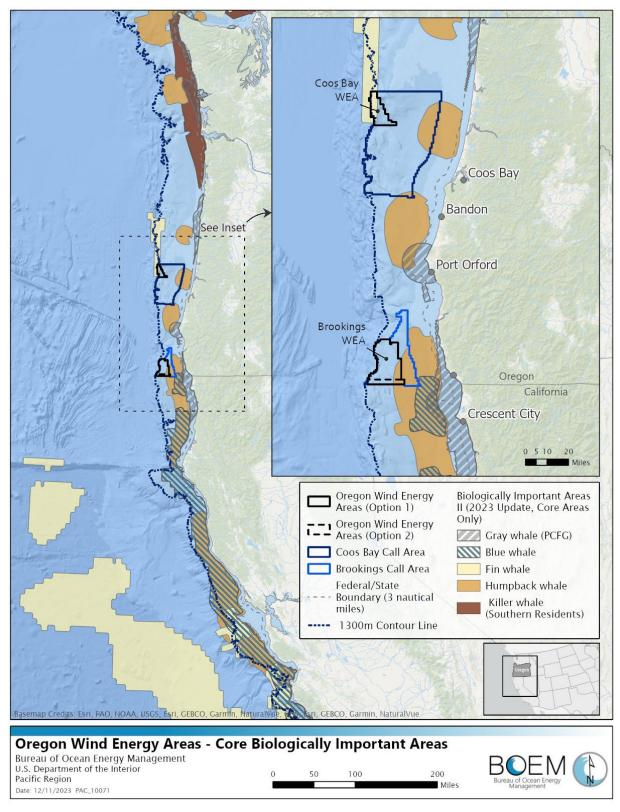


Figure 19: Coos Bay and Brookings WEA Options Overlayed with Marine Mammal Core Biologically Important Areas (BIAs)

Source: NOAA

## 7. Avian Species

BOEM understands that seabirds and avian species in and around the WEAs are an important component of a healthy ecosystem and environment. BOEM acknowledges the potential for avian impacts during project construction and operation, including the risk of collision, displacement, and attraction from lights and structures. However, the purpose of the Area ID stage is to identify the most suitable areas for further consideration of offshore wind, not to authorize construction at these areas. Approximately 34 species occur in moderate to high relative densities inshore of the Coos Bay and Brookings WEAs, and these areas of relatively high density were largely avoided by designating the Draft and Final WEAs further offshore (Figure 20). BOEM believes that the Coos Bay and Brookings WEAs warrant further consideration while BOEM is conducting studies and processing data that would be valuable to gain a deeper understanding of birds and bats within the vicinity.

BOEM conducted analysis on our data synthesis and modeling efforts to date, and other sources of information, on seabird distribution in the area and found at least 60 seabird species are regularly present offshore southern Oregon. At least 17 species occur in the WEAs at relatively moderate to high densities (primarily phalaropes, jaegers, gulls, albatrosses, storm-petrels, and shearwaters). In contrast, approximately 34 species occur in relatively moderate to high densities inshore of the WEAs (primarily scoters, grebes, alcids, gulls, terns, loons, cormorants, pelicans), and approximately 17 species occur in relatively moderate to high densities farther offshore of the WEAs (primarily skuas, terns, albatrosses, storm-petrels, petrels). Several of the inshore and offshore species are likely to occur in lower relative densities within the Coos Bay and Brookings WEAs.

Some of these species that are rare in the vicinity of the WEAs are listed as endangered or threatened under the ESA, including the Short-tailed Albatross (*Phoebastria albatrus*), Hawaiian Petrel (*Pterodroma sandwichensis*), and Marbled Murrelet (*Brachyramphus marmoratus*). In addition, the federally threatened Western Snowy Plover (*Charadrius nivosus nivosus*) occurs on beaches along the southern Oregon coast but is not likely to occur in the WEAs.

The Short-tailed Albatross is federally listed as endangered and also listed as endangered by the State of Oregon. As of 2020, 84% of the known breeding population uses a single colony, Tsubamezaki, on Torishima Island off Japan. The remaining population nests on other islands surrounding Japan, primarily the Senkaku Islands, and a single pair nested on Midway Atoll from 2008 to 2015. During the non-breeding season, the Short-tailed Albatross regularly ranges along the Pacific Rim from southern Japan to the Gulf of Alaska, primarily along continental shelf margins. The Short-tailed Albatross occurs rare to casual but is increasing offshore from British Columbia to southern California. Most findings of individuals off Oregon in recent years have been during the fall and early winter with a few recorded in late winter, early spring, and summer. The global population of Short-tailed Albatross is currently estimated to be 7,365 birds. There have been 20 recorded instances of the species off Oregon since 1961 with 16

<sup>&</sup>lt;sup>67</sup> Oregon Bird Records Committee. 2023. The Records of the Oregon Bird Records Committee, September 2023. https://oregonbirding.org/wp-content/uploads/2023/09/recordssept2023a.pdf.

<sup>&</sup>lt;sup>68</sup> USFWS. 2020. Short-tailed Albatross 5-year review: summary and evaluation. Anchorage, AK: Anchorage Fish and Wildlife Field Office. https://ecos.fws.gov/docs/tess/species\_nonpublish/3003.pdf.

records since 2000; 8 of these are off the Douglas, Coos, and Curry Counties coast. <sup>69</sup> Based on satellite tracking of 99 individuals between 2002 and 2012, juveniles generally range in shallower, nearer-to-shore waters than adults (e.g., less than 200 m (656 ft) depth) and are more likely than adults to occur off the West Coast of the U.S. and Canada. 70,71,72,73,74,75 The rarity of this species off the Oregon coast indicates that the Short-tailed Albatross is highly unlikely to be in the WEAs; its presence is anticipated to be limited to occasional occurrences even as the population continues to grow.

The Hawaiian Petrel is federally listed as endangered. The species breeds on larger islands in the Hawaiian chain where they nest in burrows on vegetated cliffs, volcanic slopes, and lava flows. The global population is comprised of approximately 52,186 individuals. <sup>76,77</sup> The species has been recorded off Oregon from April to August with most records occurring during July<sup>78</sup>. The first of Oregon's 14 accepted records occurred in July 2013. Records of Hawaiian Petrels have increased such that they are no longer a review species for the Oregon Bird Records Committee. This species is typically encountered offshore in deep water, but occasionally individuals are observed over the continental shelf break. With the rarity of the Hawaiian Petrel off the Oregon coast, the presence of this species in the WEAs would likely be limited to rare occurrences.

The Marbled Murrelet is federally listed as threatened within the states of Washington, Oregon, and California and it is also listed as endangered by the State of Oregon. The Marbled Murrelet is a small seabird that spends most of its life in the nearshore marine environment, but nests and roosts inland in low-elevation old-growth forests, or other forests with remnant large trees. Critical habitat for the species was designated in 1996<sup>79</sup> and was later revised in a final rule published in 2011. 80 No marine areas were designated as critical habitat. The population of Marbled Murrelets in the vicinity of the WEAs (from Shelter Cove, California, north to Coos

<sup>&</sup>lt;sup>69</sup> Oregon Birds Records Committee. 2023. https://oregonbirding.org/oregon-bird-records-committee/.

<sup>&</sup>lt;sup>70</sup> Suryan RM, Sato F, Balogh GR, Hyrenbach KD, Sievert PR, Ozaki K. 2006. Foraging destinations and marine habitat use of short-tailed albatrosses; a multi-scale approach using first-passage time analysis. Deep Sea Research Part II: Topical Studies in Oceanography. 53(3-4):370-386.

<sup>&</sup>lt;sup>71</sup> Suryan RM, Dietrich KS, Melvin EF, Balogh GR, Sato F, Ozaki K. 2007. Migratory routes of short-tailed albatrosses: Use of exclusive economic zones of North Pacific Rim countries and spatial overlap with commercial fisheries in Alaska. Biological Conservation. 137(3):450-460.

<sup>&</sup>lt;sup>72</sup> Survan RM, Anderson DJ, Shaffer SA, et al. 2008. Wind, waves, and wing loading: morphological specialization may limit range expansion of endangered albatrosses. PLoS One. 3(12):e4016.

<sup>&</sup>lt;sup>73</sup> Survan RM, Fischer KN. 2010. Stable isotope analysis and satellite tracking reveal interspecific resource partitioning of nonbreeding albatrosses off Alaska. Canadian Journal of Zoology. 88(3):299-305.

74 Deguchi T, Jacobs J, Harada T, et al. 2012. Translocation and hand-rearing techniques for establishing a colony of

threatened albatross. Bird Conservation International. 22(1):66-81.

<sup>&</sup>lt;sup>75</sup> USFWS, 2014. Short-tailed Albatross 5-year Review: Summary and Evaluation. Anchorage, AK: Anchorage Fish and Wildlife Field Office. http://ecos.fws.gov/docs/five\_year\_review/doc4445.pdf.

<sup>&</sup>lt;sup>76</sup> Joyce TJ. 2013. Abundance estimates of the Hawaiian Petrel (*Pterodroma sandwichensis*) and Newell's Shearwater (Puffinus newelli) based on data collected at sea, 1998-2011.

<sup>&</sup>lt;sup>77</sup> USFWS. 2017. Hawaiian Petrel 5-year Review. Honolulu, HI.

<sup>&</sup>lt;sup>78</sup> Oregon Bird Records Committee. 2023. The Records of the Oregon Bird Records Committee, September 2023. https://oregonbirding.org/wp-content/uploads/2023/09/recordssept2023a.pdf.

<sup>&</sup>lt;sup>79</sup> USFWS. 1996. Endangered and threatened wildlife and plants; final designation of critical habitat for the Marbled Murrelet. Federal Register. 61(26256):26256-26320.

<sup>&</sup>lt;sup>80</sup> USFWS. 2011. Endangered and threatened wildlife and plants; revised critical habitat for the Marbled Murrelet. Federal Register. 76(61599):61599-61621.

Bay, Oregon) was approximately 8,574 in 2017.81

At-sea abundance of Marbled Murrelets has been strongly correlated with proximity to inland areas containing contiguous old-growth forest with suitable nesting habitat. Peak densities of Marbled Murrelets in northern California and southern Oregon occur within 1 mile of shore, and they are rare but consistently present beyond 2.5 miles from shore. 82,83 After the breeding season, some birds disperse and are less concentrated in nearshore coastal waters. There is some evidence that they occur farther offshore over the continental shelf during the non-breeding season, 84 thus, it is possible that they are more likely to occur in the WEAs from fall through spring.

The Pacific Coast population of the Western Snowy Plover is federally listed as threatened and is also listed as threatened by the State of Oregon. The Pacific Coast population of the Western Snowy Plover breeds on the Pacific Coast from southern Washington to southern Baja California, Mexico. The bird is found on beaches, open mudflats, salt pans and alkaline flats, and sandy margins of rivers, lakes, and ponds. The breeding season extends from early March to late September, with birds at more southerly locations beginning to nest earlier in the season than birds at more northerly locations. There are nine designated critical habitat units for the Western Snowy Plover in Oregon; four of which occur in Coos and Curry Counties. There were an estimated 162 resident adult Western Snowy Plovers in Oregon at eight breeding sites along the coast from Florence south in 2006.

In winter, the Western Snowy Plover is found on many of the beaches used for nesting as well as on beaches where they do not nest, in man-made salt ponds, and on estuarine sand and mud flats. The winter range is somewhat broader and may extend to Central America. <sup>88</sup> The majority of birds along the Pacific Coast winter south of Bodega Bay, California; <sup>89</sup> however, 2–3% of the population winters in Oregon. <sup>90</sup> This bird may be found wintering at any beach with suitable

\_

<sup>&</sup>lt;sup>81</sup> McIver W, Baldwin J, Lance M, Pearson S, Strong C, Johnson N, Lynch D, Raphael M, Young R, Lorenz T. 2019. Marbled Murrelet effectiveness monitoring, Northwest Forest Plan: 2018 summary report.

<sup>&</sup>lt;sup>82</sup> Hébert PN, Golightly RT. 2008. At-sea distribution and movements of nesting and non-nesting marbled murrelets *Brachyramphus marmoratus* in northern California. Marine Ornithology. 36:99-105.

<sup>&</sup>lt;sup>83</sup> Falxa GA, Raphael MG, Strong C, Baldwin J, Lance M, Lynch D, Pearson SF, Young RD. 2016. Status and trend of marbled murrelet populations in the northwest forest plan area. Pages 1–36 in G. A. Falxa and M. G. Raphael, technical coordinators, Northwest Forest Plan—The First 20 Years (1994–2013): Status and Trend of Marbled Murrelet Populations and Nesting Habitat. General Technical Report PNW-GTR-933. USDA, Forest Service, Pacific Northwest Research Station, Portland, Oregon.

<sup>&</sup>lt;sup>84</sup> Hébert PN, Golightly RT. 2008. At-sea distribution and movements of nesting and non-nesting marbled murrelets *Brachyramphus marmoratus* in northern California. Marine Ornithology. 36:99-105.

<sup>&</sup>lt;sup>85</sup> USFWS. 1999. Endangered and threatened wildlife and plants; designation of critical habitat for the Pacific Coast population of the Western Snowy Plover. Federal Register. 64(68508):68508-68544.

<sup>&</sup>lt;sup>86</sup> USFWS. 2012. Endangered and threatened wildlife and plants; revised designation of critical habitat for the Pacific coast population of the Western Snowy Plover. Federal Register. 77(36728):36728-36869.

<sup>&</sup>lt;sup>87</sup> Lauten DJ, Castelein KA, Weston S, Eucken K, Gaines EP. 2006. The distribution and reproductive success of the Western Snowy Plover along the Oregon coast-2006. Unpublished report for the Oregon Department of Fish and Wildlife – Nongame Program, Portland, the Coos Bay District Bureau of Land Management, Coos Bay, and the Dunes Recreational Area, Reedsport.

<sup>&</sup>lt;sup>88</sup> Page G, Warriner J, Warriner J, Paton P. 1995. Snowy Plover. The Birds of North America. (154):1-23.

<sup>&</sup>lt;sup>89</sup> Page G, Bidstrup F, Ramer R, Stenzel L. 1986. Distribution of wintering Snowy Plovers in California and adjacent states. Western Birds. 17(4):145-170.

<sup>&</sup>lt;sup>90</sup> USFWS, unpublished data.

habitat along the Oregon coast, including several locations in the vicinity of the WEAs. Western Snowy Plovers were reported during winter surveys of beaches in Coos and Curry Counties between 1991–2009. 91

Additional species of concern that BOEM received comments about include the Tufted Puffin (*Fratercula cirrhata*) and Leach's Storm-Petrel (*Hydrobates leucorhous*). The Tufted Puffin is a bird of conservation concern and an Oregon sensitive species. Tufted Puffins nest along the Oregon coast where soil-covered islands are present. All Tufted Puffins in Oregon nest within the Oregon Coast National Wildlife Refuge (NWR) complex, which includes Three Arches and Oregon Islands NWRs. A survey for Tufted Puffins at Three Arch Rocks in July 2019 documented 220 birds (compared to only 16 birds during a 2008 survey), while monitoring for Tufted Puffins at Haystack Rock at Cannon Beach for the past 10 years estimates the population there at 120 birds. <sup>92</sup> No nesting habitat is available from Coos Bay to north of Florence. <sup>93</sup> During the non-breeding season, Tufted Puffins disperse offshore where they often forage far past the continental slope, and a portion of the Oregon population may move south as numbers in California increase in the winter. <sup>94</sup>

Leach's Storm-Petrels are the smallest and most pelagic of Oregon's breeding seabirds and they fly the farthest offshore of any of Oregon's breeding seabirds to feed. 95 They spend the non-breeding season in the subtropical and equatorial Pacific. They are rarely seen from land or close to shore and come into their nesting burrows at night. This species nests on approximately 15 offshore islands within the Oregon Islands NWRs. Seven Islands in Curry County account for the bulk of the population. They feed in warmer waters of the continental shelf edge and slope, so they fly greater than 50 miles offshore each day. During the time they are present offshore Oregon, they are more common in waters more than 2,000 meters deep, but during the breeding season they forage in shallower waters closer to shore.

Avian species-related comments received from the Call focused primarily on concerns related to potential impacts to avian species from the construction and operation of a wind energy project within the WEAs and on a cumulative scale. Several Tribes, the National Wildlife Federation, National Audubon Society, and Mass Audubon expressed concerns about bird mortality via turbine collision or habitat destruction or displacement. They noted further studies on pelagic tubenose birds and collision vulnerability should occur. Surfrider warned avian impacts could reduce tourism and harm local economies. These types of impacts will be evaluated during environmental review of COPs, and BOEM is also considering further scientific initiatives, as described below, to enhance understanding of potential avian impacts from project construction and operation.

<sup>&</sup>lt;sup>91</sup> USFWS. 2009. Unpublished data from winter and breeding window Snowy Plover surveys. Available: USFWS. Newport, OR.

<sup>&</sup>lt;sup>92</sup> Stephensen SW. 2019. Personal communication between S. Stephensen (USFWS) and C. Yeargan (USFWS) on August 19, 2019, regarding Tufted Puffin abundance in Oregon.

<sup>&</sup>lt;sup>93</sup> Marshall DB, Hunter MG, Contreras AL. 2006. Birds of Oregon: A General Reference. Oregon State University Press, Corvallis, OR. 768 pp.

 <sup>&</sup>lt;sup>94</sup> Briggs KT, Varoujean DH, Williams WW, Ford RG, Bonnell M, Casey J. 1992. Seabirds of the Oregon and Washington OCS, 1989-1990. Chapter III. Oregon and Washington Marine Mammal and Seabird Surveys Final Report to the Pacific OCS Region, Minerals Management Service, US Dept of the Interior, Los Angeles, CA.
 <sup>95</sup> Marshall DB, Hunter MG, Contreras AL. 2006. Birds of Oregon: A General Reference. Oregon State University Press, Corvallis, OR. 768 pp.

BOEM also received comments concerning bird species such as Short-tailed Albatross, Leach's Storm-Petrel, Marbled Murrelets, and Tufted Puffins foraging on the continental shelf and in the WEAs. It was especially noted there are potential impacts from artificial light on Leach's Storm-Petrels foraging in the Brookings WEA. For Leach's Storm-Petrel, some Oregon conservation groups recommend BOEM establish a satellite tagging study to determine movement within the Brookings WEA. Commenters, such as the Audubon Society, ODFW, and the U.S. Fish and Wildlife Service (USFWS) also recommend tagging studies for Short-tailed Albatross and including this data in spatial suitability models due to potential clusters of foraging birds in both WEAs. The Pacific Seabird Group recommends that BOEM plan for standardized before-after control impact or before-after gradient studies to detect changes in seabird distribution and abundance at the WEAs.

There were also comments recommending that BOEM give full consideration to ESA-listed species and other species of concern that may be at risk to collisions with turbines and/or onshore cable routing, such as Short-tailed Albatross, Western Snowy Plovers, and Marbled Murrelets. For Marbled Murrelets, it was also noted by Oregon conservation groups that these birds are vulnerable to ship disturbance, which may increase due to offshore wind activity, and so studies on fall and winter distribution should be completed in the WEAs. It was also recommended that BOEM evaluate the potential impacts on trans-Pacific migratory birds as part of offshore wind energy planning. Several commenters were concerned that baseline data on seabird populations in the WEAs was not at sufficient resolution to design efficient and effective development and mitigation plans to minimize negative impacts on seabirds. Commenters, such as ODFW, suggested completing further studies of bird distribution at-shore and onshore to inform delineation of WEAs.

BOEM is collaborating with a variety of partners on several seabird and bat studies including: 1) synthesizing telemetry data on a number of seabird species in the California Current System, including shearwaters; 2) conducting a systematic study of offshore acoustic bat activity along and offshore the Pacific Coast to determine the temporal and spatial distribution of bats, which will help BOEM evaluate the effects of proposed offshore wind energy development on them; 3) tracking southbound Black Brant migration from their breeding grounds in Alaska and northbound migration from wintering areas in California to determine if their migratory movements overlap with Call Areas off the Pacific Coast; 4) Conducting multi-species and multi-scale quantifications of at-sea habitat utilization and ranging behaviors for breeding and non-breeding seabirds off the Oregon coast; 5) processing, archiving, and analyzing USFWS's long-term seabird colony dataset for Oregon and Washington to establish population trends and distributions of nesting seabirds; and 6) establishing a Motus network in the Southern California Bight to develop offshore tracking methodologies for bats and small vulnerable seabirds. If the latter effort is successful, networked Very High Frequency tracking could be scaled up to include other areas along the Pacific Coast including the Oregon coast.

In addition, a potential lessee would conduct site-specific avian surveys to describe the key species and habitat that may be affected by the proposed construction and operations prior to approval of any construction. BOEM will consult with the USFWS on potential effects to ESA-listed species through Section 7 of the ESA and will also coordinate with them and other agencies and avian stakeholders on potential effects to other species of concern. Further, it is worth noting that many avian and bat mitigation measures and best management practices have

been successfully employed across the offshore wind industry and incorporated into plan approvals.

BOEM acknowledges the potential for avian impacts during project construction and operation including the risk of collision, displacement, and attraction from lights and structures. However, BOEM believes that the Coos Bay and Brookings WEAs warrant further consideration while BOEM is conducting studies and processing data that would be valuable to a deeper understanding of birds and bats within the vicinity. Based on this information, and the information we have evaluated from public comments, BOEM has determined that impacts to seabirds and bats could be addressed on a site-specific basis at the COP review stage as BOEM continues to study bird populations and behaviors in southern Oregon.

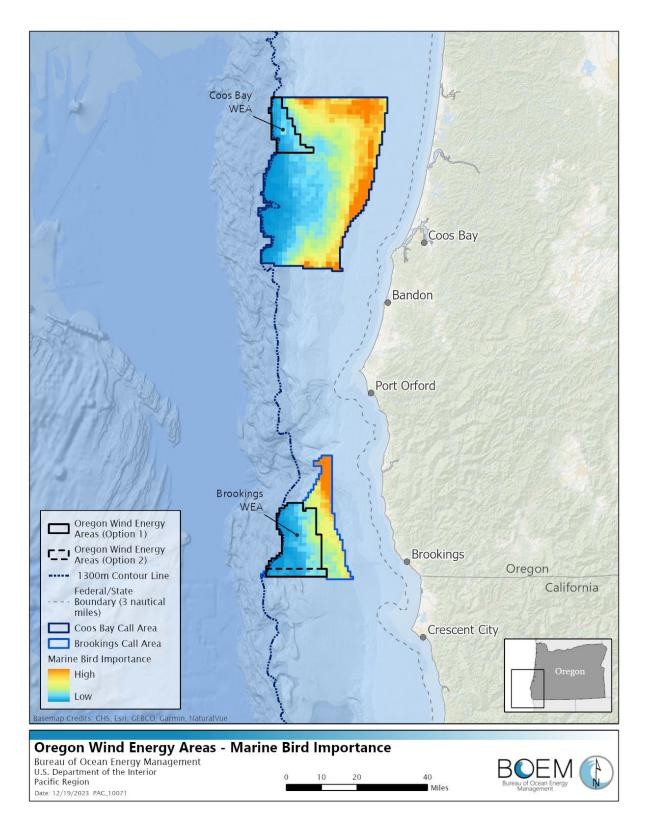


Figure 20: Map depicting marine bird importance relative to the Oregon Call and WEA Options Source: NCCOS, BOEM, USGS (2022)

## 8. Scientific Surveys

Scientific surveys are conducted along the West Coast by universities, governmental, and non-governmental agencies. NOAA conducts many long-term scientific surveys and studies offshore Oregon, some of which are in collaboration with the Canadian government. NMFS provided data layers to support the suitability modeling process and provided information in its written comments to BOEM in response to the Call and Draft WEAs, which further explained the location and importance of scientific surveys (Figure 1). NMFS indicated that it performs 8–12 large-scale scientific surveys annually in areas that include both WEAs to monitor and assess the populations of fishery and marine mammal stocks, threatened and endangered species, and their habitats in the California Current Large Marine Ecosystem. NMFS, PFMC, the Makah Tribe, and ODFW are concerned that offshore wind development could impact these surveys, which in turn could affect stock assessments and other data including climate and ocean change. PFMC notes if NOAA surveys are negatively impacted, data uncertainty could increase, thereby reducing management effectiveness and confidence. This could result in a more conservative approach to fisheries management, which could lead to reduced harvest potential and potential economic impacts.

NMFS offered to establish a West Coast Regional Federal Survey Mitigation Program to provide certainty to offshore wind developers, NMFS, and public stakeholders who rely on these surveys. NMFS has suggested two strategies to avoid or minimize impacts to surveys in the Draft WEAs. These two strategies include (1) establishing a 4 nm wide east-west sampling corridor spaced every 10 nm of latitude and (2) in-situ monitoring. In response to the Call, NMFS requested these two sampling corridors be located at 43°20' N, 43°30' N, 43°40' N, and 43°50' N in the Coos Bay Call Area, and 42°00' N and 42°10' N in the Brookings Call Area. The corridors would allow the continued operation of West Coast Groundfish Bottom Trawl and the Joint U.S.-Canada Acoustic Survey for Pacific Hake surveys specifically. NMFS explicitly identified the southern portion of the Brookings Draft WEA as an area warranting additional consideration for removal from the WEA because it includes both an east-west long-term survey corridor and discreet sampling stations (Figure 21). NMFS uses the information from these surveys to monitor ocean health and the status of the California Current, inform management of protected species, and provide information on Tribal, recreational, and commercial fisheries, including salmon stocks. This input from NMFS, as well as concerns expressed by the Makah Tribe, were major factors influencing BOEM's recommendation to modify the southern boundary of the Brookings WEA with removal of the bottom three aliquot rows of the Draft WEA (Figure 1).

BOEM considered feasibility of the NMFS-requested 4 nm east-west sampling corridors centered at 10 nm intervals. Implementation of the corridors would make offshore wind development untenable in both WEAs because it results in discontinuous areas too small to support commercial scale projects and reduces the total area available by 40%. In addition to the recommendation to remove the southern area of the Brooking Draft WEA, BOEM is committed to continuing discussions with NMFS and partners to identify ways to minimize impacts to NMFS scientific surveys, or other mitigation strategies.

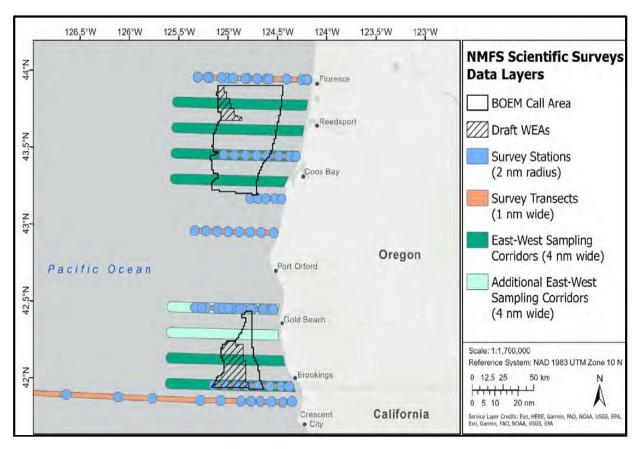


Figure 21: Map of scientific survey sampling corridors identified in the NOAA comment letter Source: NOAA comment letter (BOEM-2023-0033-0508)

#### Additional Considerations

Other potential factors reviewed during the Area ID process are briefly described below.

#### a. Visual Impacts

Scenic enjoyment is one of the primary recreational activities that visitors engage in at Oregon's coastal beaches. <sup>96</sup> Tribal Nations whose ancestral lands encompass the viewshed near the proposed WEAs have expressed concerns that offshore wind development may adversely impact cultural and spiritual practices. They emphasized how coastal viewsheds are integral to their cultural practices and traditional way of life.

In response to several comments received for the 2022 Call and requests from the Coquille Indian Tribe, CTCLUSI, the Oregon Parks and Recreation Department (OPRD), and the DLCD, BOEM funded visual simulations of hypothetical offshore wind turbines located within the Draft WEAs from six key observation points (KOPs) on the Oregon coast. <sup>97</sup> Selections of the locations of the six KOPs were based on input from Oregon Tribes, Oregon Department of State Lands

06

<sup>&</sup>lt;sup>96</sup> Bergerson, T. 2018. 2017 Oregon Resident Outdoor Recreation Survey. 2018-2022 Oregon Statewide Comprehensive Outdoor Recreation Plan Supporting Documentation. Oregon Parks and Recreation Department.

<sup>&</sup>lt;sup>97</sup> Oregon Offshore Wind Visual Simulation | Bureau of Ocean Energy Management (boem.gov)

(DSL), Oregon's DLCD, and the OPRD. Results of the visual simulations were shared with the Coquille Indian Tribe and CTCLUSI in August 2023. CTCLUSI commented on the Key Observation Point study stating that it demonstrates significant impacts to the viewshed from areas that hold cultural and ceremonial value to the Tribe. CTCLUSI requested that these areas be excluded from the WEAs, and that BOEM include a data layer in the Oregon suitability model to address potential visual impacts when determining suitability of its finalized WEAs or indicate to the Tribe in writing that visual impacts will be fully addressed in the finalization of any project. 98

Potential visual impacts and potential mitigation measures, such as paint colors and aircraft detection lighting systems, would be fully analyzed in coordination with Oregon Tribes and agency partners if a lease(s) is issued and a COP(s) is submitted. The nearest points of the Draft and Final WEAs are 3.3–18.4 miles farther offshore than the original Call Areas, further mitigating potential viewshed impacts. Visual impacts from offshore wind depend on project specifics, such as wind turbine number, size, spacing, and configuration.

## b. Coastal Upwelling

The California Current Ecosystem (CCE) is characterized by high primary productivity due to coastal winds that drive the upwelling of deep, cold, nutrient-rich waters to the surface. The productive upwelling areas off the coast of southern Oregon provide food for fish, marine mammals, and bird species, while also benefiting fishing communities.

The strong winds that generate this vertical mixing are also an ideal resource for renewable energy generation. BOEM recognizes the proximity of the two WEAs to the CCE off the Oregon coast. In this region, upwelling behavior changes seasonally, interannually (every few years), and decennial due to natural changes in wind strength and direction that occur on these timescales (e.g., El Niño and La Niña events, Pacific Decadal Oscillation). The WEAs were sited to avoid the more productive waters that drive the higher nearshore densities of birds, marine mammals, and fisheries (Figures 9, 10, 12, 14, 17, and 18).

BOEM received several comments from Tribes, industry, and government agencies that raised concerns about the impacts of offshore wind development on coastal upwelling, and specifically how potential changes in upwelling behavior could impact productivity and fisheries. The majority of comments that BOEM received encouraged further studies and analysis on how offshore wind development could affect upwelling before BOEM proceeds with the WEA planning process. Commenters expressed the need for modeling efforts tailored to Oregon's unique coastal oceanographic regime (comment from ODFW) that would evaluate impacts of offshore wind development on the timing, duration, strength, and location of upwelling processes (comment from the Makah Tribe) and would address impacts on productivity mainly focused on Heceta Bank (comment from PFMC), the hotspot region between 41-42°N (comment from NOAA NMFS), and areas adjacent to the WEAs that are used for operations related to hake/whiting fisheries (comment from PFMC).

To address existing information gaps, in 2023, BOEM funded NOAA to build a more informed

\_

<sup>98</sup> https://ctclusi.org/category/public-notices/.

ocean model configuration to simulate the impacts of offshore wind infrastructure on oceanographic conditions and build in biogeochemical processes (i.e., primary production) in the CCE. Analyses have started and are expected to be available prior to receiving potential plans. In addition, as described above, the Draft and recommended WEAs avoid Heceta Bank and the area used for operations related to hake/whiting fisheries, but additional review and information is required as part of plan approval and prior to the construction and operation of an offshore wind energy facility. BOEM understands the importance of the CCE to the region and will continue to consider additional studies and possible impacts to upwelling in our offshore wind authorization process.

#### c. General Public Sentiment and Other Comments

BOEM received comments in response to the 2022 Call and the recent RFC from individual members of the public expressing opposition to wind energy development offshore the Oregon coast. Many commenters self-identified as residents of Brookings, Gold Beach, Bandon, Coos Bay, and Curry County, Oregon. These and other individual commenters expressed concern that offshore wind development may negatively impact the scenery of the southwest coast of Oregon, harm wildlife, including marine life and birds and further pollute the ocean. Other commenters indicated that the addition of the offshore wind turbines would impact tourism and recreation economies due to the views being obstructed. Four County Board of Supervisors passed motions opposing offshore wind development in their counties, including Douglas, Clatsop, Coos, and Curry County. These counties represent approximately 35% of coastal Oregon residents and four of the seven coastal counties in Oregon.

Other commenters expressed opposition based on expected costs of development and maintenance of projects on electricity ratepayers once built. Further, commenters in opposition to offshore wind development discussed concerns related to the proposed locations for the wind development being close to the Southwestern Oregon Cascadian Fault lines and potential for earthquakes and tsunamis. Some commenters welcomed the opportunity to comment but stated that the comment period was not adequate when it comes to addressing local concerns and urged BOEM to continue outreach efforts with the local communities.

BOEM received some comments that would be better addressed later in BOEM's process, such as after leases are issued. For example, commenters recommended the need for a Programmatic Environmental Impact Statement (PEIS) or a cumulative analysis of the whole Region/Pacific coast. BOEM recognizes the benefits of a PEIS relative to its process. For example, BOEM has announced that it will analyze potential impacts of Federal offshore wind energy development activities on the five offshore wind lease areas off California's central and north coast. That PEIS will propose programmatic mitigation measures and analyze the potential impacts or reductions in impacts to the human and natural environment that could result from adopting those measures. The PEIS will allow for tiering to future potential project-specific environmental analyses for the COPs submitted for the five leases and will provide predictability and consistency to cooperating agencies, partners, and developers. BOEM's process to evaluate potential impacts in two stages prior to publication of the Final Sale Notice for leasing and at COP submittal - ensures details

-

<sup>&</sup>lt;sup>99</sup> Oregon Blue Book Almanac and Fact Book, Oregon Secretary of State, 2022. <a href="https://sos.oregon.gov/blue-book/Pages/local/county-population.aspx">https://sos.oregon.gov/blue-book/Pages/local/county-population.aspx</a>

specific to proposed actions are available for analysis of potential impacts. Both reviews include a cumulative effects evaluation of the natural and human environment including consideration, when appropriate, of issues such as fishing; oil and gas exploration and development; military activities; marine mineral extraction; and commercial, recreational, and military vessel traffic.

Some commenters asserted that there are certain areas with insufficient information, for example potential effects from electromagnetic frequencies (EMF), or on currents/upwellings, and Pacific fauna, and that it is better to wait for results of studies. Others questioned the efficacy and completeness of the suitability model used. The use of the relative suitability model plays an important role in BOEM's extensive process of engagement, information gathering and analysis to find the most suitable areas for leasing. The model is meant to show relative suitability - i.e., whether one area of the Outer Continental Shelf (OCS) is more or less suitable for potential leasing consideration compared to other areas in the vicinity based on available data. However, this is not the only way that BOEM considers information about habitats, protected species, and other natural resources. For example, during its review of a COP, BOEM will evaluate potential impacts of a proposed project on habitats or protected species and will consider appropriate mitigation measures. BOEM acknowledges that further consideration, and more analysis in the next steps of BOEM's process are necessary to determine if any potential impacts to resources in these areas may occur and if so, whether they could be avoided, minimized, or mitigated using data from BOEM-funded studies and additional information required to be submitted in future COPs. Throughout the leasing and plan approval process, BOEM will continue to amass information and refine its analyses.

There were also comments that ask BOEM to stop the process and start over. BOEM does not believe such a significant step is necessary. BOEM uses the best available science, and engagement with Tribal Nations, state and federal agencies, and stakeholder communities in identifying potential areas for leasing. BOEM identifies the areas that appear to be most suitable for wind energy development and working with Tribal governments, agencies, stakeholders, and ocean users, gathers data and conducts extensive engagement to ensure leasing of these potential areas pose the least environmental or other user conflict. As BOEM moves through the leasing process, areas are eliminated when available information or spatial data represent known or potential environmental and ocean space use conflicts that could constrain the siting of offshore wind facilities on the OCS. In the next steps of the BOEM process, BOEM will continue to analyze potential impacts to resources in the WEAs and consider appropriate avoidance, minimization, or mitigation measures.

BOEM appreciates the continued involvement of Tribal Nations. With regard to communications with Tribes, BOEM takes its Tribal trust responsibilities seriously and remains committed to collaborating and fostering working relationships with Tribes based on mutual respect and meaningful consultation. BOEM continues refining our engagement activities to ensure a comprehensive and transparent renewable energy leasing and planning process. For example, in response to several comments received on the 2022 Call and requests from the Coquille Indian Tribe, CTCLUSI, the Oregon Parks and Recreation Department (OPRD), and the DLCD, BOEM funded visual simulations of hypothetical offshore wind turbines located within the Draft WEAs from six key observation points (KOPs) on the Oregon coast. Also, BOEM is working with the Udall Foundation and interested Tribal Nations in developing Tribal cultural landscape

assessments to better understand areas and resources of importance. Additionally, BOEM is working to provide more opportunities for Tribes to engage in environmental reviews, inform our studies program, work with industry, and develop partnerships.

BOEM takes all concerns seriously and will continue to coordinate closely with the State of Oregon to meet its renewable energy planning goals and RPS standards in an inclusive, collaborative way that considers public concerns and viewpoints. It should be noted that some organizations, such as offshore wind companies, climate change groups, and labor unions generally support renewable energy development offshore Oregon. These organizations all strongly recommend further considering and minimizing impacts to other offshore resources as well as encourage deep engagement with stakeholders throughout BOEM's renewable energy authorization process. In addition, risks associated with the proximity to fault lines and probability of geohazards presence and/or activity such as earthquakes and tsunamis will continue to be evaluated thought the authorization process.

## VI. Final WEA Recommendations

BOEM's Final WEA recommendations are a result of balancing key existing interests, primarily those of military mission compatibility, the U.S. Coast Guard's PACPARS, coastal resources in Oregon, state renewable energy goals, and anticipated future uses based on the best available information. Areas offered for lease will be identified in a PSN, as discussed in Section III(D)). BOEM will consider, in its final leasing decision, the results of the NEPA analysis and associated consultations, as well as comments on the PSN, prior to issuance of an FSN. Additionally, BOEM maintains its flexibility to offer none or only a portion of the Final WEAs for lease.

BOEM acknowledges that, while conflicts may exist with other uses of the area, the Final WEAs appear to have less conflict than other potential areas that could support offshore wind energy development in Oregon. The recommended Final WEA options were delineated by balancing the several factors previously described in Section VI.

For the Final WEAs in Oregon, BOEM recommends Option 2 below which is to include the Coos Bay WEA with no modifications, and to adjust the boundary of the Brookings WEA by removing the most southerly three rows of aliquots. This adjustment to the Brookings WEA avoids the majority of a NMFS scientific survey corridor that includes fixed, long-term sampling stations and the Joint U.S.-Canada Integrated Ecosystem and Pacific Hake Acoustic Trawl Survey, which NMFS identifies as critical for state, Federal, and Tribal fisheries managers, and the PFMC to make forecasts enabling timely decisions on important management objectives including harvest and Pacific salmon recovery; avoids some potential sensitive seafloor habitat including an area of bamboo coral called the Brush Patch; and excludes a number of aliquots identified by NMFS and ODFW as likely to have the potential to be sensitive seafloor habitat. Alternatively, Option 1 would finalize the Draft WEAs with no modifications.

Option 1 - Inclusion of the Coos Bay WEA and Brookings WEA without modifications.

Option 2 - Inclusion of the Coos Bay WEA and Brookings WEA with modification. The modification is removal of the three southernmost rows of aliquots in the Brookings WEA

due to conflicts with NOAA scientific survey and sampling activities, and presence of sensitive seafloor habitat.

## VII. Recommendation

VIII. Director Concurrence

As a result of the comments received and as discussed above, BOEM has revised the Draft WEAs. BOEM's Camarillo Office recommends moving forward with Option 2 as the Final Wind Energy Areas for Oregon.

The Final WEAs total 195,012 acres and would support approximately 2.4 GW of energy production if fully developed. The Final WEAs represent approximately 17% of the 1,159,298-acre Call Areas.

While not all potential conflicts would be avoided in the Final WEAs, if the areas were to move forward in the leasing process, additional public comment through a proposed sale notice will help to inform final lease area boundaries and possible lease stipulations to further mitigate potential impacts from wind energy development.

Option 1	
Comments:	
Option 2	
Comments:	
Returned for further review	
Elizabeth Klein Director, Bureau of Ocean Energy Management	Date

**Appendix B: Oregon EA Invited Consulting Parties and Example Invitation Letter** 

Name	<u>Affiliation</u>	Contact Name
Advisory Council on Historic		Chris Koeppel, Christopher
Preservation	Federal	Daniel
		Deputy SHPO Christine
Oregon State Historic Preservation		Curran, Assistant Deputy
Office	State Government	Ian Johnson
Restore Oregon	Nonprofit	Nicole Possert
Coos History Museum and Maritime		
Collection	Museum	Heather Christenbury
Douglas County Museum and		
Umpqua River Lighthouse Museum	Museum	James Davis
Pacific Maritime Heritage Center	Museum	Susan Tissot
Curry Historical Society and		
Museum	Museum	
Columbia River Maritime Museum	Museum	Bruce Jones
City of Coos Bay	Local Government	Rishia Latta
City of Brookings	Local Government	Kelby McCrae
Oregon State Archives	State Government	Drew Matlovsky
Oregon Heritage Commission	State Government	Katie Henry
_		
Oregon Historical Society	Nonprofit	Kerry Tymchuk
Oregon Department of Land	•	
Conservation and Development	State Government	Andy Lanier, Jeff Burright
National Park Service	Federal	Kirstie Haertel



## United States Department of the Interior

BUREAU OF OCEAN ENERGY MANAGEMENT
Pacific OCS Region
760 Paseo Camarillo, Suite 102
Camarillo, CA 93010-6064

## February 15, 2024

RE: Initiation of Section 106 Consultation on the Oregon Wind Energy Lease Issuance; response requested by no later than 30 days of receipt of this letter

Dear Potential Consulting Party,

On February 14, 2024 the Bureau of Ocean Energy Management (BOEM), announced the publication of the agency's Notice of Intent to prepare an Environmental Assessment (EA) to consider the potential environmental impacts associated with site assessment and site characterization activities expected to take place after lease issuance for wind energy related activities in the Pacific Outer Continental Shelf (OCS) offshore Oregon, pursuant to 30 Code of Federal Regulations (CFR) § 585.211(a). BOEM has determined that the issuance of commercial leases and subsequently approving site assessment activities in these lease areas constitute an undertaking subject to Section 106 of the National Historic Preservation Act (NHPA) (54 USC § 306101), and its implementing regulations (36 CFR 800). BOEM will serve as the lead Federal agency for the NHPA Section 106 review.

## This letter has three purposes:

- To invite your organization to be a consulting party to the NHPA Section 106 review;
- To provide information on the undertaking and the Area of Potential Effects (APE) (Enclosure 1, *Project Location and APE Map*) to help inform your decision as to whether or not you wish to be a consulting party;
- To provide information on the next steps in the NHPA Section 106 process for parties choosing to participate.

#### 1. Initiation of Consultation Under Section 106 of the NHPA

With this letter, BOEM invites you to be a consulting party to the NHPA Section 106 review of this undertaking. Consulting parties have certain rights and obligations under the NHPA and its implementing regulations at 36 CFR Part 800. By becoming a consulting party, you would be actively informed of steps in the review process and your input would be actively sought. You would be given opportunity to review and provide comments on BOEM's Finding of Effect document developed as part of the Section 106 process.

BOEM has developed a Draft Programmatic Agreement (PA) that guides the bureau's Section 106 review of activities occurring under the renewable energy regulations on the OCS offshore Oregon. Under Stipulation I.C of this draft agreement, BOEM will contact representatives of Tribal,

federal, state, and local governments, historic preservation groups, and other organizations to determine their interest in participating as a consulting party for the undertaking of lease issuance.

## 2. Definition of the Undertaking and Area of Potential Effects for the Undertaking

On February 13, 2024, BOEM released the Announcement of Area Identification (Area ID) Memorandum, available for review on BOEM's website for the Project at https://www.boem.gov/renewable-energy/state-activities/Oregon. The Area ID Memorandum documents the analysis and rationale used to develop the two Wind Energy Areas (WEAs) off the Oregon Coast. The Final Coos Bay WEA is approximately 61,204 acres (95.63 square miles) and is located within federal waters, approximately 32 miles from shore. The Final Brookings WEA is approximately 133,808 acres (209.08 square miles) and is located 18 miles from shore. The Proposed Action would issue commercial leases within the WEAs and grant rights-of-way (ROWs) and rights-of-use and easement (RUEs) in the region of the OCS offshore Oregon. The Project location is depicted on the enclosed map.

If issued, the commercial leases would not authorize any construction activities on the OCS. However, once the lease is issued, the lessee will commit to site assessment activities in the lease area (i.e., placement of a meteorological ocean buoy) and site characterization activities (i.e., geophysical and geotechnical, biological, and archaeological surveys and monitoring activities) in and around the lease area and between the lease area and the shoreline. Information gathered from site assessment and site characterization activities would be used by the lessees to develop construction and operations plans (COPs) for potential future construction and operation of offshore wind turbines and associated commercial wind energy facilities, which BOEM would consider in a subsequent environmental analysis after receiving the COP.

This EA does not consider construction and operation of any commercial wind energy facilities offshore Oregon, which, if proposed, would be evaluated by BOEM as a separate NEPA action and NHPA Section 106 review for the undertaking. More information regarding the Commercial Lease Area and NEPA process may be found at <a href="https://www.boem.gov/renewable-energy/state-activities/Oregon">https://www.boem.gov/renewable-energy/state-activities/Oregon</a>

The APE for this undertaking is defined as the depth and breadth of the seabed that could potentially be affected by seafloor/ground-disturbing activities associated with site characterization activities. This includes the discrete horizontal and vertical areas of the seafloor that may be affected through geotechnical sampling, which may include the collection of core samples, soil borings, or other bottom-disturbing techniques that could directly affect historic properties on or below the seafloor, if present. In addition, geotechnical sampling may also require the use of barges or anchored vessels that could also directly affect historic properties, if present.

Site characterization activities could occur within the extent of the Oregon WEAs and along corridors that extend from the WEAs to the onshore energy grid. It is anticipated these ROW/RUE routes would consist of a minimum 200-foot-wide corridor centered on any anticipated cable locations. Because any ROW or RUE grants considered as part of this undertaking have not been issued, BOEM is uncertain of the exact location of these cable corridor surveys. However, BOEM can anticipate their general geographic extent given that power generated from potential Oregon lease areas would need to be transmitted to shore, either directly from the lease areas by individual

export cables to onshore cable landings and/or to offshore regional transmission system(s). These potential export cables are anticipated to be offshore Oregon. Therefore, for the purposes of this undertaking, BOEM estimates that the APE associated with cable site characterization activities would occur within discrete corridors in the region between shore and the Oregon WEAs as far north as a line drawn between the northwestern corner of the Coos Bay WEA and central Oregon coastline and as far south as the southwestern corner of the Brookings WEA and the northern California coastline (see Enclosure, *Project Location and APE Map*).

Based on the distance from shore and the minor in scale and temporary manner in which site characterization studies will likely occur, BOEM has concluded that the vessels performing these activities will be indistinguishable from existing lighted vessel traffic from an observer onshore. Therefore, BOEM has not defined as part of the APE onshore areas from which the site characterization activities would be visible. In addition, there is no indication that the issuance of a lease or grant of a RUE or ROW and subsequent site characterization will involve expansion of existing port infrastructure. Consequently, onshore staging activities are not considered as part of the APE for this specific undertaking.

## 3. Next Steps

If you would like to be a Section 106 consulting party to this Undertaking, please respond to my contact info below *no later than 30 days of receipt of this letter*. While you may also request to be a consulting party at a later date, the Section 106 consultation may advance without your input and your opportunity to fully comment. If you are requesting consulting party status, designate one representative and one alternate from your organization to receive future correspondence. Please provide contact information for each representative including a current mailing address, email address, and phone number. We also request that you indicate your preferred correspondence method: hard copy correspondence by mail, electronic correspondence via email, or both.

Please provide this information to me at 820-222-6174 or <u>Bert.Ho@boem.gov</u>. For hard copy correspondence, please send to the following address:

Bureau of Ocean Energy Management 760 Paseo Camarillo, Suite 102 Camarillo, CA 93010

Thank you in advance for your timely response and cooperation.

Sincerely,

Bert Ho

Pacific Region Federal Preservation Officer

Enclosures: Project Location and APE Map

# **Appendix C: Oregon SHPO Concurrence Letter.**



#### Parks and Recreation Department

Oregon Heritage/
State Historic Preservation Office
725 Summer St. NE, Suite C
Salem, OR 97301-1266
(503) 986-0690
Fax (503) 986-0793
oregonheritage.org



July 23, 2024

Bert Ho BOEM 760 Paseo Camarillo Suite 102 Camarillo, CA 93010

RE: SHPO Case No. PA-195

BOEM Bureau of Ocean Energy Management Renewable Energy Activities Offshore Oregon Issuing leases and approving site assessment and construction and operations activities Oregon Coastal Areas

#### Dear Bert Ho:

Thank you for submitting information for the issuance of a commercial lease for wind energy on the outer continental shelf offshore Oregon. Oregon SHPO concurs with the no effect determination specific to the issuance of the commercial lease, which is separate from the totality of the undertaking and any later related adverse effects.

The issuance of the lease is a trigger for Section 106 of the National Historic Preservation Act (per 36 CFR Part 800) in addition to Oregon Revised Statutes (ORS) 358.905-961, ORS 358.653, and ORS 97.740-760 for archaeological resources. As such, each are applicable going forward. In part, to address these legal responsibilities, please be sure to engage in meaningful consultation with all appropriate Native American tribes and interested parties regarding the proposed undertaking.

Additional consultation regarding this case must be sent through Go Digital. In order to help us track the undertaking accurately, reference the SHPO case number above in all correspondence.

Sincerely,

John Pouley

State Archaeologist

(503) 480-9164

john.pouley@oprd.oregon.gov

The O. Pouley

## **Appendix D: Shipwrecks Within Area of Potential Effect** (ICF 2013)

## **Reported Shipwrecks**

Source: Minerals Management Service (MMS), Oregon SHPO (OSHPO)

BOEM				
Record				
Number	NRHP Status	Vessel Name	Reference	Source
2905	Eligible	Point Loma	OCS Study	MMS
3201	Not Determined	San Buenaventura	OCS Study	MMS
4379	Not Determined	Willapa	OCS Study	MMS
3408	Not Determined	Sinaloa	OCS Study	MMS
4757	Not Determined	Bawnmore	SHPO quad sheet	MMS
4802	Not Determined	Napa	SHPO quad sheet	OSHPO
2734	Not Determined	Oregonian	SHPO quad sheet	MMS
2722	Not Determined	Onward	SHPO quad sheet	MMS
4772	Not Determined	Commodore	SHPO quad sheet	OSHPO
4784	Not Determined	Fifield	SHPO quad sheet	OSHPO
3004	Not Determined	Randolph	SHPO quad sheet	MMS
2707	Not Determined	Oliver Olson	SHPO quad sheet	MMS
4351	Not Determined	Western Home	SHPO quad sheet	MMS
4760	Not Determined	Bessie K.	SHPO quad sheet	MMS
1566	Not Determined	Golden West	SHPO quad sheet	MMS
2364	Not Determined	Mary E. Moore	SHPO quad sheet	MMS
4777	Not Determined	E.L. Smith	SHPO quad sheet	OSHPO
1244	Not Determined	Eureka	SHPO quad sheet	MMS
3251	Not Determined	Santa Clara	OCS Study	MMS
4012	Not Determined	UNKNOWN	OCS Study	MMS
4751	Not Determined	Acme	SHPO quad sheet	OSHPO
299	Not Determined	Arago	OCS Study	MMS
4762	Not Determined	Bruch	SHPO quad sheet	OSHPO
520	Not Determined	BRUSH	OCS Study	MMS
4778	Not Determined	Ella Laurena	SHPO quad sheet	OSHPO
701	Not Determined	Chinook	OCS Study	MMS
2319	Not Determined	Marconi	SHPO quad sheet	MMS
4773	Not Determined	Congress	SHPO quad sheet	OSHPO
4291	Not Determined	Wallacut	SHPO quad sheet	MMS
1758	Not Determined	Ida D. Rogers	SHPO quad sheet	MMS
386	Not Determined	Baltimore	OCS Study	MMS
4768	Not Determined	Chinook	SHPO quad sheet	OSHPO

4806	Not Determined	Noyo	SHPO quad sheet	OSHPO
2631	Not Determined	North Bend	SHPO quad sheet	MMS
1993	Not Determined	Julia H. Ray	SHPO quad sheet	MMS
1367	Not Determined	Fort Bragg	SHPO quad sheet	MMS
4791	Not Determined	Jackson	SHPO quad sheet	OSHPO
4763	Not Determined	C.A. Smith	SHPO quad sheet	MMS
2756	Not Determined	Osprey	SHPO quad sheet	MMS
4771	Not Determined	Columbia	SHPO quad sheet	OSHPO
730	Not Determined	Claremont	SHPO quad sheet	MMS
4753	Not Determined	Arago	SHPO quad sheet	OSHPO
2915	Not Determined	Port of Pasco	SHPO quad sheet	MMS
4774	Not Determined	D.M. Shipwreck	SHPO quad sheet	OSHPO
2681	Not Determined	Occident	SHPO quad sheet	MMS
1168	Not Determined	Emily	SHPO quad sheet	MMS
4766	Not Determined	Charles Devens	SHPO quad sheet	OSHPO
764	Not Determined	Columbia	OCS Study	MMS
1487	Not Determined	George Olsen	OCS Study	MMS
4013	Not Determined	UNKNOWN	OCS Study	MMS
4767	Not Determined	Chas W. Wetmore	SHPO quad sheet	OSHPO
2407	Not Determined	Mayflower	SHPO quad sheet	MMS
4812	Not Determined	Ozarina	SHPO quad sheet	OSHPO
4765	Not Determined	Capt Lincoln	SHPO quad sheet	OSHPO
4828	Not Determined	UNKNOWN	SHPO quad sheet	OSHPO
1483	Not Determined	George L. Olson	SHPO quad sheet	MMS
4827	Not Determined	UNKNOWN	SHPO quad sheet	OSHPO
4819	Not Determined	Station	SHPO quad sheet	OSHPO
4789	Not Determined	Helen E.	SHPO quad sheet	OSHPO
4817	Not Determined	Sacramento	SHPO quad sheet	MMS
3533	Not Determined	Sujameco	SHPO quad sheet	MMS
4795	Not Determined	Laura May	SHPO quad sheet	OSHPO
4752	Not Determined	Alvarado	SHPO quad sheet	WCP
			West Coast Pilot	
4461	Not Determined	YMS-133	Study	MMS
2657	Not Determined	Novelty	SHPO quad sheet	MMS
1426	Not Determined	G.C. Lindauer	OCS Study	MMS
545	Not Determined	C.C. Lindauer	OCS Study	MMS
2748	Not Determined	Ork	OCS Study	MMS
3583	Not Determined	Тасота	OCS Study	MMS
4022	Not Determined	UNKNOWN	OCS Study	MMS
4021	Not Determined	UNKNOWN	OCS Study	MMS
537	Not Determined	C.A. Klose	OCS Study	MMS

542	Not Determined	C.A. Klose	OCS Study	MMS
4759	Not Determined	Bella	SHPO quad sheet	OSHPO
2984	Not Determined	R.L. Emery	OCS Study	MMS
4019	Not Determined	UNKNOWN	OCS Study	MMS
1265	Eligible	Exact	OCS Study	MMS
2806	Eligible	Paragon	OCS Study	MMS
3056	Not Determined	Restless	OCS Study	MMS
3448	Not Determined	Sophie Wenger	OCS Study	MMS
216	Not Determined	American Eagle	OCS Study	MMS
957	Not Determined	Del Norte Woodsman	OCS Study	MMS
1164	Not Determined	Emidio	OCS Study	MMS
			West Coast Pilot	
2405	Eligible	May Queen	Study	MMS
			West Coast Pilot	
3363	Not Determined	Shark	Study	MMS
(101	F1: '1 1	$C \rightarrow W$	West Coast Pilot	WCD
6191	Eligible	Sophia Wenger	Study	WCP
4015	Not Determined	UNKNOWN	OCS Study	MMS
4014	Not Determined	UNKNOWN	OCS Study	MMS
			West Coast Pilot	
2964	Not Determined	Queen Christina	Study	MMS
3555	Not Determined	Susan Olson	OCS Study	MMS
4823	Not Determined	UNKNOWN	SHPO quad sheet	OSHPO
806	Not Determined	Coolidge	OCS Study	MMS
346	Not Determined	Atalanta	OCS Study	MMS

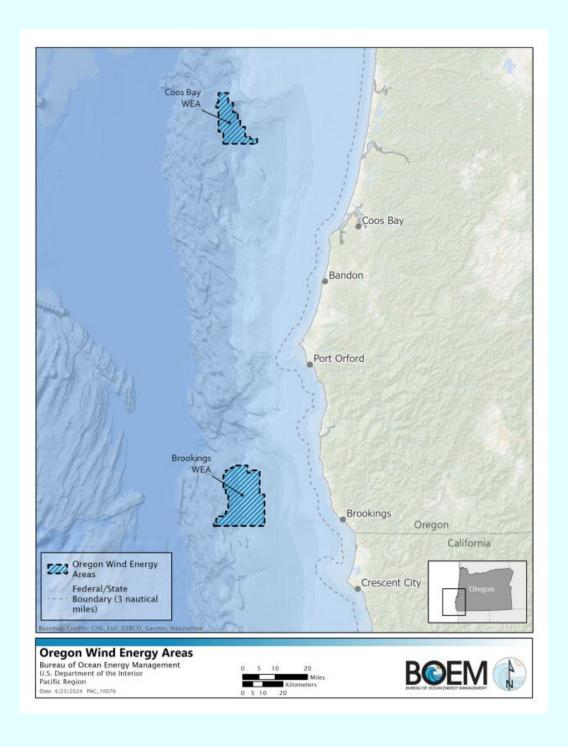
## **Verified Shipwrecks**

Record				
Number	NRHP Status	Vessel Name	Reference	Source
599	Not Determined	Caritas	OCS Study	MMS
4821	Not Determined	UNKNOWN	SHPO quad sheet	OSHPO
			West Coast Pilot	
513	Listed	Brother Jonathan	Study	MMS

## **Appendix E: Oregon Draft EA**

#### **Draft Environmental Assessment**

## Commercial Wind Lease Issuance on the Pacific Outer Continental Shelf Offshore, Oregon



April 2024





# Commercial Wind Lease and Grant Issuance and Site Assessment Activities on the Pacific Outer Continental Shelf of Oregon

# **Draft Environmental Assessment**

Agency Name and Region	Bureau of Ocean Energy Management, Pacific OCS Region
Document Type	Environmental Assessment
BOEM Publication Number	OCS EIS/EA BOEM 2024-018
Activity Type	Lease Issuance, Site Assessment, and Site Characterization Activities
Document Date	April 30, 2024
Location	Camarillo, California
For More Information	https://www.boem.gov/renewable-energy/state-activities/Oregon

# **Table of Contents**

LI	IST OF	TABL	ES	III
LI	IST OF	FIGU	RES	IV
Α	BBREV	IATIO	ONS AND ACRONYMS	4
1	PU	IRPO	SE AND NEED FOR THE PROPOSED ACTION	1
2	TH	E PR	OPOSED ACTION AND ALTERNATIVES	3
	2.1	THI	E PROPOSED ACTION	3
	2.2	NO	ACTION ALTERNATIVE	4
	2.3	AL	FERNATIVES CONSIDERED BUT NOT ANALYZED FURTHER	4
	2.4	INF	ORMATION CONSIDERED IN DEVELOPING THIS ENVIRONMENTAL ASSESSMENT	4
	2.5	FO	RSEEABLE ACTIVITIES AND ASSUMPTIONS FOR THE PROPOSED ACTION	5
	2.5	5.1	Site Assessment: Metocean Buoys and Ocean Devices	5
	2.5		Site Characterization Surveys	8
	2.5 2.5		Vessel Trips for Site Assessment and Site Characterization	
	2.6	IM	PACT PRODUCING FACTORS	17
	2.7	OF	FSHORE ACTIVITIES AND RESOURCES ELIMINATED FROM FURTHER CONSIDERATION	17
3	DE	SCRI	PTION OF AFFECTED ENVIRONMENT AND ENVIRONMENTAL IMPACTS	18
	3.1	GE	OLOGY	18
	3.1	l.1	Affected Environment	18
	3.1	L.2	Impacts of the Proposed Action	
	3.1	L.3	No Action Alternative	19
	3.2	AIR	QUALITY	21
	3.2		Affected Environment	
	3.2		Impacts of the Proposed Action	
	3.2		No Action Alternative	
	3.3	MA	ARINE AND COASTAL HABITATS AND ASSOCIATED BIOTIC ASSEMBLAGES	26
	3.3	3.1	Affected Environment	
	3.3		Impacts of the Proposed Action	
	3.3		No Action Alternative	
	3.4	MA	ARINE MAMMALS AND SEA TURTLES	29
	3.4		Affected Environment	
	3.4		Impacts of the Proposed Action	
	3.4		No Action Alternative	
	3.5		ASTAL AND MARINE BIRDS	
	3.5		Affected Environment	
	3.5	5.2	Impacts of the Proposed Action	41

	3.5.3	No Action Alternative	48
	3.6 SO	CIOECONOMICS	49
	3.6.1	Affected Environment	49
	3.6.2	Impacts of the Proposed Action	
	3.6.3	No Action Alternative	55
	3.7 CO	MMERCIAL FISHING	57
	3.7.1	Affected Environment	57
	3.7.2	Impacts of the Proposed Action	
	3.7.3	No Action Alternative	60
	3.8 RE	CREATION AND TOURISM	60
	3.8.1	Affected Environment	60
	3.8.2	Impacts of the Proposed Action	
	3.8.3	No Action Alternative	64
	3.9 EN	VIRONMENTAL JUSTICE	64
	3.9.1	Affected Environment	65
	3.9.2	Demographics	
	3.9.3	Impacts of the Proposed Action	
	3.9.4	No Action Alternative	67
	3.10 TR	BES AND TRIBAL RESOURCES	67
	3.10.1	Affected Environment	70
		Impacts of the Proposed Action	
		No Action Alternative	
	3.11 HIS	TORIC PROPERTIES	72
	3.11.1	Affected Environment	73
	3.11.2		
	3.11.3	No Action Alternative	75
	3.12 CU	MULATIVE IMPACTS	75
	3.12.1	Geology	76
		Air Quality	
		Marine and Coastal Habitats and Associated Biotic Assemblages	76
	3.12.4		
	3.12.5		
		Socioeconomics	
		Recreation and Tourism	
		Environmental Justice	
		Tribes and Tribal Resources	
		Historic Properties	
4	CONSU	ILTATION AND COORDINATION, AND STAKEHOLDER COMMENTS	78
	4.1 PU	BLIC INVOLVEMENT	78
	4.2 CO	NSULTATION	78
	4.2.1	Endangered Species Act (ESA) and Marine Mammal Protection Act (MMPA)	78

	4.2.2	Essential Fish Habitat (EFH) Consultation	79
	4.2.3	Coastal Zone Management Act (CZMA)	79
	4.2.4	National Historic Preservation Act (NHPA)	79
	4.2.5	Tribal Coordination and Government-to-Government Consultations with Federally Recognized Tribal Nations	80
5	LIST O	PREPARERS AND REVIEWERS	80
6	REFERI	NCES	81
Appen		sources Eliminated from Detailed Consideration, and Assessment of Resources with egligible Impacts	
Appen	dix B: Cu	rrent and Reasonably Foreseeable Planned Actions	
Appen	dix C: Su	pplemental Information for Ports, Fisheries, and Military Activities	
Appen	dix D: Ty	pical Best Management Practices for Operations on the Pacific Outer Continental Shel	f
Appen	dix E: Pu	blic Comments and Bureau of Ocean Energy Management Responses	
Appen	dix F: Ad	ditional Survey Technical Specification and Examples	

# **List of Tables**

Table 1-1:	Descriptive Statistics for the Recommended Oregon Wind Energy Areas	1
Table 2-1:	Site Characterization Surveys, Equipment, Methods, and Resources	9
Table 2-2:	High-Resolution Geophysical Survey Equipment and Methods	
Table 2-3: L	ikely Methods to Obtain Geotechnical Data, Associated Sounds, and Estimated Seabed	
	Disturbance.	. 13
Table 2-4:	Estimated Number of Vessel Trips for Site Characterization and Site Assessment Over a	
	3–5 Year Period for Each Lease Area	. 15
Table 3-1: P	Potential Emission Sources that can Potentially Produce Adverse Impacts on Air Quality	. 24
Table 3-2:	Emissions Estimates from WEA Site Characterization and Site Assessment Off North	
	Carolina	. 25
Table 3-3:	Marine Fish Taxa Listed as Threatened or Endangered Under the ESA	. 27
Table 3-4:	Protected Marine Mammals and Sea Turtles Likely to Occur in the WEAs	.30
Table 3-5:	Impulsive Acoustic Thresholds Identifying the Onset of PTS and TTS for Marine	
	Mammals and Sea Turtle Species	.33
Table 3-6:	Permanent Threshold Shift Exposure Distances (in Meters) for Marine Mammal Hearing	
	Groups from Mobile HRG Sources Towed at 4.5 Knots	.35
Table 3-7:	Maximum Disturbance Distances (in Meters) for Marine Mammal Hearing Groups from	
	Mobile HRG Sources Towed at 4.5 Knots	.36
Table 3-8:	Special-Status Marine and Coastal Birds Within or Near the Proposed Action Area	.40
Table 3-9:	Population, Labor Force, and Employment Statistics	.50
Table 3-10:	Ocean Economy Employment and Wages	.51
Table 3-11:	Ocean Economy by Sector in 2020	.51
Table 3-12:	Summary of Port Critical Components Often Associated with Vessels Carrying Out	
	Proposed Action Activities	.52
Table 3-13:	Commercial Fishery Landings and Revenue for Oregon Port Areas, 2021	.57
Table 3-14:	Trends in Fishing Effort and Vessel Characteristics	.57

Table of Contents iii

Table 3-15:	Oregon Commercial Fisheries, Gear Types, and Locations	58
Table 3-16:	Ocean Economy by Sector	61
Table 3-17:	Tourism and Recreation GDP	61
Table 3-18:	Gear, Location, and Number of Vessels in Southern Oregon Recreational Fisheries	62
Table 3-19:	Recreational Related Establishments in Coos, Curry, and Lincoln Counties, 2019	63
Table 3-20:	Demographics for Coos, Brookings, Douglas, Lane, and Lincoln Counties	65
Table 3-21:	Micro-Demographics for Schools in Selected Areas	66
List of	Figures	
Figure 1-1:	Map of Wind Energy Areas Offshore Oregon	2
	Map of Wind Energy Areas Offshore Oregon	
Figure 2-1:		6
Figure 2-1: Figure 2-2:	Buoy Schematic	6 7
Figure 2-1: Figure 2-2:	Buoy Schematic	6 7 5,
Figure 2-1: Figure 2-2: Figure 3-1:	Buoy Schematic	6 7 s, 20
Figure 2-1: Figure 2-2: Figure 3-1: Figure 3-2:	Buoy Schematic	6 7 s, 20
Figure 2-1: Figure 2-2: Figure 3-1: Figure 3-2: Figure 3-3:	Buoy Schematic	6 7 s, 20

# **Abbreviations and Acronyms**

ADCP	acoustic Doppler current profiler
AIS	Automated Identification System
APCD	Air Pollution Control District
AUV	autonomous underwater vehicle
BIA	biologically important areas
BLS	Bureau of Labor Statistics
BMP	Best Management Practice
BOEM	Bureau of Ocean Energy Management
BSEE	Bureau of Safety and Environmental Enforcement
BSR	Bottom Simulating Reflector
CalEPA	California Environmental Protection Agency
CD	Consistency Determination
CDFW	California Department of Fish and Wildlife
CEQ	Council on Environmental Quality
CESA	California Endangered Species Act
CFR	Code of Federal Regulations
CHIRP	compressed high intensity radar pulse

Table of Contents iv

CO carbon monoxide CO<sub>2</sub> carbon dioxide

COP Construction and Operations Plan cSEL cumulative sound exposure level

CTCLUSI Confederated Tribes of Coos, Lower Umpqua, and Siuslaw Indians

CTSI Confederated Tribes of Siletz Indians

CWA Clean Water Act

dB decibels

DLCD Department of Land Conservation and Development (Oregon)

DOD Department of Defense

DOI Department of the Interior

DPS Distinct Population Segment

EA Environmental Assessment

EEZ Exclusive Economic Zone

EFH Essential Fish Habitat

EIS Environmental Impact Statement

EJ environmental justice

EPA U.S. Environmental Protection Agency

ESA Endangered Species Act
ESU Evolutionary Separate Unit

ft foot or feet

GAP General Activities Plan
G&G geological and geophysical
GDP Gross Domestic Product

GEBCO General Bathymetric Chart of the Oceans

GHG greenhouse gas

HAP hazardous air pollutant

HBS Hydrate Bearing Sediments

HRG high-resolution geophysical

HSZ Hydrate Stability Zone

Hz hertz

IPF impact-producing factors

kg kilograms kHz kilohertz km kilometers

km² square kilometers

kn knots Ib pounds

LEP Limited English Proficiency
LiDAR light detection and ranging

 $\begin{array}{ll} \mu Pa & micropascal \\ m & meters \end{array}$ 

m<sup>2</sup> square meters

MBPC Morro Bay Port Complex

mi miles

mi<sup>2</sup> square miles

MISLE Marine Information for Safety and Law Enforcement

MMPA Marine Mammal Protection Act
MRTFB Major Range and Test Facility Base

MSA Magnuson-Stevens Fishery Conservation and Management Act

MW megawatt

MWh megawatt hours NA not applicable

NAAQS National Ambient Air Quality Standards

NAHC Native American Heritage Commission

NCCOS National Centers for Coastal Ocean Science

NEPA National Environmental Policy Act
NHPA National Historic Preservation Act

NOI Notice of Intent

NMFS National Marine Fisheries Service (aka, NOAA Fisheries)

nm nautical miles

NO2 nitrogen dioxide

NOx nitrogen oxide

NOAA National Oceanic and Atmospheric Administration

NOMAD Naval Oceanographic and Meteorological Automated Devices

NREL National Renewable Energy Laboratories
NRHP National Register of Historic Places

NTL Notice to Lessees m/s meters per second

OCMP Oregon Coastal Management Program

OCS Outer Continental Shelf

OCSLA Outer Continental Shelf Lands Act

ODFW Oregon Department of Fish and Wildlife

OSU Oregon State University
PA Programmatic Agreement

PacFIN Pacific Fisheries Information Network
PACPARS Pacific Coast Port Access Route Study

PCB polychlorinated biphenyls

PFMC Pacific Fishery Management Council

PM particulate matter
PMSR Point Mugu Sea Range

PNNL Pacific Northwest National Laboratory

PSO Protected Species Observer
PTS Permanent Threshold Shift

ReCFIN Recreational Fisheries Information Network

RMS root mean square

ROV remotely-operated vehicle

ROW right-of-way

RUE rights-of-use and easement

SAP Site Assessment Plan SEL sound exposure level

SHPO State Historic Preservation Officer

SO<sub>2</sub> sulfur dioxide SO<sub>x</sub> sulfur oxides

TSS Traffic Separation Schemes
TTS Temporary Threshold Shift

USCG U.S. Coast Guard

USV uncrewed surface vessel
USFWS U.S. Fish and Wildlife Service

UTP underwater transponder positioning

VGP Vessel General Permit
VMS vessel monitoring system

WEA Wind Energy Area

## 1 Purpose and Need for the Proposed Action

The U.S. Department of the Interior's Bureau of Ocean Energy Management (BOEM) prepared this environmental assessment (EA) to analyze whether the issuance of leases and grants within the Wind Energy Areas (WEAs) in Oregon (Figure 1-1) would result in significant impacts to the environment, and therefore require the preparation of an environmental impact statement prior to lease issuance.

The Proposed Action for this EA is the issuance of commercial wind energy lease(s) within the Oregon Wind Energy Areas (Figure 11) on the OCS, and the granting of rights-of-way (ROWs) and rights-of-use and easements (RUEs) in support of wind energy development. Issuance of leases or grants would allow for site characterization activities and only the submittal of SAPs and COP for BOEM's consideration and approval, which does not constitute an irreversible and irretrievable commitment of resources. As stated in 30 CFR 585.200, a lease issued under this part confers on the lessee the right to one or more project easements without further competition for the purpose of installing gathering, transmission, and distribution cables; pipelines; and appurtenances on the OCS as necessary for the full enjoyment of the lease. The lessee must apply for the project easement (30 CFR 585.200 (b)) and BOEM will incorporate the approved project easement in that lease as an addendum.

Therefore, BOEM's environmental analysis is focused on the effects of site characterization and site assessment activities expected to take place after the issuance of commercial wind energy leases. The purpose is to allow lessees access to gather information in the WEAs. BOEM is responsible for offshore renewable energy development in Federal waters. BOEM requires information from lease holders to evaluate future offshore wind plans. The issuance of a lease by BOEM to a lessee conveys no right to proceed with construction of a wind energy facility. BOEM may decide to issue leases within all of, a portion of, or none of the WEAs analyzed in the EA; BOEM's decision regarding lease issuance is memorialized in a Final Sale Notice.

On February 13, 2024, BOEM released the Announcement of Area Identification Memorandum (Memorandum). This Memorandum documents the analysis and rationale supporting the recommended designation of two WEAs offshore Oregon for environmental analysis and consideration for leasing.

BOEM partnered with the National Centers for Coastal Ocean Science (NCCOS) to compile relevant data
and develop spatial models to identify suitable areas for offshore wind energy development in the
region (Carlton et al. 2024). The Oregon WEAs encompass approximately 194,995 acres offshore
southern Oregon; their closest points to shore range from approximately 18–32 miles, and water depths
are 567–1531 meters (1,860–5,023 ft; Table 1-1).

Installation **Power Production Power Production** Maximum Minimum **Homes WEA** Acres Capacity **Powered** (MWh/yr): 40% (MWh/yr): 60% Depth Depth (MW)1 Capacity Factor<sup>4</sup> (MW)<sup>2</sup> Capacity Factor<sup>3</sup> (meters) (meters) Coos Bay 61,203 991 346,752 3,471,482 5,207,224 1,414 635 **Brookings** 133,792 1,166 758,012 7,588,788 11,383,182 1,531 567 Total (or 194,995 1,060,270 16,590,406 3,156 104,764 1,531 567

**Table 1-1:** Descriptive Statistics for the Recommended Oregon Wind Energy Areas

max, min)

Megawatts (MW) based upon 4 MW/km<sup>2</sup>

Homes powered based upon 350 homes per MW

Formula = Capacity (MW)  $\times$  8,760 (hrs/yr)  $\times$  0.4 (capacity factor)

Formula = Capacity (MW)  $\times$  8,760 (hrs/yr)  $\times$  0.6 (capacity factor)

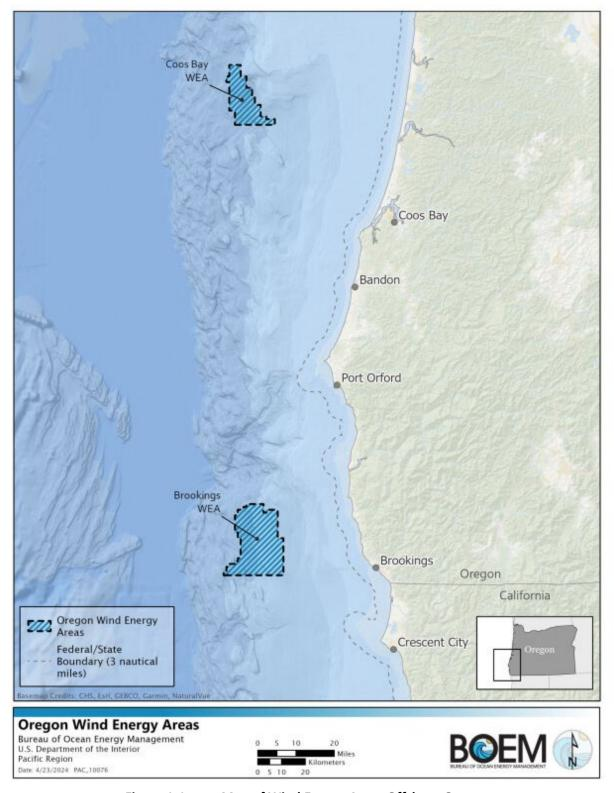


Figure 1-1: Map of Wind Energy Areas Offshore Oregon

## 2 The Proposed Action and Alternatives

## 2.1 THE PROPOSED ACTION

The Proposed Action is the issuance of (a) one commercial wind energy lease and associated easements within the Coos Bay WEA and one lease within Brookings WEA (Figure 1-1; Table 1-1) and (b) to grant ROWs, RUEs in support of wind energy development. Under the Proposed Action, BOEM would potentially issue leases that may cover the entirety of the WEAs, issue easements associated with each lease, and issue grants for subsea cable corridors and associated offshore collector/converter platforms. The potential ROWs, RUEs and easements would all be located within the Oregon OCS and may include corridors that extend from the OCS, through State waters to the onshore energy grid.

Because the issuance of a lease only grants the lessee the exclusive right to conduct site characterization activities and submit to BOEM a Site Assessment Plan (SAP) and/or a Construction and Operation Plan (COP), it does not constitute an irreversible and irretrievable commitment of resources thereby requiring BOEM to consider the impacts associated with the siting, construction, and operation of any commercial wind power facilities.

The Proposed Action of lease issuance will be followed by site characterization and assessment activities on the OCS and State waters. After lease issuance, a lessee would conduct surveys to collect data and, if authorized to do so pursuant to an approved SAP, install meteorological and oceanographic devices to characterize the site's environment and to assess the wind resources in the proposed lease area. Site assessment activities, described in a SAP, would most likely include the temporary placement of meteorological and oceanographic buoys (i.e., metocean or met buoys) and other oceanographic devices within a lease area. Site characterization activities, or surveys, would most likely gather geophysical, geotechnical, biological, archaeological, and/or ocean data. See section 2.5 and Appendix F for more details on the meteorological buoys, oceanographic devices, and survey details and examples. BOEM's regulatory authority is limited to the OCS, and therefore BOEM cannot approve site assessment or characterization activities in State waters or onshore areas.

BOEM would evaluate the potential impacts of the activities described in the COP in a separate National Environmental Policy Act (NEPA) document tied to the level of potential impacts, likely an Environmental Impact Statement (EIS). The NEPA process would include an analysis of the potential impacts and reflect, but is not limited to, required consultations with the appropriate Federal, Tribal, State, and local entities; public involvement including public meetings and comment periods; collaboration with the BOEM Oregon Intergovernmental Renewable Energy Task Force; and preparation of an independent, comprehensive, site- and project-specific impact analysis using the best available information. A COP would contain design parameters such as turbine size, anchoring type, project layout, installation methods, and associated onshore facilities and informed from the site assessment and site characterization activities. Pursuant to 30 CFR 585.628, BOEM would use information and analysis provided in the NEPA document in the determination to approve, approve with modification, or disapprove a lessee's COP. After lease issuance but prior to project implementation, BOEM retains the authority to prevent the environmental impacts of a commercial wind power facility from occurring by disapproving a COP for failure to meet the statutory standards set forth in the Outer Continental Shelf Lands Act (OCSLA).

The timing of lease issuance, as well as weather and sea conditions, would be the primary factors influencing timing of site assessment and site characterization survey activities. Under the reasonably foreseeable scenario, BOEM could issue leases in late 2024. SAPs are expected to be submitted to BOEM within one year of lease issuance (30 CFR 585.601). For leases issued in late 2024, surveys could begin in

spring of 2025. Lessees have up to five years to perform site assessment activities before they must submit a COP (30 CFR 585.235(a)(2)). Therefore, site assessment activities could continue through early 2030 prior to a COP being submitted.

#### 2.2 NO ACTION ALTERNATIVE

Under the No Action Alternative, no leases or grants would be issued in the Oregon WEAs at this time. Site characterization surveys and off-lease site assessment activities as described in the Proposed Action do not require BOEM approval and could still be conducted under the No Action Alternative, but these activities would not be likely to occur without a commercial wind energy lease or grant. The No Action Alternative will serve as the baseline of current conditions against which action alternatives are evaluated.

#### 2.3 ALTERNATIVES CONSIDERED BUT NOT ANALYZED FURTHER

Because the Proposed Action will not result in the approval of a wind energy facility and is expected to result only in site assessment and site characterization activities, BOEM has not identified any additional action alternatives that could result in meaningful differences in impacts to the various resources analyzed in this document. Public comments from the draft Wind Energy Area suggested the exclusion of seafloor areas that could potentially have hard substrate, chemosynthetic communities, or other unique and fragile habitats. The <u>Area Identification Memorandum 2024</u> acknowledges there will likely be multiple seafloor areas where leaseholders will be excluded from placing structures to avoid protected habitats. This EA considers a total number of devices that accounts for additional sampling and surveying anticipated to consider seafloor disturbances and multiple cable corridors in and around the WEAs. Alternatives that do not meet the purpose and need are not considered in a NEPA analysis; thus, alternate methods of combating climate change suggested in public comments, such as reducing energy use, implementing other forms of energy development such as nuclear or solar, or including water desalinization plants on wind energy platforms are not evaluated in this EA.

BOEM notes that the Ad Hoc Marine Planning Committee (Committee) recommends U.S. West Coast wide cumulative effects analysis of all wind energy proposed areas (taking into consideration all areas closed to fishing) on all commercial and recreational fisheries, fishing communities, and impacts to domestic seafood production (including port-based fishery-specific facilities and related services). BOEM anticipates, and is planning for, future coordination with the Committee and PFMC\_on this and other recommendations.

# 2.4 INFORMATION CONSIDERED IN DEVELOPING THIS ENVIRONMENTAL ASSESSMENT

BOEM considered the following non-exhaustive list of information sources as a part of earlier outreach and comment periods related to siting WEAs offshore Oregon with links available through http://www.boem.gov/oregon:

- Data Gathering and Engagement Summary Report: Oregon Offshore Wind Energy Planning 2021
- Oregon Offshore Wind Mapping Tool (OROWindMap)
- Comments received in response to the 2022 Call for Information and Nominations
- Comments received in response to the 2023 Request for Comment on the Draft WEAs

- BOEM NCCOS Report: A Wind Energy Siting Analysis for the Oregon Draft WEAs (Carlton et al. 2024)
- BOEM Oregon Intergovernmental Renewable Energy Task Force meetings, including public comment at the end of the meetings
- Comments received at consultation meetings and written comments from federally recognized Tribes. BOEM notified over eighty federally recognized Tribes of the Draft WEAs and invited government-to-government consultation
- Input from Federal and State agencies and State renewable energy goals
- Domestic and global offshore wind market and technological trends

#### 2.5 FORSEEABLE ACTIVITIES AND ASSUMPTIONS FOR THE PROPOSED ACTION

BOEM reasonably expects the Proposed Action of lease issuance will be followed by site characterization and assessment activities on the OCS and State waters. However, until BOEM receives survey plans or a SAP pursuant to 30 CFR 585.605, which does not occur until after a lease is issued, information in this section and Appendix F focuses on the most common activities and equipment used offshore the U.S. West Coast or in similar ocean conditions. For example, lessees often install buoys and conduct surveys in ocean waters as a first step to obtain information necessary to support a COP.

### 2.5.1 Site Assessment: Metocean Buoys and Ocean Devices

2.5.1.1 Buoy Installation, Operations and Maintenance, and Decommissioning Assumptions

Metocean buoys are anchored at fixed locations to monitor and evaluate the viability of wind as an energy source. In addition, lessees usually gather data on wind velocity, barometric pressure, atmospheric and water temperatures, and current and wave measurements. To obtain these data, scientific measurement devices such as anemometers, vanes, barometers, and temperature transmitters are mounted either directly on a buoy or on a buoy's instrument support arms. Floating light detection and ranging (LiDAR) is of increasing interest to measure wind speeds at multiple heights. BOEM is anticipating that up to six buoys will be deployed in and near to each leased area in the Oregon WEAs. BOEM knows of no LiDAR offshore data currently available to validate wind models and so assumes that multiple LiDAR buoys and placements will be needed for each lessee.

Onboard power supply sources for buoys may include solar arrays, lithium or lead-acid batteries, and diesel generators, which require an onboard fuel storage container with appropriate spill protection and an environmentally sound method to perform refueling activities.

The National Data Buoy Center maintains a status list of buoys currently deployed offshore Oregon maintained by NOAA (https://www.ndbc.noaa.gov/obs.shtml). The National Renewable Energy Laboratories (NREL) and Pacific Northwest National Laboratories (PNNL) regularly deploy LiDAR buoys offshore (https://www.pnnl.gov/projects/lidar-buoy-program; PNNL 2019). This document assumes buoy installation and decommissioning operations would take approximately one day, in agreement with PNNL's typical deployment procedure. On-site inspections and preventative maintenance (e.g., marine fouling, wear, or lens cleaning) are expected to occur with one vessel trip per year for all buoys. Buoy decommissioning would occur in Year 6 or Year 7 after lease execution.

# 2.5.1.2 Buoy Hull Types and Anchoring Systems

The choice of hull type used usually depends on installation location and measurement requirements. Discus-shaped, boat-shaped, and spar buoys (Figure 2-1) are the buoy types that would most likely be

adapted for offshore wind data collection. A large discus-shaped hull buoy has a circular hull 10–12 m (33–40 ft) in diameter (Figure 2-2). A boat-shaped hull buoy is an aluminum-hulled buoy that is 6 m long, in the case of NOAA's NOMAD buoy (Figure 2-1; Figure 2-2).

Mooring design depends on hull type, location, and water depth (National Data Buoy Center 2008). For example, a smaller buoy in shallow coastal waters may be moored using an all-chain mooring. On the OCS, a larger discus-type or boat-shaped hull buoy may require a combination of a chain, nylon, and buoyant polypropylene materials designed (National Data Buoy Center 2008) with one or two weights. In 2020, PNNL installed two LiDAR buoys off California that had a boat-shaped hull and were moored with a solid cast iron anchor weighing approximately 4,990 kg (11,000 lb) with a 2.3-m² footprint. The mooring line was comprised of chain, jacketed wire, scour chain, nylon rope, polypropylene rope, and subsurface floats to keep the mooring line taut to semi-taut. The mooring line was approximately 1,200 m long in the Morro Bay WEA (PNNL 2019).

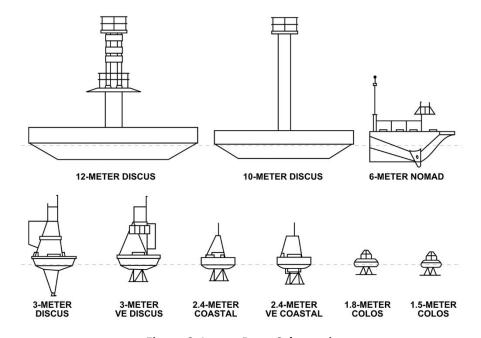


Figure 2-1: Buoy Schematic
Source: National Data Buoy Center (2008)



Figure 2-2: 10-Meter Discus-Shaped Hull Buoy (left); 6-Meter Boat-Shaped Hull Buoy (right)

Source: National Data Buoy Center (2008)

#### 2.5.1.3 Buoy Installation, Operation, and Decommissioning

Onshore activities (fabrication, staging, or launching of crew/cargo vessels) related to the installation of buoys are expected to use existing ports and infrastructure. Boat-shaped and discus-shaped buoys are typically towed or carried aboard a vessel to the installation location. The buoy is then lowered to the ocean from the deck of the transport vessel or placed over the final location and the mooring anchor dropped. The accuracy of the anchor bottom location and the size and type of anchor used depends on the buoy type, bottom slope, sediment type, depth, and water currents of the local area. The buoy is anchored to the seafloor with a solid cast iron anchor weighing approximately 11,000 lb (2.3 m<sup>2</sup> footprint). The approximate 1,650-meter-long mooring line connecting the buoy to the mooring anchor is comprised of various components and materials, including chain, jacketed wire, nylon rope, polypropylene rope, and subsurface floats to keep the mooring line taut to semi-taut, reduce slack, and eliminate looping. Since the mooring line will be taut to semi-taut, it is unlikely that the chain at bottom of the mooring line will sweep and disturb the seafloor. Metocean buoy anchors deployed at similar depths in California used a solid cast iron anchor weighing approximately 11,000 lbs and approximately 2.3 m2 (PNNL 2019), but larger anchors could be used depending on exact site conditions. In total, BOEM anticipates that bottom disturbance associated with the installation of meteorological buoys would disturb the seafloor up to an estimated 10 m2 per buoy. The buoy will have a watch circle (i.e., excursion radius) of approximately 1,250 m. After installation, the transport vessel would likely remain in the area for several hours while technicians configure proper operation of all systems (PNNL 2019).

Monitoring information transmitted to shore would include systems performance information such as battery levels and charging systems output, the operational status of navigation lighting, and buoy positions. Additionally, all data gathered via sensors would be fed to an onboard radio system that transmits the data string to a receiver onshore (Tetra Tech EC Inc. 2010).

Decommissioning is assumed to be essentially the reverse of the installation process, removing BOEM and BSEE approved facilities and returning the site of the lease or grant to a condition that meets the requirements under 30 CFR 285 subpart I and 30 CFR 585. Decommissioning of buoys is expected to be completed within one day per buoy equipment recovery and would be performed with the support of a vessel(s) equivalent in size and capability to that used for installation.

#### 2.5.1.4 Other Equipment and Instrumentation

Multiple types of instrumentation are commonly installed upon a buoy to measure meteorological data and attached to the buoy or cable to measure oceanographic or biologic parameters. In addition to LiDAR, conventional anemometers, sonic detection, and ranging equipment may be used to obtain meteorological data. A met buoy could also accommodate environmental monitoring equipment such as avian monitoring equipment including thermal imaging cameras, tagging receivers, acoustic monitoring for marine mammals, data logging computers, visibility sensors, water measurements including temperature, and communications equipment.

The speed and direction of ocean currents will likely be assessed with Acoustic Doppler Current Profilers (ADCPs). The ADCP is a remote sensing technology that transmits sound waves at a constant frequency and measures the ricochet of the sound wave off fine particles or zooplankton suspended in the water column. The ADCPs may be mounted independently on the seafloor, attached to a buoy, or have multiple instruments deployed as a subsea current mooring. A seafloor mounted ADCP would likely be located near the meteorological buoy and would be connected by a wire that is buried into the ocean bottom. A subsea current mooring might have 8–10 ADCPs vertically suspended from an anchor combined with several floats made of syntactic foam. These moorings do not breach the surface. A typical ADCP has 3 to 4 acoustic transducers that emit and receive acoustical pulses from different directions, with frequencies ranging from 300-600 kHz with a sampling rate of every 1 to 60 minutes. A typical ADCP is about one to two feet tall and one to two feet wide. Its mooring, base, or cage (surrounding frame) would be several feet wider. Based on information from existing West Coast lessees, BOEM is anticipating that up to three ADCP moorings could be installed in the lease area, and up to seven may be installed along the export cable route.

# 2.5.2 Site Characterization Surveys

# 2.5.2.1 Surveying and Sampling Assumptions

Site characterization activities involve geological, geotechnical, and geophysical surveys of the seafloor to ensure that mooring systems, turbines, and cables can be properly located, as well as look for shallow hazards. These survey methods can also be used to inform archaeological and historic resources assessments. Biological surveys are also part of site characterization surveys and collect data on potentially affected habitats, marine mammals, birds, sea turtles, and fishes. Lessees would likely focus survey effort within the entire WEA proposed for lease and potential cable easement routes during the 5-year site assessment term. The purpose of site characterization surveys is to collect required information prior to the submission of a SAP and a COP. Table 21 describes the types of site characterization surveys, types of equipment, and deployment methods-. If sufficient survey data are available, additional surveys may not be necessary.

BOEM regulations require that the lessee provide data from surveys with its SAP (30 CFR 585.610) before the installation of met buoys. BOEM guidelines provide recommendations to lessees for acquiring the information required for a SAP. BOEM Guidelines for Information Requirements for a Renewable Energy SAP is available at <a href="http://www.boem.gov/Final-SAP-Guidelines/">http://www.boem.gov/Final-SAP-Guidelines/</a> (BOEM 2019). BOEM national survey guidelines for some resources can be found at <a href="http://www.boem.gov/Survey-Guidelines/">http://www.boem.gov/Survey-Guidelines/</a>.

Site characterization surveys can be conducted before and after met buoy approval to collect data for the COP (30 CFR 585.626). BOEM Guidelines for <u>Information Needed for Issuance of a Notice of Intent (NOI) Under the National Environmental Policy Act (NEPA) for a Construction and Operations Plan (COP) outlines information and data needed for the environmental assessment of a COP.</u>

For the Proposed Action, BOEM assumes that the lessee would employ these methods to acquire the information required under 30 CFR 585.610 and 585.626. Lease holders could propose additional methods if they are within the degree of impact proposed in this document.

Table 2-1: Site Characterization Surveys, Equipment, Methods, and Resources

Survey Type	Resource Surveyed or Information Used to Inform	Survey Equipment or Method	Code of Federal Regulations
High-resolution geophysical surveys	Shallow hazards, archaeology, bathymetry, benthic zone	Side-scan sonar, sub-bottom profiler, magnetometer, multibeam echosounder; ROV; AUV; HOV	30 CFR 585.610(b)(2) 30 CFR 585.610(b)(3)
Geotechnical/sub- bottom sampling	Geological	Vibra, piston, gravity cores; cone penetration tests	30 CFR 585.610(b)(1) 30 CFR 585.610(b)(4)
Biological	Benthic habitats	Grab sampling; benthic sled; underwater imagery/ sediment profile imaging; ROV; AUV	30 CFR 585.610(b)(5)
Biological	Avian	Aerial digital imaging; visual observation; radar; thermal or acoustic monitoring	30 CFR 585.610(b)(5)
Biological	Bats	Ultrasonic detectors installed on buoy and survey vessels, radar, thermal monitoring	30 CFR 585.610(b)(5)
Biological	Marine mammals, sea turtles	Aerial or vessel-based surveys, acoustic monitoring	30 CFR 585.610(b)(5)
Biological	Fishes, some invertebrates	Direct sampling using vessel-based surveys; underwater imagery; acoustic monitoring; environmental DNA	30 CFR 585.610(b)(5)

#### 2.5.2.2 Geophysical Information: High-Resolution Geophysical (HRG) Surveys

High-Resolution Geophysical (HRG) surveys would be performed to determine siting for geotechnical sampling, whether hazards will interfere with seabed support of the turbines, the presence and hazards, archaeological and habitat resources, and to define seabed slope, water depth, and seafloor conditions. HRG surveys use electrically induced sonar transducers to emit and record acoustic pulses, and do not use air or water compression to generate sound.

Following BOEM's guidelines for geophysical data to fulfill information requirements listed in 30 CFR 585.610, 585.611,585.626, and 585.627, surveys would be undertaken using equipment and methods described in Table 21 and Table 22. Estimated numbers of vessel trips and survey days for site characterization are shown in Table 23. Equivalent technologies to those listed in these tables may be used if their potential impacts are similar to those analyzed for the equipment described in this EA and are reviewed by BOEM prior to the surveys being conducted. Vessels performing surveys are relatively slow moving (approximately 0–11.1 km/hr [0–6 kn]).

The line spacing for HRG surveys would vary depending on the data purpose:

- To collect geophysical data for shallow hazards assessments (including multibeam echosounder, side-scan sonar, and sub-bottom profiler systems), BOEM recommends surveying at a 150-m (492-ft) primary line spacing and a 500-m (1640-ft) tie-line spacing over the proposed lease area;
- For the collection of geophysical data for archaeological resources assessments (including magnetometer, multibeam echosounder, side-scan sonar, and sub-bottom profiler systems), BOEM

recommends surveying at a 30-m (98-ft) primary line spacing and a 500-m (1640-ft) tie-line spacing over potential pre-contact archaeological sites once part of the terrestrial landscape and since inundated by global sea level rise during the Pleistocene and Holocene, generally thought to be in waters less than 100 m depth, which is typically in cable landing areas.

Table 2-2: High-Resolution Geophysical Survey Equipment and Methods

<b>Equipment Type</b>	Data Collection and/or Survey Types	Description of the Equipment
Bathymetry/depth sounder (multibeam echosounder)	Collection of bathymetric data for shallow hazards, archaeological resources, and benthic habitats	A depth sounder is a microprocessor-controlled, high-resolution survey-grade system that measures precise water depths in both digital and graphic formats. The system would be used in such a manner as to record with a sweep appropriate to the range of water depths expected in the survey area. This EA assumes the use of multibeam bathymetry systems, which may be more appropriate than other tools for characterizing those lease areas containing complex bathymetric features or sensitive benthic habitats such as hardbottom areas.
Gradiometer	Collection of geophysical data for shallow hazards and archaeological resources assessments	Gradiometer surveys would be used to detect and aid in the identification of ferrous or other objects having a distinct magnetic signature. The gradiometer sensor is typically towed as near as possible to the seafloor and anticipated to be no more than approximately 6 m (20 ft) above the seafloor. This methodology is not anticipated to be used at this time in the WEAs since depths are 500 m or greater, but will be used to survey potential cable routes that will occur in depths shallower than 500 m.
Side-scan sonar	Collection of geophysical data for shallow hazards and archaeological resource assessments	This survey technique is used to evaluate surface sediments, seafloor morphology, and potential surface obstructions (MMS 2007). A typical side-scan sonar system consists of a top-side processor, tow cable, and towfish with transducers (or "pingers") located on the sides which generate and record the returning sound that travels through the water column at a known speed. BOEM assumes that the lessee would use a digital dual-frequency side-scan sonar system with 300–500 kHz frequency ranges or greater to record continuous planimetric images of the seafloor.
Shallow and medium (seismic) penetration subbottom profilers	Collection of geophysical data for shallow hazards and archaeological resource assessments and to characterize subsurface sediments	Typically, a high-resolution CHIRP system sub-bottom profiler is used to generate a profile view below the bottom of the seabed, which is interpreted to develop a geologic crosssection of subsurface sediment conditions under the trackline surveyed. Another type of sub-bottom profiler that may be employed is a medium penetration system such as a boomer, bubble pulser, or impulse-type system. Sub-bottom profilers are capable of penetrating sediment depth ranges of 3 m (10 ft) to greater than 100 m (328 ft), depending on frequency and bottom composition.

CHIRP = Compressed High Intensity Radar Pulse

kHz = kilohertz

Several different survey methods can be used to collect high resolution geophysical data. Typically, these methods are based on the water depth of the survey area. However, availability of equipment

may affect which survey methods are chosen. The following is a description of each of the possible decisions for these survey methods:

- Autonomous Underwater Vehicle (AUV) survey. AUV surveys consist of an autonomous (nontethered) submersible with its own power supply and basic navigation logic. An AUV can run many geophysical sensors at once and typically would consist of a multibeam echosounder, sidescan sonar, magnetometer, and a sub-bottom profiler. AUVs also have forward looking sonar for terrain avoidance, a doppler velocity logger for velocity information, an internal navigation system for positioning, an ultra-short baseline pinger for positioning, and an acoustic modem for communication with a surface survey vessel. For single AUV operations the surface survey vessel follows the AUV, keeps in communication via the acoustic modem, provides navigation information to the AUV, and monitors the health of the AUV. During multiple AUV surveys, several AUVs are deployed at once. These AUVs run independently from the survey vessel. Navigation updates and modem communication are provided by a network of Underwater Transponder Positioning devices (UTPs). These transponders are deployed to the seabed in known locations. In both methods of operation, the survey vessel recovers, maintains, and launches the AUV(s) and UTPs (for further details, see Appendix F). A survey vessel may deploy AUVs and UTPs through a moon pool, which is a large opening through the deck and bottom of a vessel for lowering tools and instruments into the sea.
- <u>Shallow multi-instrument towed surveys.</u> Towed surveys typically happen in shallower waters. A
  survey vessel will tow side-scan sonar, magnetometers and/or gradiometers with winches to
  provide altitude adjustments. In addition, passive acoustic monitoring, and, if needed, medium
  penetration seismic can be towed from hardpoints on the vessel. The survey vessel usually has
  hull mounted multibeam echosounders, a sub-bottom profiler, and an ultra-short baseline
  system.
- <u>Deep-tow survey.</u> Deep tow surveys use towed methodology in deep waters. The vessel uses a large winch with thousands of meters of cable to tow the survey instruments at depth. The survey instruments usually consist of a large weight (depressor) followed by a side-scan, sub-bottom, and potentially a multibeam. Mounted in a survey vehicle. In deep waters the survey vehicle might be 8–10 km behind the survey vessel, sometimes requiring the use of a chase vessel to provide ultra-short baseline navigation for the survey vehicle. Vessels maintain slower speeds of 0–4.5 knots when towing equipment.
- Uncrewed Surface Vessel survey. Uncrewed Surface Vessels (USV) are remote controlled vessels
  that are controlled by operators on shore or from another vessel. USVs can be simple with a
  single instrument, designed for shallow waters, and controlled by an operator that maintains
  visual contact with the USV. USVs can also be larger, the size of a small survey vessel, are
  operated over the horizon, could tow instruments, and use radar and cameras to operate safely
  and monitor for protected species. USVs can be electrically powered with batteries, sail/solar
  powered, and/or use diesel motors and generators.

Additionally, BOEM calculated an estimated HRG survey duration for all the OCS blocks within the two Oregon WEAs. These calculations are based on BOEM's *Geophysical and Geotechnical Guidelines* and assume a single AUV and a single survey vessel conducting 24-hr operations. The calculated line miles for the Brookings area are approximately 5,718-km (3,553-mi) and the Coos Bay area approximately 2257-km (1,402-mi). Daily maintenance of the AUV was estimated at four hours, line turns were estimated to be ten minutes in duration, and AUV speed at 1.5-m/s (~3 knots). Additionally, 10% equipment downtime and 10% weather downtime were added. Transits to and from port due to weather, equipment failure, resupply, and crew changes were not considered due to the lack of sufficient data. For example, BOEM has no means of determining at this time what ports might be

used. The total estimated survey time for both areas was 89 days. BOEM acknowledges this calculated survey is, perhaps, the best-case scenario as weather and equipment downtimes are unknown. If the survey days increased by 150%, this would equal a more conservative 134 days.

### 2.5.2.3 Geotechnical Surveys

Geotechnical surveys are conducted to measure the physical properties of shallow sediments. These measurements are used to design anchor systems, foundations, conduct slope stability studies, determine the armor level of export cables, and determine appropriate cable burial methods. Geotechnical surveys use HRG surveys to select sites for sampling, ensuring the sites are free from archeological, geological, and benthic hazards. The samples for geotechnical evaluation are collected either by direct sampling or in-situ methods. Direct sampling usually employs a dredge or corer off a survey vessel which retrieves a sediment sample from the seabed and returns it to the deck of the vessel for further analysis. In-situ methods use a probe, that is pushed, or dropped into the seabed, and can record various properties of the sediment. Likely methods to obtain geotechnical data and estimated seabed disturbance are in Table 2-3.

The BOEM Guidelines for Providing Geophysical, Geotechnical, and Geohazard Information (BOEM 2023a) recommend high frequency sub-bottom profiler data and recommend medium penetration seismic surveys. Medium penetration seismic systems, such as boomer, sparker, or other low frequency systems, can be used to provide information on sedimentary structures that exceed the penetrative capability of a high frequency sub-bottom system. BOEM guidance recommends collection of sedimentary structure data 10 m beyond the depth of disturbance, which may not be possible for a high frequency sub-bottom profiler system in certain sediment types (i.e., sand). Survey contractors may elect to acquire medium penetration seismic in areas that are predicted to have poor sub-bottom penetration.

BOEM anticipates that a geotechnical sample would be taken at every proposed wind turbine anchor site, every anchor touchdown point, every export cable touchdown point, and every kilometer along an export cable route. An unknown number of geotechnical samples might be needed for slope stability studies. In addition, the amount of effort and number of vessel trips required to collect the geotechnical samples varies greatly by the type of technology used to retrieve the sample. The area of seabed disturbed by individual sampling events (e.g., collection of a core or grab sample) and placement of met buoy anchors could range up to an estimated 10 m² (Table 2-3) although the maximum disturbance for many methods is less than half that area. Some vessels require anchoring for brief periods using small anchors; however, most deployments for this sampling work would likely involve a vessel having dynamic positioning capability (i.e., no seafloor anchoring impacts) (BOEM 2014a). If a vessel intends to anchor, an anchoring plan must be submitted. Anchoring can cause bottom disturbance of a small area, and anchoring is unlikely in to occur in deep waters.

Table 2-3: Likely Methods to Obtain Geotechnical Data, Associated Sounds, and Estimated Seabed Disturbance.

Geotechnical Method	Use	Description of Equipment and Methods	Acoustic Noise	Seabed Disturbance
Dredge	Collect upper 5–10cm of sediment	Spring loaded dredge is lowered to the seabed by hand or with a small winch. Interaction with the seabed causes spring to release and tension on the line provides the closing force for the dredge. Useful for identifying the type of seabed sediment.	None	< 1 m <sup>2</sup>
Box Cores	Collect undisturbed "box" of sediment up to 0.5 m x 0.5 m x 1.0 m.	A box core is lowered to the seabed by winch and penetrates the seabed, when tension is applied the box core jaws close, sealing the sample inside. Once on deck various tests can be performed. This type of equipment is also used for benthic studies.	USBL beacon for positioning.	< 4 m <sup>2</sup>
Gravity / Piston Coring / Jumbo Piston Coring	Collect a core of sediments for analysis. 3–4" diameter, 10 m–20 m.	Coring is typically conducted off a survey vessel. Gravity coring simply uses a weighted core barrel to take a sample. Piston coring uses a trigger to drop the weighted core barrel into the seabed with a piston that attempts to preserve the seabed. A jumbo piston core is a larger piston corer with increased diameter and length.	USBL beacon for positioning.	< 4 m <sup>2</sup>
Cone Penetrometer (CPT)	Measure several properties including tip resistance, pore water pressure, sleeve resistance, among others.	An electrically operated machine pushes a coiled rod into the seabed with a cone penetrometer at the tip. Typically deployed from survey vessels. They are winched to the seabed and remain connected to the survey vessel via umbilical for data transmission and power.	USBL beacon for positioning. Motor noises during operation.	< 10 m <sup>2</sup>
StingerCPT	Measure several properties including tip resistance, pore water pressure, sleeve resistance, among others.	A hydrodynamic dart with a cone penetrometor at the tip. CPT Stingers are typically deployed from survey vessels, much like a gravity core. The CPT records as the equipment embeds into the seafloor. It may then push the CPT further into the seafloor.	USBL beacon for positioning. Motor noises during operation.	< 4 m <sup>2</sup>

Geotechnical Method	Use	Description of Equipment and Methods	Acoustic Noise	Seabed Disturbance
Vibracore	Obtain samples of unconsolidated sediment; may also be used to gather information to aid archaeological interpretation of features identified through HRG surveys (BOEM 2020a)	Vibracore samplers typically consist of a core barrel and an oscillating driving mechanism that propels the core barrel into the sub-bottom. Once the core barrel is driven to its full length, the core barrel is retracted from the sediment and returned to the deck of the vessel. Typically, cores up to 6 m long with 8 cm diameters are obtained, although some devices have been modified to obtain samples up to 12 m long (MMS 2007a; USACE 1987).	Vibrations from the motor.	< 10 m <sup>2</sup>
Borings	Sampling and characterizing the geological properties of sediments at the maximum expected depths of the structure foundations (MMS 2007)	A drill rig is used to obtain deep borings. The drill rig is mounted over a moon pool on a dynamically positioned vessel with active heave compensation. Geologic borings can generally reach depths of 30–61 m within a few days (based on weather conditions). The acoustic levels from deep borings can be expected to be in the low-frequency bands and below the 160 dB threshold established by NMFS to protect marine mammals (Erbe and McPherson 2017).	Vessel and drill noise.	< 10 m <sup>2</sup>

# 2.5.3 Vessel Trips for Site Assessment and Site Characterization

Vessel trips anticipated for site assessment and site characterization activities were estimated (Table 2-4). BOEM projected vessel trips information from the deployments of two LiDAR buoys in the Humboldt and Morro Bay WEAs offshore California (PNNL 2019). PNNL used a marine vessel, transiting at 5 knots, to tow the Morro Bay LiDAR buoy from shore to deployment site and back to port in one day. To assist with estimating vessel trips needed for metocean buoys, BOEM followed PNNL planned which was three vessel trips for a 12-month deployment (buoy deployment, mid-year maintenance, buoy recovery).

Vessels performing surveys or towing equipment are relatively slow moving at approximately 7.4—11.1 km/hr [0–6 kn]. Buoy installation vessels are typically 65 to 100 feet (20 to 30 meters) in length. Crew boats used for buoy operations and maintenance are usually 51 to 57 feet (16 to 17 meters) in length with 400 to 100-horsepower engines and 1,800-gallon fuel capacity.

Table 2-4: Estimated Number of Vessel Trips for Site Characterization and Site Assessment Over a 3–5 Year Period for Each Lease Area

Survey Task	Estimated Number and Duration of Survey Days/Round Trips1
HRG surveys of all OCS blocks within lease area(s) <sup>2</sup>	90 to 140 trips
Geotechnical and benthic sampling	20 trips of 24-hrs each or 250 trips of 10-hrs each
Avian surveys <sup>3</sup>	30 to 60 trips of 10-hrs each
Fish surveys <sup>3</sup>	8 to 370 trips of 10-hrs each
Marine mammal and sea turtle surveys <sup>3</sup>	30 to 60 trips of 10-hrs each
Metocean buoy installation	6 (1 round trip x 6 buoys)
Metocean buoy maintenance trips (at 1 per year)	30 (6 buoys x 5 years)
Metocean buoy decommissioning	6 (1 round trip x 6 buoys)
Additional trips for maintenance/weather challenges	45-60
Total estimated number of round trips	260–960

- A range has been provided when data or information was available to determine an upper and lower number of round trips. Otherwise, only a maximum value was determined. Number of vessel trips are intended to be conservative estimates of survey requirements, with actual numbers likely to be lower.
- For calculation of HRG survey days via AUV, see section 2.5.2.2. For geotechnical sampling, the lower range assumes 24-hr survey days, whereas the upper range assumes 10-hr survey days.
- Avian, fish, and marine mammal and sea turtle surveys are typically done during daylight hours (10-hours). These surveys may occur at the same time from the same vessel but not concurrently with HRG surveys. Totals include vessel trips for both.

#### 2.5.4 Non-Routine Events

Non-routine and low-probability events and hazards that could occur in the WEAs during site characterization and site assessment-related activities include the following: (1) allisions and collisions between the site assessment structures or associated vessels and other vessels or marine life; (2) spills from collisions or fuel spills resulting from generator refueling; and (3) recovery of lost survey equipment.

#### 2.5.4.1 Allisions and Collisions

An allision occurs when a moving object (i.e., a vessel) strikes a stationary or moored object (e.g., met buoy); a collision occurs when two moving objects strike each other. A met buoy in the WEA could pose a risk to vessel navigation. An allision between a ship and a met buoy could result in the damage or loss of the buoy and/or the vessel, as well as loss of life and spillage of petroleum product. Vessels associated with site assessment and site characterization activities could collide with other vessels, resulting in damages to the vessels, petroleum product spills, or capsizing. However, risk of allisions and collisions is reduced through routing measures such as Traffic Separation Schemes (TSS), safety fairways, anchorages, and United States Coast Guard (USCG) Navigation Rules and Regulations. Thus, collisions and allisions are considered unlikely. Further, areas of relatively higher traffic were excluded from the WEAs further reducing the risk. Risk of allisions with buoys would be reduced by USCG-required marking and lighting.

BOEM anticipates that aerial surveys (if necessary) would not be conducted during periods of reduced visibility conditions, as flying at low elevations would pose a safety risk during storms.

#### 2.5.4.2 Spills

A petroleum spill could result from allisions, collisions, accidents during the maintenance or transfer of offshore equipment and/or crew, or due to natural events (i.e., strong waves or storms). From 2000 to

2009, the average spill size for vessels other than tank ships and tank barges was 88 gallons (USCG 2011). Should a spill from a vessel associated with the Proposed Action occur, BOEM anticipates that the volume would be similar. Diesel fuel is lighter than water and may float on the water's surface or be dispersed into the water column by waves. Diesel would be expected to dissipate rapidly, evaporate, and biodegrade within a few days (MMS 2007). BOEM used NOAA's Automated Data Inquiry for Oil Spills to predict dissipation of a maximum spill of 2,500 barrels, a spill far greater than what is assumed as a non-routine event during the Proposed Action. Results of the modeling analysis showed that dissipation of spilled diesel fuel is rapid. The amount of time it took to reach diesel fuel concentrations of less than 0.05% varied between 0.5 and 2.5 days, depending on ambient wind direction and speed (Tetra Tech EC Inc. 2015), suggesting that 88 gallons would reach similar concentrations faster and limit the potential environmental impact to negligible.

Most modern met buoys do not use petroleum, further reducing the possibility of a spill. Any vessels used to conduct survey activities will be required to comply with USCG spill prevention requirement and to follow 33 CFR Parts 151, 154, and 155, which contain guidelines for spill response plans and shipboard oil pollution emergency plans. Further, a spill would be expected to dissipate rapidly and then evaporate and biodegrade within a day or two, limiting the potential impacts to a localized area for a short duration.

### 2.5.4.3 Lost Survey Equipment

In the event of equipment lost during surveys or a met buoy disconnecting from its anchor, recovery operations may be undertaken. Recovery operations may be performed in a variety of ways, including ROVs and grapnel lines, depending on water depth and equipment lost. If grapnel lines (e.g., hooks, trawls) are used to retrieve lost equipment, bottom disturbances could result from dragging the line along the bottom until it hooks the lost equipment. In addition, after the line catches the lost equipment, components are dragged along the seafloor until recovery.

Survey equipment could be carried away by currents or become embedded in the seafloor. Additional bottom disturbance may also occur. For example, a broken vibracore rod that cannot be retrieved may need to be cut and capped 1–2 m (3–6.5 ft) below the seafloor. For the recovery of lost survey equipment, BOEM will work with the lessee/operator to develop an emergency response plan. Selection of a mitigation strategy would depend on the nature of the lost equipment, and further consultation with stakeholders may be necessary. Potential impacts associated with recovery of lost survey equipment may include vessel trips, noise and lighting, air emissions, and routine vessel discharges from a single vessel. Bottom disturbance and habitat degradation may also occur from recovery operations.

# 2.6 IMPACT PRODUCING FACTORS

The analysis in this EA considers the potential effects of routine and non-routine activities associated with lease issuance, site assessment activities, and site characterization activities within the WEAs. This EA uses a reasonably foreseeable scenario of site assessment activities and site characterization surveys that could be conducted because of the Proposed Action. Section 2.5 and Appendix F describe activities and surveys to meet the requirements of the renewable energy regulations at 30 CFR Part 585 and are based on BOEM's guidance for lessees, previous lease applications and plans that have been submitted to BOEM, and previous EAs prepared for similar activities.

Impact-producing factors (IPFs) associated with the various activities in the Proposed Action that could affect resources include:

- Noise
- Bottom disturbance
- Lines and cables used in site assessment and characterization (entanglement risk to marine wildlife)
- Vessel trips
- Economic impacts
- Air emissions

# 2.7 OFFSHORE ACTIVITIES AND RESOURCES ELIMINATED FROM FURTHER CONSIDERATION

BOEM has focused the main body of this EA on the potential impacts for resources with potential impacts known or stated as concerns in comments. Resources that are expected to experience negligible or no impacts from the site assessment and site characterization activities have been scoped out of this EA. However, the resources listed below could be within the scope of analysis for future actions (i.e., development of a wind lease area).

Resource areas for which detailed analyses are not carried out in this EA include water quality and bats (see Appendix A).

Water Quality

Water quality impacts in the WEAs and along cable routes is anticipated to be short-term and localized. Therefore, water quality in the WEAs and along cable routes is not discussed further in this document as **negligible** impacts are anticipated.

Bats

The overall impact of activities associated with the Proposed Action on bats would be **negligible**. Few bats are expected to migrate or forage in the WEAs, and activity, if any, is most likely to occur during a short period during migration in the late summer or early fall.

Current and Reasonably Foreseeable Planned Actions

Additionally, current and reasonably foreseeable planned actions that could occur in the vicinity of the Proposed Action can be found in Appendix B. Ongoing and planned actions that overlap with this regional area and may occur between the start of Proposed Action activities in 2024 through approximately 2029. BOEM used a localized geographic scope to evaluate impacts from planned actions for resources that are fixed in nature (i.e., their location is stationary, such as benthic and archaeological resources), or for resources where impacts from the Proposed Action would only occur in waters in and

directly around the proposed lease areas. There is no indication that the issuance of a lease or grant of a RUE or ROW and subsequent site characterization would involve expansion of existing port infrastructure.

# 3 Description of Affected Environment and Environmental Impacts

This section describes aspects of the natural and human environment that may be impacted by the Proposed Action and briefly describes those impacts. Resources unlikely to be impacted by the Proposed Action are discussed in section 2.7. Additional resources that are unlikely to be affected by the Proposed Action are noted in the individual resource sections with an accompanying statement explaining why impacts are not expected.

The Proposed Action for some resources includes Best Management Practices (BMPs) to reduce or eliminate potential risks to or conflicts with specific environmental resources. If leases or grants are issued, BOEM will require the lessee to comply with BMPs through lease stipulations and/or as conditions of SAP approval. The lessee's SAP must contain a description of environmental protection features or measures that the lessee will use. Specific information on the BMPs is listed in Appendix D.

#### 3.1 **GEOLOGY**

#### 3.1.1 Affected Environment

The Area impacted by the Proposed Action is located within the submerged Cascadia Subduction Zone, a forearc basin bordered by the Juan de Fuca and North American tectonic plates. The local geomorphology is influenced by regional subduction, mass-wasting, and mixed fault vergence within the Cascadia deformation front (Watt and Brothers 2020). The area is seismically active with several 7.0+ earthquakes occurring since 1900, none directly offshore Oregon but near the Mendocino Triple Junction in California and on Vancouver Island, Canada. However, the last major megathrust earthquake, measuring 9.1 magnitude, occurred on January 26, 1700 (Tajalli Bakhsh et al. 2020).

The Oregon continental shelf is relatively broad, followed by an abrupt descent into the continental slope and abyssal plain. Seafloor slopes range from 0–2° on the continental shelf, 0–5° on the mid-upper continental slope and exceed 10° near mass-wasting scarps and submarine canyon walls on the lower slope (Lenz et al. 2018).

Hydrographic surveys by NOAA indicate potential seafloor hazards in the WEAs. Bathymetry, potential faults with surface expression, areas of anomalous high backscatter, seeps detected in the water column, and other mapped instances of outcropping rock are presented in Figure 3-1.

Legacy 2D seismic, acquired in the late 1970s and early 80s for oil and gas exploration, indicates a Bottom Simulating Reflector (BSR) along most of the Oregon and Washington continental slope. This BSR is observed in water depths between 600 to 2,000 m and extends across large portions of the continental shelf and slope. BSRs can indicate the presence of methane hydrate in the seabed (Shipley et al. 1979). The BSR itself is the buried end of the Hydrate Stability Zone (HSZ) with Hydrate Bearing Sediments (HBS) possible between the BSR and the seabed. The area of potential HBS is shown in Figure 3-1.

# 3.1.2 Impacts of the Proposed Action

Although the geology of the Oregon continental shelf is complex, the anticipated impacts to the local geologic resources by activities performed as part of a SAP and site characterization activities include HRG surveys and geotechnical sampling. Geotechnical sampling within the WEAs would result in only minor, temporary disturbance of the upper 25 m (82 ft) of sediment that underlies the seafloor.

#### Conclusion

Impacts to geologic resources would be limited to the lease area and potential export cable routes. HRG survey activity would be temporary and short-term. Geologic impact would be **negligible** and temporary in duration.

#### 3.1.3 No Action Alternative

Under this alternative, commercial leases and grants would not be issued in the Oregon WEA(s). The implementation of the No Action Alternative would mean that the minor, temporary disturbances to local geological resources associated with the Proposed Action would not occur. BOEM expects ongoing activities and planned actions to have continuing regional impacts on geological resources over the timeframe considered in this EA.

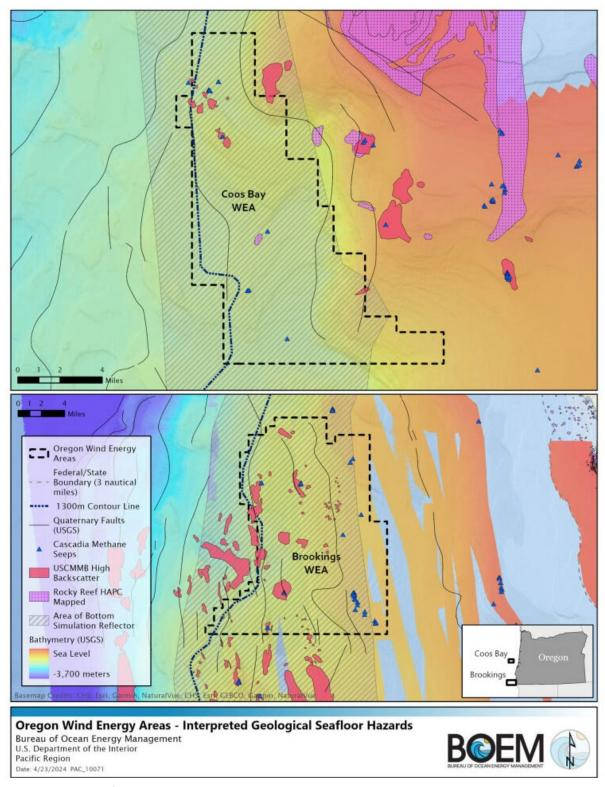


Figure 3-1: Seafloor Features, Including the 1,300 m Contour, Bathymetry, Faults, Methane Seeps, HAPC, Hardbottom, and Essential Fish Habitat Conservation Areas for Oregon WEAs:

Coos Bay (top panel) and Brookings (lower panel)

Sources: Conrad and Rudebusch (2023); HAPC: OSU AT&SML; Hard bottom: USCMMB; CH3 Seeps: Merle et al. (2021)

# 3.2 **AIR QUALITY**

# 3.2.1 Affected Environment

Air quality is defined by the concentration of pollutants, including greenhouse gases (GHGs), in the ambient atmosphere. Pollutant concentrations are determined by a variety of factors, including the quantity and timing of pollutants released by emitting sources, atmospheric conditions such as wind speed and direction, presence of sunlight, and barriers to transport such as mountain ranges.

The Proposed Action's primary potential areas of impact on the air quality are onshore areas corresponding to the Coos Bay WEA (Coos County) and the Brookings WEA (Curry County). The western coastal areas of Douglas, Lane, and Lincoln counties also have the potential to be impacted, depending on wind velocity and vessel activity.

Air pollutants can be classified as criteria pollutants, hazardous air pollutants (HAPs), and greenhouse gases. The criteria pollutants are carbon monoxide (CO), lead, ground-level ozone, particulate matter (PM), nitrogen dioxide ( $NO_2$ ), and sulfur dioxide ( $SO_2$ ), which are all regulated under the health-based National Ambient Air Quality Standards (NAAQS). HAPs are those pollutants that are known to cause cancer or other serious health effects. These pollutants are frequently associated with specific industries or equipment, for example, benzene from oil and gas operations. GHGs are gases that trap heat in the atmosphere. The primary GHGs are carbon dioxide ( $CO_2$ ), methane, and nitrous oxide. Fossil fuel combustion represents the vast majority of the energy related GHG emissions, with  $CO_2$  being the primary GHG (EPA 2022). In contrast to the NAAQS and HAPs contaminants, which have more local impacts, GHGs have a global impact.

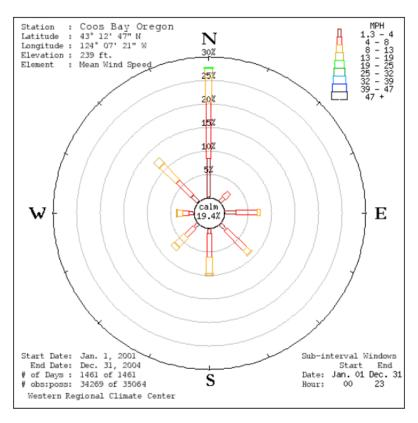
When the monitored pollutant levels in an area exceed the NAAQS for any pollutant, the area is classified as being in "nonattainment" for that pollutant. The Federal and State attainment status for Coos, Brookings, Douglas, Lane, and Lincoln counties NAAQS contaminants is found at 40 CFR 81.338. None of the potential areas of impact are classified as nonattainment for any NAAQS criteria pollutants. The U.S. Environmental Protection Agency (USEPA) has air quality permitting jurisdiction over sources on the OCS offshore Oregon. The Oregon Department of Environmental Quality has air quality permitting jurisdiction over Oregon State waters (with the exception of areas covered by the Lane Regional Air Protection Agency).

The Clean Air Act, under the Visibility Protection and Prevention of Significant Deterioration provisions (Sections 169A and 162, respectively), gives special air quality and visibility protection to national parks larger than 6,000 ac and national wilderness areas larger than 5,000 ac. These are called Class I areas. Very little degradation of air quality, including air quality-related values such as visibility, is allowed in Class I areas. The nearest Class I area to an Oregon WEA is the Kalmiopsis Wilderness, approximately 60 miles east of the Brookings WEA.

Air pollutants are transported primarily by wind, so the wind speed and direction are significant factors to consider in determining adverse impacts. Based on wind monitoring in Coos Bay, the wind comes predominantly from the north and northwest. This indicates that pollutant emissions created in the Coos Bay WEA will tend to drift south and southeast toward Coos Bay (to the southeast) and open water (to the south). Wind monitoring in Red Mound (Figure 3-3), indicates that pollutant emissions created in the Brookings WEA, if they were to transport to land, would tend to drift to the southeast and south-southeast.

In addition to Coos and Curry counties, the western portions of Douglas County, Lane County, and Lincoln County can also be considered potential impact areas, depending upon wind direction and level of emissions.

# **Coos Bay Oregon**



# Coos Bay Oregon - Wind Frequency Table (percentage)

 Latitude: 43° 12' 47" N
 Start Date: Jan. 1, 2001
 Sub Interval Windows

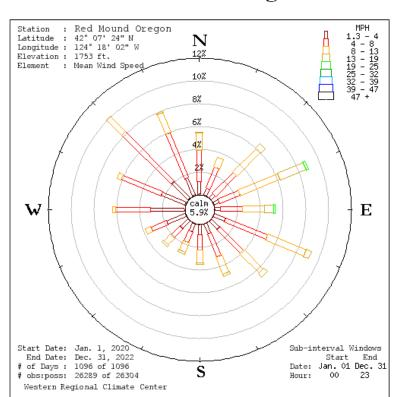
 Longitude: 124° 07' 21" W
 End Date: Dec. 31, 2004
 Start End

 Elevation: 239 ft.
 # of Days: 1461 of 1461
 Date Jan. 01 Dec. 31

 Element:
 # obs: poss: 34269 of 35064
 Hour 00
 23

Figure 3-2: Coos Bay Windrose, 2001–2004

Source: Western Regional Climate Center (2023)



# Red Mound Oregon

# Red Mound Oregon - Wind Frequency Table (percentage)

 Latitude: 42° 07' 24" N
 Start Date: Jan. 1, 2020
 Sub Interval Windows

 Longitude: 124° 18' 02" W
 End Date: Dec. 31, 2022
 Start End

 Elevation: 1753 ft.
 # of Days: 1096 of 1096
 Date Jan. 01 Dec. 31

 Element: Mean Wind Speed
 # obs: poss: 26289 of 26304
 Hour 00
 23

Figure 3-3: Red Mound Windrose, 2020–2022

Source: Western Regional Climate Center (2023)

# 3.2.2 Impacts of the Proposed Action

The factors associated with this project that can potentially produce adverse impacts on air quality are summarized in Table 3-1. The primary air contaminants emitted are CO, NO<sub>2</sub>, SO<sub>2</sub>, fine particulate matter (PM<sub>2.5</sub>), and GHGs, though these emissions would be generated in negligible quantities due to the size and limited number of emissions sources. Marine diesel and lube oils, to a lesser degree due to their low volatility, are also potential contaminants.

CO, NO<sub>2</sub>, SO<sub>2</sub>, and PM are criteria pollutants that are regulated under the NAAQS, which are health-based standards. Marine diesel and lube oils may contain HAPs, primarily benzene, and have adverse human health effects. They are also hydrocarbons, which, if volatilized, become precursors of photochemical smog (i.e., ozone, another NAAQS contaminant). NO<sub>2</sub>, in the presence of sunlight, is also an ozone precursor. The primary GHG emitted is carbon dioxide. GHGs, in contrast to the other contaminants in Table 3-1, have a global, rather than local, impact. CO<sub>2</sub> traps heat in the atmosphere and creates adverse impacts such as climate change, ocean acidification, and sea level rise.

Source	Impact-Producing Factors (IPFs)	Primary Contaminants
Marine vessels	<ul> <li>Stack emissions</li> <li>Fugitive emissions<sup>1</sup></li> <li>Fuel and lubricant spills</li> </ul>	CO, NO <sub>2</sub> , PM <sub>2.5</sub> , SO <sub>2</sub> , marine diesel, lube oils, greenhouse gases
Auxiliary engines	<ul> <li>Stack emissions</li> <li>Fugitive emissions<sup>1</sup></li> <li>Fuel and lubricant spills</li> </ul>	CO, NO <sub>2</sub> , PM <sub>2.5</sub> , SO <sub>2</sub> , marine diesel, lube oils, greenhouse gases
Buoy back-up generators	<ul> <li>Stack emissions</li> <li>Fugitive emissions<sup>1</sup></li> <li>Fuel and lubricant spills</li> </ul>	CO, NO <sub>x</sub> , PM <sub>2.5</sub> , SO <sub>2</sub> , marine diesel, lube oils, greenhouse gases
Trucks and locomotives	Engine exhaust	CO, NOx, PM <sub>2.5</sub> , SO <sub>2</sub> , greenhouse gases
Goods-movement equipment (includes cranes, winches, and gantries)	Engine exhaust	CO, NOx, PM <sub>2.5</sub> , SO <sub>2</sub> , greenhouse gases

Table 3-1: Potential Emission Sources that can Potentially Produce Adverse Impacts on Air Quality

#### 3.2.2.1 Marine Vessels

Marine vessels are the source of stack emissions from the main exhaust stack of the engine that is used to propel the vessel. These emissions are primarily the products of combustions: CO, nitrogen oxides ( $NO_X$ ),  $PM_{2.5}$ , oxides of sulfur ( $SO_X$ ), and GHGs. Fugitive hydrocarbon emissions may occur from the transfer and storage of fuel. Hydrocarbon emission may also result from fuel and lubricant spills. Stack emissions from marine vessels are the primary emissions sources associated with this Proposed Action. Diesel particulate matter, which constitutes most of the  $PM_{2.5}$  emissions, is an important contaminant to consider during idling of vessels in port due to its potential health impacts.

All marine vessels used for surveys are expected to comply with Federal and State air quality regulations for engine upgrade requirements, as well as monitoring, recordkeeping, and reporting requirements.

#### 3.2.2.2 Auxiliary Engines

Auxiliary engines are those internal combustion engines that are not used for the propulsion of the vessel and are used to power onboard equipment such as cranes, electrical generators, pumps, and compressors. Air emissions from auxiliary engines include CO, NO<sub>X</sub>, PM<sub>2.5</sub>, and GHGs, primarily carbon dioxide. Fugitive hydrocarbon emissions may occur from the transfer and storage of fuel for these engines. Hydrocarbon emission may also result from fuel and lubricant spills.

# 3.2.2.3 Back-up Generator for Buoys

Buoys may be deployed with onboard back-up generators in case the buoy batteries or battery recharging system fails. Buoy back-up generators are generally powered by diesel fuel. Air emissions are primarily CO, NO<sub>x</sub>, PM<sub>2.5</sub>, and GHGs. The possibility of a fuel spill also exists during filling operations and if the generator's fuel tank is ruptured.

# 3.2.2.4 Truck and Locomotive Traffic

Trucks and trains may be used to transport equipment and personnel to and from the onshore staging area(s). Associated air emissions would include CO, Nox, PM<sub>2.5</sub>, SO<sub>x</sub>, and GHGs.

Fugitive emissions are those which could not reasonably pass through a stack, chimney, vent, or other functionally-equivalent opening (40 CFR 70.2).

NOx = Oxides of nitrogen

#### 3.2.2.5 Goods-Movement Equipment

Goods-movement equipment includes cranes, gantries, and winches, and are used to load and unload equipment and materials onto docks, boats, barges, or intermodally. Associated air emissions would be CO, Nox,  $PM_{2.5}$ ,  $SO_x$ , and GHGs.

#### Conclusion

Vessel activity will primarily take place between 20 and 50 mi offshore and, if there are multiple leases granted, survey activity may not occur simultaneously. Truck and locomotives activity, if they occur, would be involved if they are needed to transport parts and equipment to the staging area. The emissions from these activities are expected to be insignificant due to their short-term nature.

Emissions will mix in the ambient atmosphere, be quickly dissipated, and will be indistinguishable from the emissions created by other daily vessel traffic offshore Coos, Curry, Douglas, Lane, and Lincoln counties.

Table 3-2: Emissions Estimates from WEA Site Characterization and Site Assessment Off North Carolina

Activity	СО	NOx	VOCs	PM <sub>10</sub>	PM <sub>2.5</sub>	SO <sub>X</sub>	CO <sub>2</sub>	N <sub>2</sub> O	CH <sub>4</sub>	CO₂e
Site Characterization Surveys	3.50	37.99	1.46	2.07	2.07	3.74	1,828.78	0.05	0.24	1,900.47
Site Assessment: Construction of Meteorological Towers <sup>1</sup>	0.36	2.11	0.43	0.14	0.14	0.20	131.33	0.003	0.04	144.39
Site Assessment: Operation of Meteorological Towers	4.03	22.04	1.85	1.47	1.47	1.64	790.99	0.01	0.04	801.83
Site Assessment: Decommissioning of Meteorological Towers <sup>1</sup>	0.36	2.75	0.44	0.16	0.17	0.27	164.32	0.00	0.04	176.07
Sum of Emissions from All Sources <sup>2</sup>	8.26	64.89	4.18	3.85	3.85	5.86	2,915.42	0.07	0.35	3,022.77

Notes: Units are tons per year (Metric tons per year for greenhouse gases) in a single year.

- Towers are not being considered but this serves as a conservative (high) estimate for construction, deployment, and decommissioning of meteorological buoys and equipment.
- <sup>2</sup> Sum of individual values may not equal summary value because of rounding.

 $PM_{10}$  = particulate matter with aerodynamic diameters of 10 microns or less

PM<sub>2.5</sub> = particulate matter with aerodynamic diameters of 2.5 microns or less

Source: BOEM (2015)

In a WEA off of North Carolina that is larger than the Oregon WEAs (approximately 300,000 acres), none of the criteria pollutants had emissions greater than 100 tons per year, which is the default value for the major source threshold (Table 3-2). Therefore, the emissions from survey activities for the Oregon WEAs should be substantially less. Survey vessels and ancillary equipment emit a variety of air pollutants, including NO2, SO2, PM, volatile organic compounds, CO, and GHGs. The air emissions from this Proposed Action are anticipated to be primarily from the survey vessels' propulsion engines and engines that power ancillary equipment. Lesser amounts of air pollutants may be emitted from trucks, locomotives, and goods-movement equipment if they are used to transport equipment and personnel to the project staging area.

The GHG emissions from this action will be from marine vessels operating per lease and while this level of emissions would be additive to the global inventory, it is not expected to have any measurable impacts on the local environment.

Impacts on Class I areas are expected to be **negligible** because the emissions from marine vessels will be too small to affect air quality in any Class I areas.

#### 3.2.3 No Action Alternative

Under this alternative, commercial leases and grants would not be issued in the Coos Bay or Brookings WEAs, and geological and geophysical (G&G) activities would not occur pursuant to wind energy development. However, BOEM expects other ongoing activities and planned actions to have continuing regional impacts on air quality. Impacts from urban development and increasing air, vessel, and onshore traffic will continue to contribute to climate change and will have negative impacts on air quality. Implementation of the No Action Alternative would not meaningfully reduce ongoing impacts to air quality from existing actions.

#### 3.3 MARINE AND COASTAL HABITATS AND ASSOCIATED BIOTIC ASSEMBLAGES

#### 3.3.1 Affected Environment

A variety of marine and coastal habitats exist within and nearby the WEAs, and species that reside in these habitats are characteristic of the Oregonian (cool-temperate) Biogeographic Province. Large-scale upwelling brings dissolved nutrients to the surface which enhance biological productivity and support significant biodiversity and biomass in the region. General references that describe the study region or the relevant ecological patterns within the California Current System include Allen et al. (2006) and Kaplan et al. (2010), and these studies are incorpated by reference into this section. Key habitats and species that may be affected by the site assessment and site characterization activities are sumarized below. The Pacific Fishery Management Council (PFMC) classifies all of these habitats as essential fish habitat (EFH) for one or more federally managed fisheries .

The Proposed Action Project Area includes the Brookings and Coos Bay WEAs, potential cable routes, and vessel transit routes to and from the ports.

#### 3.3.1.1 Benthic Habitat

Soft substrate dominates benthic habitat along Oregon's continental shelf and upper slope, grading from coarse sand and shell at shallow depths to finer sand on the inner and middle continental shelf (extending to ~100 m depth) and fine silt and mud on the outer shelf (~100 to 200 m) and slope (> 200 m) (Romsos et al. 2007; Cochrane et al. 2017). A variety of habitats may occur in the area of potential impact, including offshore banks, rock outcrops, gas seeps, submarine canyons, and artificial substrates (marine debris, shipwrecks).

Key structuring processes for invertebrate communities show cross-shelf patterns (i.e., perpendicular to the coastline) (Henkel et al. 2020; Goldfinger et al. 2014), and environmental drivers include depth, sediment grain size, dissolved oxygen levels, and organic material/silt. For example, sediments on the continental shelf consist of sandy habitats nearshore and are dominated by filter-feeding organisms. Progressively deeper environments of silt and clay sediments follow, along with an increase in deposit feeders. At the shelf break, where the continental slope begins, the sediment becomes completely silt and clay (e.g., mud), and the community is dominated by deposit feeders (BLM 1980).

Invertebrate prey serve as a forage base for larger piscine predators, some of which are commercially harvested, and include a variety of flatfishes (e.g., Dover and petrale soles), rays (e.g., longnose and California rays), thornyheads, sablefish, and hagfishes.

Structure-forming invertebrates such as corals and sponges provide both habitat and food for other species. At all depths, fish assemblages at rock outcrops consist primarily of rockfishes (*Sebastes* spp.). Special habitats in the region include offshore banks (Tissot et al. 2008), seeps and their associated chemosynthetic communities (Kennicutt et al. 1989), and submarine canyons (BLM 1980).

Benthic habitats within the WEAs are entirely comprised of outer shelf and upper slope habitats. Within the larger study region, soft sediments cover most of the area, with rock outcrops forming a minority of substrates (Carlton et al. 2024). The WEAs have generally avoided the shelf break and EFH Conservation Areas, as well as rocky reef EFH Habitat Areas of Particular Concern for Pacific Coast Groundfish (Figure 3-1). Species distribution modeling indicate that the WEAs are not hotspots of deep coral occurrence (Carlton et al. 2024).

#### 3.3.1.2 Pelagic Environments

This ecosystem is defined here as all open water habitat seaward of coastal habitats. Phytoplankton and zooplankton communities in the region are diverse and vary according to season and oceanographic conditions. These communities have been summarized by Kaplan et al. (2010). The pelagic environment also hosts a variety of larger animals including jellyfishes, krill, macro-invertebrate and fish larvae, forage fishes (e.g., myctophids, etc.), squid, tuna, and sharks (Kaplan et al. 2010).

#### 3.3.1.3 Intertidal and Coastal Habitats

Defined as the interface between terrestrial and marine zones, two types of intertidal habitats exist: soft sediments (e.g., sandy and cobble beaches, mudflats) and hard substrate (e.g., rock outcrops, human-made structures such as rock walls). The coastal zone is defined in this document as benthic and water column habitats and species that reside seaward of intertidal habitats out to the Federal-State waters delineation point (3 nm from shore). Key references that summarize details concerning regional coastal habitats are described by Kaplan et al. (2010). Special coastal features include kelp forests, seagrasses, and estuaries all of which are also desginated as Habitat Areas of Particular Concern for Pacific Coast Groundfish.

#### 3.3.1.4 Threatened and Endangered Species

Twenty-eight taxa that occur or potentially occur in the region's coastal and marine habitats are listed as threatened and endangered under the Endangered Species Act (ESA) (Table 3-3).

Table 3-3: Marine Fish Taxa Listed as Threatened or Endangered Under the ESA

Common Name	Scientific Name	Federal Status
Chinook salmon ESUs <sup>1</sup>	Oncorhynchus tshawytscha	
Sacramento River Winter-Run	-	Endangered
Upper Columbia River Spring-Run	-	Endangered
California Coastal	-	Threatened
Central Valley Spring-Run	-	Threatened
Lower Columbia River	-	Threatened
Puget Sound	-	Threatened
Snake River Fall-Run	-	Threatened
Snake River Spring/Summer-Run	-	Threatened
Upper Willamette River	-	Threatened
Chum salmon ESUs <sup>1</sup>	Oncorhynchus keta	
Columbia River	-	Threatened
Hood Canal Summer-Run	-	Threatened
Coho salmon ESUs <sup>1</sup>	Oncorhynchus kisutch	-
Central California Coast	-	Endangered
Lower Columbia River	-	Threatened
Oregon coast	-	Threatened
Southern Oregon/ Northern California Coast	-	Threatened

Common Name	Scientific Name	Federal Status
Steelhead DPS <sup>2</sup>	Oncorhynchus mykiss	-
Southern California	-	Endangered
Central California Valley	-	Threatened
Central California Coast	-	Threatened
Lower Columbia River	-	Threatened
Middle Columbia River	-	Threatened
Northern California	-	Threatened
Puget Sound	-	Threatened
Snake River Basin	-	Threatened
South-Central California Coast	-	Threatened
Upper Columbia River	-	Threatened
Upper Willamette	-	Threatened
Green sturgeon, Southern DPS <sup>2</sup>	Acipenser medirostris	Threatened
Eulachon, Southern DPS <sup>2</sup>	Thaleichthys pacificus	Threatened

- As defined under the ESA, ESU refers to Evolutionarily Separate Unit
- <sup>2</sup> As defined under the ESA, DPS refers to Distinct Population Segment

# 3.3.2 Impacts of the Proposed Action

Stressors to the environment may include benthic disturbance and the associated water quality changes from disturbance (turbidity and sediment suspension), noise, introduction of artificial habitat, and accidents. This impact analysis assumes that standard lease stipulations, regulations, best management practices, and project design criteria that protect the environment (e.g., Anchoring Plan that includes hard substrate avoidance; Marine Debris Prevention Program) will be implemented by lessees when required. See Appendix D for Best Management Practices to Minimize Impacts to Hard Bottom and Anchoring Plan.

#### 3.3.2.1 Benthic Habitats

Each met buoy deployed within the lease areas is estimated to disturb a maximum of 2.3 m² (25 ft²) of seafloor from its solid cast iron anchor (PNNL 2019). Up to six met buoys per lease may be installed as part of the Proposed Action. Impacts to the outer shelf and upper slope habitats, including EFH, would be crushing or smothering of organisms by an anchor. Sediment suspension by anchor placement would cause temporary turbidity in the water column and could interfere with filter-feeding of nearby invertebrates and the respiration and feeding of fishes. Physical sampling methods (grab samplers, benthic sleds, bottom cores, deep borings) may disturb, injure, or cause mortality to benthic resources and EFH in the immediate sampling area. Data collection buoys and associated mooring systems may act as small artificial reefs situated within an area that may exclude fishing, and these areas may provide a benefit to local benthic and fish assemblages associated with hard substrate. Decommissioning of the buoy may create short-term sediment suspension and would remove or reduce the artificial reef effect.

In the unlikely event of recovering lost equipment, seafloor disturbance would be expected during the recovery operation. Impacts to the outer shelf and upper slope habitats, including EFH, would be crushing or smothering of organisms by the dragging of grapnel lines to retrieve the lost item(s). If a vibracore rod cannot be retrieved, there would be additional bottom disturbance during the cutting and capping of the rod.

#### 3.3.2.2 Pelagic Environments

Noise from HRG surveys and project vessels may alter fish behavior within the WEAs but the effect would be temporary and is not expected to affect viability of regional populations. Further details of noise from HRG surveys are discussed in section 3.4, Marine Mammals and Sea Turtles.

#### 3.3.2.3 Intertidal Coastal and Habitats

Impacts to benthic resources in coastal and intertidal habitats are not expected for site assessment and site characterization activities. Any impacts that could occur would be from accidental events, such as vessel grounding or collision. Impacts to fishes and EFH may occur from noise generated by project vessels and potential introduction of invasive species from non-local project vessels. These potential effects are not expected to affect viability of regional populations or cause long-lasting damage to habitats.

#### 3.3.2.4 Threatened and Endangered Species

The regional population viability of species listed in Table 3-3 is not expected to be adversely affected by the stressors associated with the project, and thus no additional conservation measures are proposed.

#### Conclusion

Impacts to benthic resources would be limited to the immediate footprint of the anchors or direct sampling. Sediment suspension would be temporary and short-term. Noise impacts from HRG surveys and project vessels to EFH and fishes would be **minimal** and temporary in duration. The artificial reef effect may provide a local, short-term (less than 5 years) benefit to benthic fish populations.

#### 3.3.3 No Action Alternative

Under the No Action Alternative, climate change would continue to cause impacts to marine and coastal habitats and benthic assemblages within the geographical analysis area. These impacts are likely to be incremental and difficult to discern from effects of other actions such as urban development, mariculture, shipping and vessel discharges, and dredging. Local climate change-induced impacts to marine and coastal habitats and associated biotic assemblages, such as sea-level rise or physiological stress from ocean acidification, are likely to be incremental and may be difficult to discern at short time scales (less than 5 years) from effects of other actions such as urban development, fishing, mariculture, shipping and vessel discharges, point and non-point sources of pollution, and dredging. Implementation of the No Action Alternative would not meaningfully reduce ongoing impacts to coastal habitats and associated biotic assemblages when compared to the Proposed Action.

# 3.4 MARINE MAMMALS AND SEA TURTLES

#### 3.4.1 Affected Environment

There are approximately 30 species of marine mammals known to occur in Oregon waters including 7 baleen whale species, 16 toothed whale and dolphin species, and 6 species of seals and sea lions, 10 of which are listed under the ESA. Three ESA-listed species of sea turtles may occur in waters offshore Oregon. Detailed species descriptions, including State, habitat ranges, population trends, predator/prey interactions, and species-specific threats are described in the U.S. Pacific Marine Mammal Stock Assessments (Carretta et al. 2023) and sea turtle status reviews (Seminoff et al. 2015; NMFS and USFWS 2020a; 2020b). These documents are incorporated by reference. Table 3-4 lists the protected species likely to occur in the Project Area, and Figure 3-4 shows critical habitat and biologically important areas that occur in the Project Area.

The Proposed Action Area includes the Brookings and Coos Bay WEAs, potential cable routes, and vessel transit routes to and from the ports.

Species that are unlikely to be present in the Proposed Action Area—due to their location outside of the species' current and expected range of normal occurrence—will not be considered further in this document. The loggerhead sea turtle (*Caretta caretta*), olive ridley sea turtle (*Lepidochelys olivacea*), and green sea turtle (*Chelonia mydas*) are considered tropical, subtropical, and warm temperate species and rarely stray into cold waters. If these species were found in the Proposed Action Area, they would likely become cold stressed in the environment to the point of stranding or death and therefore are not carried forward for further analysis.

Table 3-4: Protected Marine Mammals and Sea Turtles Likely to Occur in the WEAs

#### a. Baleen Whales

Common Name	Scientific Name	Stock	ESA/MMPA Status	Occurrence
Blue whale <sup>1</sup>	Balaenoptera musculus	Eastern North Pacific	Endangered/Depleted	Late summer and fall
Fin whale <sup>1</sup>	Balaenoptera physalus	California, Oregon, and Washington	Endangered/Depleted	Year-round
Sei whale <sup>1</sup>	Balaenoptera borealis	Eastern North Pacific	Endangered/Depleted	Year-round
Humpback whale	Megaptera novaeangliae	California, Oregon, and Washington (Central American DPS and Mexico DPS)	Endangered/Threatened	Spring to fall, subset year- round
North Pacific gray whale <sup>1</sup>	Eschrichtius robustus	Eastern North Pacific	-	Oct–Jan and March–May
North Pacific right whale	Eubalaena japonica	Eastern North Pacific	Endangered/Depleted	Uncommon
Minke whale <sup>1</sup>	Balaenoptera acutorostrata	California, Oregon, and Washington	-	Year-round

#### b. Toothed and Beaked Whales

Common Name	Scientific Name	Stock	ESA/MMPA Status	Occurrence
Sperm whale <sup>1</sup>	Physeter macrocephalus	California, Oregon, and Washington	Endangered/Depleted	Year-round
Killer whale	Orcinus orca	Eastern North Pacific Transient/ West Coast Transient <sup>2</sup>	-	Sporadic
Killer whale – southern resident	Orcinus orca	Southern Resident	Endangered	Year-round
Baird's beaked whale	Berardius bairdii	California, Oregon, and Washington	-	Year-round
Cuvier's beaked whale	Ziphius cavirostris	California, Oregon, and Washington	-	Year-round
Mesoplodont beaked whales	Mesoplodon spp.	California, Oregon, and Washington	-	Year-round
Short-finned pilot whale	Globicephala macrorhynchus	Mexico DPS	-	Year-round low numbers

Common Name	Scientific Name	Stock	ESA/MMPA Status	Occurrence
Northern right whale dolphin	Lissodelphis borealis	Central America DPS	-	Year-round
Risso's dolphin	Grampus griseus	California, Oregon, and Washington	-	Year-round
Short-beaked common dolphin	Delphinus delphis	California, Oregon, and Washington	-	Year-round
Pacific white- sided dolphin	Lagenorhynchus obliquidens	California, Oregon, and Washington	-	Year-round
Dall's porpoise	Phocoenoides dalli	California, Oregon, and Washington	-	Year-round
Harbor porpoise	Phocoena phocoena	Northern California/Southern Oregon stock	-	Late spring to early fall off Southern OR

# c. Sea Lions and Seals

Common Name	Scientific Name	Stock	ESA/MMPA Status	Occurrence
Steller sea lion	Eumetopias jubatus	Eastern DPS	Delisted with critical habitat	Year-round
Northern fur seal	Callorhinus ursinus	California - Ye		Year-round
California sea lion	Zalophus californianus	U.S. Stock	-	Year-round
Northern elephant seal	Mirounga angustirostris	California	-	Year-round
Harbor seal	Phoca vitulina richardsi	California	-	Year-round
Guadalupe fur seal <sup>3</sup>	Arctocephalus townsendi	Throughout its range	Threatened	Spring/summer, seasonal low numbers

# d. Sea Turtles

Common Name	Scientific Name	Stock	ESA/MMPA Status	Occurrence
Leatherback sea turtle	Dermochelys coriacea	Throughout range	Endangered	June–Oct; limited sightings
Green sea turtles	Chelonia mydas	East Pacific DPS	Threatened	Extralimital
Loggerhead sea turtle	Caretta caretta	North Pacific DPS	Endangered	Limited occurrence possible in summer–fall
Olive ridley sea turtle	Lepidochelys olivacea	Breeding colony populations on the Pacific coast of Mexico	Endangered	Expected during warming events, like El Niño
Olive ridley sea turtle	Lepidochelys olivacea	Wherever found, except where listed as Endangered	Threatened	Expected during warming events, like El Niño

- <sup>1</sup> Critical habitat has not been designated for these ESA-listed species.
- The Alaska Stock Assessment Report contains assessments of all transient killer whale stocks in the Pacific and the Alaska Stock Assessment Report refers to this same stock as the "West Coast Transient" stock

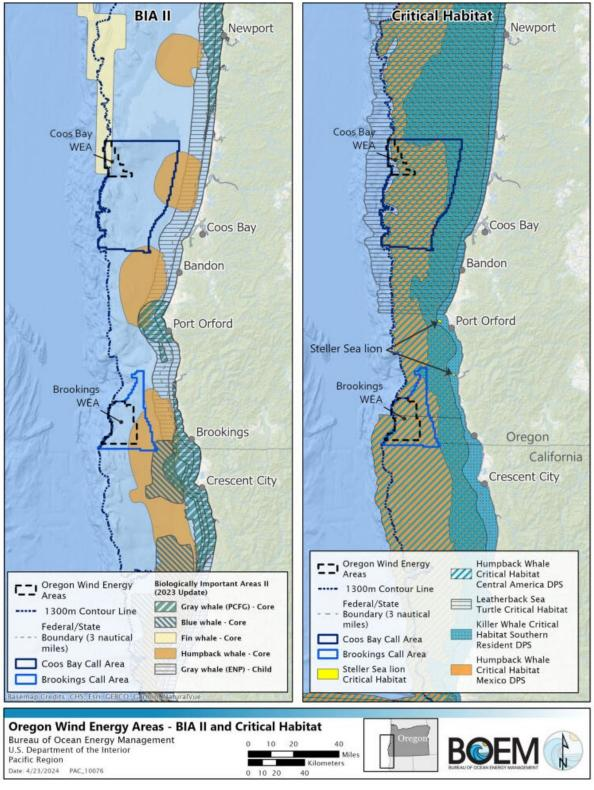


Figure 3-4 Critical Habitat, and Core Biologically Important Areas for Marine Mammals and Leatherback Sea Turtles Relative to Oregon WEAs

Source: Carretta et al. 2023; Calambokidis et al. 2024

# 3.4.2 Impacts of the Proposed Action

The potential impacts for marine mammals and sea turtles associated with the Proposed Action include noise from HRG and geotechnical surveys, the potential for collision with project-related vessels, and potential entanglement in mooring systems associated with the installation of a met buoy.

BOEM recommends lessees incorporate BMPs into their SAPs and COPs to minimize any potential impacts. These have been developed through years of conventional energy operations and refined through BOEM's renewable energy program and consultations with NMFS, including vessel strike avoidance BMPs, visual monitoring, and shutdown and reporting. These BMPs, which will minimize or eliminate potential effects from site assessment and site characterization activities to protected marine mammal and sea turtle species, are in Appendix D.

In compliance with Section 7 of the ESA, BOEM will consult with NMFS regarding the potential impacts of the Proposed Action to ESA-listed species. The analysis presented below will be reflected in the consultation with NMFS.

# 3.4.2.1 Vessel-based HRG Surveys

For a sound to affect marine species, it must be able to be heard by the animal. Effects on hearing ability or disturbance can result in impacts to important biological behaviors such as migration, feeding, resting, communication, and breeding. Baleen whales hear lower frequencies; sperm whales, beaked whales and dolphins hear mid-frequencies; porpoise hear high frequencies (Table 3-5); seals hear frequencies from 50 Hz to 86 kHz; sea lions hear frequencies from 60 Hz to 39 kHz (NMFS 2016; 2018). Sea turtles are low frequency hearing specialists with a range of maximum sensitivity between 100 and 800 Hz (Bartol and Ketten 2006; Bartol et al. 1999; Lenhardt 1994; 2002; Ridgway et al. 1969) (Table 3-5).

The assessment of potential hearing effects in marine mammals is based on NMFS' technical guidance for assessing acoustic impacts, defined as Permanent Threshold Shift (PTS) and Temporary Threshold Shift (TTS) (NMFS 2018) (Table 3-5). PTS results in permanent hearing loss while TTS is a temporary loss in hearing function related to the exposure level and durations. The methodology developed by the U.S. Navy is currently thought to be the best available data to evaluate the effects of exposure to survey noise by sea turtles that could result in physical effects (NMFS 2021; U.S. Navy 2017) (Table 3-5).

Table 3-5: Impulsive Acoustic Thresholds Identifying the Onset of PTS and TTS for Marine Mammals and Sea Turtle Species

Hearing Group	Generalized Hearing	Permanent Threshold	Temporary Threshold
	Range	Shift Onset	Shift Onset
Low frequency (e.g., Baleen	7 Hz to 35 kHz	219 dB Peak	213 dB Peak
Whales)	7 112 to 33 K112	183 dB cSEL	179 dB cSEL
Mid-frequency (e.g., Dolphins and	150 Hz to 160 kHz	230 dB Peak	224 dB Peak
Sperm Whales)	130 HZ (0 100 KHZ	185 dB cSEL	178 dB cSEL
High fraguency (o.g. Dornaica)	275 Hz to 160 kHz	202 dB Peak	148 dB Peak
High frequency (e.g., Porpoise)	273 HZ (U 100 KHZ	155 dB cSEL	153 dB cSEL
Phocid pinnipeds (True Seals)	50 Hz to 86 kHz	218 dB Peak	212 dB Peak
(underwater)	30 HZ (0 80 KHZ	185 dB cSEL	181 dB cSEL

Hearing Group	Generalized Hearing Range	Permanent Threshold Shift Onset	Temporary Threshold Shift Onset	
Otariid pinnipeds (Sea Lions and	60 Hz to 39 kHz	232 dB Peak	226 dB Peak	
Fur Seals)	00 HZ (0 39 KHZ	203 dB cSEL	199 dB cSEL	
Sea Turtles	30 Hz to 2 kHz	230 dB Peak	226 dB Peak	
Sea furties	30 HZ (0 Z KHZ	204 dB cSEL	189 dB cSEL	

cSEL = cumulative sound exposure level dB = decibels

Hz = hertz kHz = kilohertz

Sources: mammals: NMFS (2018); sea turtles: U.S. Navy (2017)

Source levels and frequencies of HRG equipment were measured under controlled conditions and represent the best available information for HRG sources (Crocker and Fratantonio 2016). Using 19 HRG source levels (excluding side-scan sonars operating at frequencies greater than 180 kHz, and other equipment that is unlikely to be used for data collection/site characterization surveys associated with offshore renewable energy) with NOAA's sound exposure spreadsheet and HRG Level B calculator tools, injury (PTS) and disturbance ranges were calculated for listed species. To provide the maximum impact scenarios, the highest power levels and most sensitive frequency setting for each hearing group were used. A geometric spreading model, together with calculations of absorption of high frequency acoustic energy in sea water, when appropriate, was used to estimate injury and disturbance distances for listed marine mammals. The spreadsheet and geometric spreading models do not consider the tow depth and directionality of the sources; therefore, these are likely overestimates of actual injury and disturbance distances. All sources were analyzed at a tow speed of 2.315 m/s (4.5 kn), based on the same activities in the Atlantic (Baker and Howson 2021).

Using physical criteria about various HRG sources, such as source level, transmission frequency, directionality, beamwidth, and pulse repetition rate, Ruppel et al. (2022) divided marine acoustic sources into four tiers that could inform regulatory evaluation. Tier 4 includes most high resolution geophysical, oceanographic, and communication/tracking sources, which are considered unlikely to result in incidental take of marine mammals and therefore termed *de minimis*. The majority of acoustic sources under this Proposed Action fall into this *de minimis* category, as evidenced in the analysis below. Best Management Practices (Appendix D) are therefore applicable to only those acoustic sources that are shown to present a risk of disturbance to protected species, i.e., CHIRP sub-bottom profilers, boomers, sparkers, and MBES operating below 160 kHz.

<u>Potential for injury</u>: For marine mammal species expected to occur in the Proposed Action Area, PTS distances are generally small ranging from 0 to 47 m (0 to 154 ft). The largest possible PTS distance is 251.4 m (825 ft) for porpoise species, only when the 100 kHz multibeam echosounder is used (Table 3-6). However, this range is likely an overestimate since it assumes the unit is operated in full power mode and that it is an omnidirectional source. Additionally, the range does not take the absorption of sound over distance into account.

PTS exposure thresholds (calculated for 204 cSEL and 23 dB peak criteria) (U.S. Navy 2017) are higher for sea turtles than for marine mammals. Based on the PTS exposure thresholds for sea turtles, HRG sound source levels are not likely to result in PTS. The predicted distances from these mobile sound sources indicate the sound sources are transitory and have no risk of exposure to levels of noise that could result in PTS for sea turtles (NMFS 2021).

Table 3-6: Permanent Threshold Shift Exposure Distances (in Meters) for Marine Mammal Hearing Groups from Mobile HRG Sources Towed at 4.5 Knots

a. mobile, impulsive, intermittent sources

HRG Source	Highest Source Level (dB re 1 μPa)	Low Frequency (e.g., Baleen Whales) <sup>1</sup>	Mid-Frequency (e.g., Dolphins, Sperm Whales) <sup>1</sup>	High Frequency (e.g., Porpoise)	Phocids (True Seals)	Otariids (Sea Lions, Fur Seals)	Sea Turtles
Boomers, Bubble Guns (4.3 kHz)	176 dB SEL, 207 dB RMS, 216 peak	0.3	0	5	0.2	0	0
Sparkers (2.7 kHz)	188 dB SEL, 214 dB RMS, 115 peak	12.7	0.2	47.3	6.4	0.1	0
CHIRP Sub- Bottom Profilers (5.7 kHz)	193 dB SEL, 209 dB RMS, 214 peak	1.2	0.3	35.2	0.9	0	NA

b. mobile, non-impulsive, intermittent sources

Mobile, Impulsive, Intermittent HRG Sources	Highest Source Level (dB re 1 μPa)	Low Frequency (e.g., Baleen Whales) <sup>1</sup>	Mid- Frequency (e.g., Dolphins, Sperm Whales) <sup>1</sup>	High Frequency (e.g., Porpoise)	Phocids (True Seals)	Otariids (Sea Lions, Fur Seals)	Sea Turtles
Multibeam echosounder (100 kHz)	185 dB SEL, 224 dB RMS, 228 peak	0	0.5	251.4*	0	0	NA
Multibeam echosounder (>200 kHz)	182 dB SEL, 218 dB RMS, 223 peak	NA	NA	NA	NA	NA	NA
Side-scan sonar (>200 kHz)	184 dB SEL, 220 dB RMS, 226 peak	NA	NA	NA	NA	NA	NA

<sup>&</sup>lt;sup>1</sup> PTS injury distances for listed marine mammals were calculated with NOAA's <u>sound exposure spreadsheet</u> <u>tool</u> using sound source characteristics for HRG sources in Crocker and Fratantonio (2016).

NA = not applicable due to the sound source being out of the hearing range for the group RMS = root mean square SEL = sound exposure level

<u>Potential for disturbance</u>: Using the same sound sources as for the PTS analysis, the disturbance distances to 160 dB re 1  $\mu$ Pa RMS for marine mammals and 175 dB re 1  $\mu$ Pa RMS for sea turtles were calculated using a spherical spreading model (20 LogR). These results describe maximum disturbance exposures for protected species to each potential sound source (Table 3-7).

The disturbance distances depend on the equipment and the species present. The range of disturbance distances for all protected species expected to occur in the Proposed Action Area is from 40 to 502 m

<sup>\*</sup> This range is conservative as it assumes full power, an omnidirectional source, and does not consider absorption over distance.

(131 to 1,647 ft), with sparkers producing the upper limit of this range. Disturbance distances to protected species are conservative, as explained above, and any behavioral effects will be intermittent and short in duration.

Table 3-7: Maximum Disturbance Distances (in Meters) for Marine Mammal Hearing Groups from Mobile HRG Sources Towed at 4.5 Knots

a. mobile, impulsive, intermittent sources

HRG Source	Low Frequency (e.g., Baleen Whales) <sup>1</sup>	Mid-Frequency (e.g., Dolphins and Sperm Whales) <sup>1</sup>	High Frequency (e.g., Porpoise)	Phocids (True Seals)	Otariids (Sea Lions and Fur Seals)	Sea Turtles
Boomers, Bubble Guns (4.3 kHz)	224	224	224	224	224	40
Sparkers (2.7 kHz)	502	502	502	502	502	90
CHIRP Sub- Bottom Profilers (5.7 kHz)	282	282	282	282	282	50

b. mobile, non-impulsive, intermittent sources

Mobile, Impulsive, Intermittent HRG Sources	Low Frequency (e.g., Baleen Whales) <sup>1</sup>	Mid-Frequency (e.g., Dolphins and Sperm Whales) <sup>1</sup>	High Frequency (e.g., Porpoise)	Phocids (True Seals)	Otariids (Sea Lions and Fur Seals)	Sea Turtles
Multibeam echosounder (100 kHz)		370	370	NA	NA	NA
Multibeam echosounder (>200 kHz)	NA	NA	NA	NA	NA	NA
Side-scan sonar (>200 kHz)	NA	NA	NA	NA	NA	NA

Disturbance distances for listed marine mammals were calculated with NOAA's <u>Associated Level B</u> <u>Harassment Isopleth Calculator</u> using sound source characteristics for HRG sources in Crocker and Fratantonio (2016).

NA = not applicable due to the sound source being out of the hearing range for the group.

#### 3.4.2.2 AUV-based HRG Surveys

Instead of mounted on vessel hulls, or towed behind vessels, HRG equipment may be deployed on AUVs to conduct site characterization surveys. These surveys may or may not make use of underwater transponder positioning (UTP) systems. UTP systems include an array of transponders placed temporarily on the seabed that communicate with AUVs to improve positioning accuracy. Typical AUV and UTP specifications are described in Appendix F. Level B disturbance is expected within 45-48 m of the AUV and UTP for marine mammals and within 9 m for sea turtles. Since the AUVs and UTPs are used intermittently for a few seconds at a time, impacts to marine mammals and sea turtles from UTPs are expected to be discountable.

#### 3.4.2.3 Geotechnical Surveys

Geotechnical surveys (vibracores, piston cores, gravity cores) related to offshore renewable energy activities are typically numerous, but brief, sampling activities that introduce relatively low levels of sound into the environment. General vessel noise is produced from vessel engines and dynamic positioning to keep the vessel stationary while equipment is deployed, and sampling is conducted. Recent analyses of the potential impacts to protected species exposed to noise generated during geotechnical survey activities determined that effects to protected species from exposure to this noise source are extremely unlikely to occur (NMFS 2021).

### 3.4.2.4 Project-related Vessel Traffic

Vessel strikes pose a threat to the West Pacific population of leatherback sea turtles. Of leatherback strandings documented in central California between 1981 and 2016, 11 were determined to be the result of vessel strikes (7.3% of total; NMFS unpublished data). The range of the West Pacific population overlaps with many high-density vessel traffic areas, and it is possible that the vast majority of vessel strikes are undocumented. However, information on leatherback vessel strikes for other locations is not available (NMFS and USFWS 2020a). While some risk of a vessel strike exists for large whales in all the U.S. West Coast waters, 74% of blue whale, 82% of humpback whale, and 65% of fin whale known vessel strike mortalities occur in the shipping lanes in the southern California Bight and outside the San Francisco Bay Area, with less than 1% of total mortality for all species occurring in Oregon waters (Rockwood et al. 2017).

The number of vessel trips for surveys within the Proposed Action Area is a conservative estimate (Table 2-4), meaning that BOEM included a higher number of trips than likely in its estimate. If future consultation with NMFS, U.S. Fish and Wildlife Service (USFWS), or other State or Federal agency results in vessel speed requirements, BOEM will work with the Oregon Department of Land Conservation and Development (DLCD) staff to ensure that any new requirements remain consistent and do not diminish the level of resource protection provided by this requirement.

Best Management Practices for Vessel Strike Avoidance and Injured/Dead Protected Species Reporting (Appendix D) are meant to minimize the risk of vessel strikes to protected species. These include

- immediate operator reporting of a vessel strike of any ESA-listed marine animal;
- reporting observations of injured or dead protected species;
- having qualified PSOs on board (or dedicated crew) to monitor a vessel strike avoidance zone for protected species;
- steering a course away from any whale detected within 500 m of the forward path of any vessel; or stopping the vessel to avoid striking protected species.

If a sea turtle is sighted within the operating vessel's forward path, the vessel operator must slow down to 6 kn (unless unsafe to do so) and steer away as possible. Crews must report sightings of any injured or dead protected species (marine mammals and sea turtles) immediately, regardless of whether the injury or death is caused by their vessel, to the West Coast Stranding Hotline. In addition, if it was the operator's vessel that collided with a protected species, the Bureau of Safety and Environmental Enforcement (BSEE) must be notified within 24 hours of the strike. Lessees will also be directed to NMFS' Marine Life Viewing Guidelines, which highlight the importance of these BMPs for avoiding impacts to mother/calf pairs (<a href="https://www.fisheries.noaa.gov/topic/marine-life-viewing-guidelines#guidelines-&-distances">https://www.fisheries.noaa.gov/topic/marine-life-viewing-guidelines#guidelines-&-distances</a>).

Additionally, wherever available, lessees will ensure all vessel operators check for daily information regarding protected species sighting locations. These media may include, but are not limited to: Channel 16 broadcasts, whalesafe.com, and the Whale/Ocean Alert App.

Although the project-related vessel traffic would increase the overall vessel traffic and risk of collision with protected marine mammal and sea turtle species in the Proposed Action Area, vessels associated with vessel strikes on the U.S. West Coast do not have mandated vessel strike avoidance protocols. BOEM's BMPs align with recommended types of enhanced conservation measures to decrease ship strike mortality (Rockwood et al. 2017). Similar activities have taken place since at least 2012 in association with BOEM's renewable energy program in the Atlantic OCS, following similar BMPs, and there have been no reports of any vessel strikes of marine mammals and sea turtles. BOEM believes that impacts to protected species from vessel interactions will be negligible because of vessel strike avoidance BMPs, as well as reporting requirements (Appendix D).

# 3.4.2.5 Entanglement or Entrapment

Most entanglements are never observed, but there are many cases of entangled whales with unidentified gear (International Whaling Commission 2016). There are reports of large whales (including humpback, right, and fin whales) interacting with anchor moorings of yachts and other vessels, towing small yachts from their moorings or becoming entangled in anchor chains, sometimes with lethal consequences (Benjamins et al. 2014; Harnois et al. 2015; Love 2013; Richards 2012; Saez et al. 2021). Animals may swim into moorings accidentally or actively seek out anchor chains or boats as a surface to scratch against (Benjamins et al. 2014).

Reviews of entanglements of large whales and sea turtles have resulted in recommendations to reduce the risk of entangling animals (International Whaling Commission 2016), some of which are practicable for marine industries in general. General recommendations to reduce entanglement risks include reduced number of buoy lines and no floating lines at the surface, which have a high risk of interacting with turtles and whales that spend a good deal of time at the surface of the water. Other recommendations include reducing the amount of slack in line, and using sinking lines, rubber-coated lines, sheaths, chains, acoustic releases, weak links, and other potential solutions to lower entanglement risk.

Including the multiple met buoys deployed along the Northeast Atlantic coast associated with site assessment activities and PNNL's LiDAR buoys in California, no incidents of entanglement have been reported to date. BOEM continues to work with lessees and requires the use of the best available mooring systems, using the shortest practicable line lengths, anchors, chain, cable, or coated rope systems, to prevent or reduce to discountable levels any potential entanglement of marine mammals and sea turtles. BOEM reviews each buoy design to ensure that reasonable low risk mooring designs are used. Potential impacts on protected marine mammal species from entanglement related to buoy operations are thus expected to be discountable.

Lost or derelict fishing gear may become entangled in the met buoy lines and present an entanglement risk to protected species. Approximately twelve met buoys total for the two lease areas may be deployed as part of the Proposed Action. From 1982 to 2017, direct entanglements in fishing gear were most attributed to unidentifiable gear, netting, and pot/traps (Saez et al. 2021). Changes in gillnet fishing regulations helped address the 1980s increase, which was primarily gray whales entangled with gillnets (Saez et al. 2021). Considering the general inshore deployment (~200 ft water depth) and weight of pot traps, it is unlikely that these will be moved in such a way as to become entangled in met buoy lines and present an entanglement risk to protected species. Risk of secondary entanglement related to buoy deployment and operations are thus expected to be discountable.

Any potential displacement of fishing effort, as a result of leasing and site characterization and site assessment activities, are described in section 3.7 and are expected to be limited in spatial scope, considering existing fishing grounds, and short-term. Entanglement impacts to marine mammals and sea turtles, as a result of displaced fishing effort, are expected to be discountable.

Moon pool usage presents a potential for marine mammals and sea turtles to become entrapped. Although moon pools have not been proposed for use offshore Oregon, they may be used to deploy and/or retrieve AUVs. There is no known record of entrapment of protected species in the moon pools in the Pacific. The limited occurrence of sea turtles in Oregon waters, as well as BOEM's BMPs described in Appendix D, reduce the potential impact from moon pools to discountable levels.

#### 3.4.2.6 Impacts to Critical Habitat

Effective May 21, 2021, NMFS issued an updated final rule to designate critical habitat for the endangered Central America DPS and the threatened Mexico DPS of humpback whales (NMFS 2021). Critical habitat for these DPSs serve as feeding habitat and contain the essential biological feature of humpback whale prey. Critical habitat for the Central America DPS of humpback whales contains approximately 48,521 nmi² of marine habitat in the North Pacific Ocean within the portions of the California Current Ecosystem off the coasts of Washington, Oregon, and California. Specific areas designated as critical habitat for the Mexico DPS of humpback whales contain approximately 116,098 nmi² of marine habitat in the North Pacific Ocean, including areas within portions of the eastern Bering Sea, Gulf of Alaska, and California Current Ecosystem. The Oregon WEAs overlap with offshore portions of humpback whale critical habitat where, if humpback whales are present, they are generally present in lower numbers compared to the core feeding areas in shallower water closer to shore (Calambokidis 2022, pers. Comm.; Figure 3-4). Any displacement of prey species as a result of vessel transits and surveys conducted as part of the Proposed Action is anticipated to be short-term and temporary and is not anticipated to destroy or adversely modify critical habitat.

The Eastern U.S. stock of Steller sea lions is not listed under the ESA (78 FR 66140) and is not considered depleted under the MMPA. NMFS is currently reviewing existing Steller sea lion critical habitat to consider any new and pertinent sources of information since the 1993 designation, including the delisting of the eastern DPS. Rookeries at Long Brown Rock, Seal Rock, and Pyramid Rock offshore Port Orford and Gold Beach, respectively, are still designated as critical habitat for Steller sea lions (59 FR 30715). The Proposed Action is anticipated to be short-term and temporary and is not expected to restrict access to or use of these rookeries, nor destroy or adversely modify critical habitat.

Critical habitat (feeding) for leatherback sea turtles stretches along the California coast from Point Arena to Point Arguello east of the 3,000-meter depth contour; and 25,004 mi² (64,760 km²) stretching from Cape Flattery, Washington to Cape Blanco, Oregon east of the 2,000-m depth contour. The Coos Bay WEA overlaps with a small portion of critical habitat for leatherback sea turtles (Figure 3-4). Very few leatherback sightings have been made in the vicinity of the WEA (NMFS 2012) and any displacement of prey species due to vessel transits and surveys conducted as part of the Proposed Action are anticipated to be short-term and temporary and are not anticipated to destroy or adversely modify critical habitat.

#### Conclusion

BOEM places stipulations in leases that protect the environment during the proposed activities, including stipulations resulting from consultations required under other Federal statutes (Appendix D). Due to these stipulations and the nature of the proposed activities, the impacts to critical habitat and protected marine mammal and sea turtle species from site assessment and site characterization activities related to noise from HRG and geotechnical surveys, collisions with project-related vessels, and entanglement in met buoy moorings are anticipated to be **negligible**.

BOEM will evaluate actual HRG survey equipment proposed for use when any future survey plan is submitted in support of any site characterization activities that may occur in the WEAs, and BOEM will continue to reevaluate the BMPs as new information becomes available.

The incremental impacts under the Proposed Action as a result of the above-mentioned individual IPFs will result in **negligible** impacts for marine mammals and sea turtles and do not add significantly to impacts from ongoing and planned actions, which are expected to be several times greater than the incremental impacts of the Proposed Action alone.

### 3.4.3 No Action Alternative

Marine mammals and sea turtles in the Proposed Action Area are subject to a variety of ongoing anthropogenic impacts that overlap with the Proposed Action including collisions with vessels (ship strikes), entanglement, fisheries bycatch, anthropogenic noise, disturbance of marine and coastal environments, effects on benthic habitat, and climate change (Carretta et al. 2023; NMFS and USFWS 2020a; 2020b). Climate change has the potential to impact the distribution and abundance of marine mammal prey due to changing water temperatures, ocean currents, and increased acidity (Meyer-Gutbrod et al. 2021; Sydeman et al. 2015). Additionally, bottom trawling and benthic disruption have the potential to result in impacts on prey availability and distribution.

Under this alternative, commercial leases and grants would not be issued in the Oregon WEAs and the negligible to minor impacts to marine mammals and sea turtles from the Proposed Action will not occur. However, BOEM expects ongoing activities and planned actions to have continuing regional impacts on marine mammal and sea turtle species over the timeframe considered in this EA.

# 3.5 **COASTAL AND MARINE BIRDS**

# 3.5.1 Affected Environment

The marine and coastal bird population off southern Oregon is both diverse and complex, being composed of as many as 170 species (eBird 2023). Of the many different types of birds that occur in this area, three groups are generally the most sensitive to the potential impacts of the Proposed Action: marine birds (e.g., grebes, alcids, gulls, terns, loons, albatrosses, storm-petrels, shearwaters, and cormorants), waterfowl (geese and ducks), and shorebirds (e.g., plovers and sandpipers). While some of these species breed in the area, others may spend their non-breeding or "wintering" period in the area or may simply pass through during migration. This analysis considers the Coos Bay and Brookings regions and their shorelines, the offshore cable routes, and WEAs.

Several bird species that have the potential to occur within the Proposed Action Area are protected by the State and/or Federal governments due to declining populations and/or habitats. In addition, all native birds within the area are protected by the Migratory Bird Treaty Act of 1918, which is enforced by the USFWS. Special-status marine and coastal bird species found within the vicinity of the proposed activities are in Table 3-8.

Table 3-8: Special-Status Marine and Coastal Birds Within or Near the Proposed Action Area

Common Name	Scientific Name	Federal Status	State Status
Brant	Branta bernicla	-	OSS
Harlequin Duck	Histrionicus histrionicus	-	OSS
Black Oystercatcher	Haematopus bachmani	BCC	OSS
Western Snowy Plover	Charadrius nivosus nivosus	T, BCC	Т
Marbled Godwit	Limosa fedoa	BCC	-

Common Name	Scientific Name	Federal Status	State Status
Red Knot	Calidris canutus	BCC	-
Rock Sandpiper	Calidris ptilocnemis	-	OSS
Lesser Yellowlegs	Tringa flavipes BCC		-
Willet	Tringa semipalmata	BCC	-
Marbled Murrelet	Brachyramphus marmoratus	Т	Е
Scripps's Murrelet	Synthliboramphus scrippsi	BCC	-
Ancient Murrelet	Synthliboramphus antiquus	BCC	-
Cassin's Auklet	Ptychoramphus aleuticus	BCC	-
Tufted Puffin	Fratercula cirrhata	BCC	OSS-C
Western Gull	Larus occidentalis	BCC	-
California Least Tern	Sternula antillarum browni	Е	E
Caspian Tern	Hydroprogne caspia	-	OSS
Laysan Albatross	Phoebastria immutabilis	BCC	-
Black-footed Albatross	Phoebastria nigripes	ВСС	-
Short-tailed Albatross	Phoebastria albatrus	Е	Е
Fork-tailed Storm-Petrel	Hydrobates furcatus	-	OSS
Leach's Storm-Petrel	Hydrobates leucorhous	-	OSS
Murphy's Petrel	Pterodroma ultima	BCC	-
Hawaiian Petrel	Pterodroma sandwichensis	Е	-
Cook's Petrel	Pterodroma cookii	BCC	-
Buller's Shearwater	Ardenna bulleri	BCC	-
Pink-footed Shearwater	Ardenna creatopus	BCC	-
Brandt's Cormorant	Urile penicillatus BCC		-
Brown Pelican	Pelecanus occidentalis	DE	E

<u>Status</u>: E = Endangered T = Threatened DE = Delisted (formerly Endangered) C = Candidate BCC = Bird of Conservation Concern OSS = Oregon Sensitive Species OSS-C = OSS-Critical

# 3.5.2 Impacts of the Proposed Action

This section discusses the potential impacts of routine events associated with the preferred alternative on marine and coastal birds. IPFs for marine and coastal birds include (1) active acoustic sound sources, (2) vessel and equipment noise and vessel traffic, (3) underwater noise, (4) vessel attraction, (5) disturbance to nesting or roosting, (6) disturbance to feeding or modified prey abundance, (7) aircraft traffic and noise from surveys, (8) met buoys, (9) trash and debris, and (10) accidental fuel spills.

### Active Acoustic Sound Sources

The primary potential for impact to marine and coastal birds from active acoustic sound sources is to marine birds and waterfowl that dive below the water surface and are exposed to underwater noise (Turnpenny and Nedwell 1994), including the Marbled Murrelet as well as other alcids, loons, cormorants, storm-petrels, shearwaters, petrels, grebes, and sea ducks. Among the threatened and endangered species, Western Snowy Plovers are shorebirds that are unlikely to come into contact with HRG surveys. Marbled Murrelets are more likely to come into contact with HRG surveys, as they forage offshore and feed by diving. The Short-tailed Albatross and Hawaiian Petrel may occur in the area but generally feed by snatching prey from the sea surface. Only those species that dive are at risk of exposure to active acoustic sound sources since pulses are directed downward and are highly attenuated near the surface. In addition, active acoustic sound sources such as side-scan sonar and subbottom profilers are highly directive (e.g., downward, toward the seafloor), with beam widths as narrow

as a few degrees; this directivity and narrow beam width also diminishes the risk to bird species other than diving species. Because of these factors, other species of seabirds, waterfowl, and shorebirds would not be affected by active acoustic sound sources and are not discussed further for this IPF.

Birds have a relatively restricted hearing range for airborne noise, from a few hundred hertz to about  $10 \, \text{kHz}$  (Dooling et al. 2000). Data regarding bird hearing range for underwater noise is limited; however, a recent study using psychophysics found that Great Cormorants (*Phalacrocorax carbo*) learned to detect the presence or absence of a tone while submerged (Hansen et al. 2017). The greatest sensitivity was found at 2 kHz, with an underwater hearing threshold of 71 dB re 1  $\mu$ Pa RMS. The hearing thresholds are comparable to seals and toothed whales in the frequency band 1–4 kHz, which suggests that cormorants and other aquatic birds make special adaptations for underwater hearing and make use of underwater acoustic cues (Hansen et al. 2017).

Active acoustic sound sources usually have one or two (sometimes three) main operating frequencies. The frequency ranges for representative sources are 100 and 400 kHz for the side-scan sonar; 3.5, 12, and 200 kHz for the chirp sub-bottom profiler; and 240 kHz for the multibeam depth sounder. The low frequency underwater noise generated by several types of survey equipment (e.g., sub-bottom profilers) would fall within the airborne hearing range of birds, whereas noise generated by other types of survey equipment (e.g., side-scan sonar, depth sounders) is outside of their airborne hearing range, which may be more limited underwater, and should be inaudible to birds.

Some marine birds and waterfowl, including gulls, terns, pelicans, and sea ducks, either rest on the water surface or shallow-dive for only short durations. Most of these birds would be resting on the water surface in the area surrounding survey vessels or would be dispersed; therefore, they would not come into contact with the active acoustic sounds. However, those birds that shallow-dive could come into contact with active acoustic sounds, with the majority of the sound energy directed toward the seafloor. Therefore, the energy level that these diving birds could be exposed to would be for such a short time and have a lower sound energy that it would result in a negligible impact.

Diving marine birds and waterfowl such as alcids, loons, cormorants, storm-petrels, shearwaters, petrels, grebes, and sea ducks could be susceptible to active acoustic sounds generated from survey equipment, especially those species that would likely dive, rather than fly away from a vessel (e.g., grebes, loons, alcids, and some diving ducks). However, seismic pulses are directed downward and highly attenuated near the surface; therefore, there is only limited potential for direct impact from the low frequency noise associated with active acoustic sound sources to affect diving birds. In addition, active acoustic sound sources such as side-scan sonar and sub-bottom profilers are highly directive, with beam widths as narrow as a few degrees or narrower; the ramifications of this directionality include a lower risk of high-level exposure to diving birds that may forage close to (but lateral to) a survey vessel.

Investigations into the effects of acoustic sound sources on seabirds are extremely limited, however studies performed by Stemp (1985) and Lacroix et al. (2003) did not observe any mortality to the several species of seabirds studied when exposed to seismic survey noise; further, they did not observe any differences in distribution or abundance of those same species as a result of HRG survey activity. Based on the directionality of the sound and the low frequency equipment used for HRG surveys, it is expected that there would be no mortality or life-threatening injury and little disruption of behavioral patterns or other non-injurious effects of any diving marine birds or waterfowl from this acoustic impact, resulting in a negligible impact.

Vessel and Equipment Noise and Vessel Traffic

The primary potential impacts to marine and coastal birds from vessel traffic and noise are from underwater vessel and equipment noise, attraction to vessels and subsequent collision or entanglement,

disturbance to nesting or roosting, and disturbance to feeding or modified prey abundance (Schwemmer et al. 2011). Since all survey activities are performed from vessels, with the exception of those conducted via aircraft, most survey activities have the potential to impact marine and coastal birds from vessel traffic and the associated vessel and equipment noise.

#### **Underwater Noise**

The sound generated from individual vessels can contribute to overall ambient noise levels in the marine environment on variable spatial scales. As stated above, birds have a relatively restricted hearing range, from a few hundred hertz to about 10 kHz (Dooling et al. 2000) for airborne noise, with few data available regarding bird hearing range for underwater noise. The survey vessels would contribute to the overall noise environment by transmitting noise through both air and water. Underwater noise produced by vessels is a combination of narrow-band (tonal) and broadband sound. Tones typically dominate up to about 50 Hz, whereas broadband sounds may extend to 100 kHz. According to Southall (2005) and Richardson et al. (1995), vessel noise typically falls within the range of 100–200 Hz. Noise levels dissipate quickly with distance from the vessel. The underwater noise generated from the survey vessels would dissipate prior to reaching the coastline and the shore/beach habitats of shorebirds, including the threatened Western Snowy Plover. Because of the dissipation of underwater noise from survey vessels prior to reaching the shore/beach habitat, it is expected that underwater noise would produce negligible impacts to shorebird species, including the Western Snowy Plover.

Some marine birds—including gulls, terns, pelicans, albatrosses, shearwaters, and petrels, as well as the endangered Short-tailed Albatross and Hawaiian Petrel—either rest on the water surface, skim the water surface, or shallow-dive for only short durations. Because of these behaviors, members of these families would not come in contact with underwater vessel and equipment noise generated from HRG survey vessels, or the contact would be for such a short time that it would result in little disruption of behavioral patterns or other non-injurious effects. Therefore, impacts to these marine birds (including the Short-tailed Albatross, and Hawaiian Petrel) from vessel and equipment noise would be negligible.

Diving marine birds and waterfowl—including the Marbled Murrelet as well as alcids, loons, grebes, cormorants, storm-petrels, shearwaters, petrels, and sea ducks—could be susceptible to underwater noise generated from HRG survey vessels and equipment. Site assessment-related surveys typically use a single vessel. This level of vessel activity per survey event is not a significant increase in the existing vessel and equipment noise, the vessels are typically moving at slow speeds, and noise levels dissipate quickly with distance from the vessel. Therefore, impacts of underwater noise from survey vessels to the Marbled Murrelet and other diving marine birds and waterfowl are expected to be negligible.

#### **Vessel Attraction**

A single vessel is typically involved in a site assessment-related survey. This level of vessel traffic is not a significant increase over existing vessel traffic in nearshore or offshore waters. In addition, vessels performing surveys are relatively slow moving (approximately 7.4–11.1 km/hr [0–6 kn]), which allows for marine and coastal birds to easily move out of the way of survey vessels.

The potential for bird strikes on a vessel is not expected to be significant to individual birds or their populations. However, a number of marine bird species, including members of the gulls, terns, albatrosses, storm-petrels, shearwaters, petrels, pelicans, and alcids, are generally attracted to offshore rigs and vessels. The attraction of some of these bird species is due to light attraction at night (Black 2005; Montevecchi 2006; Montevecchi et al. 1999; Wiese et al. 2001b). However, some birds engage in ship following as a foraging strategy, especially with commercial or recreational fishing vessels. In addition, in an open environment like the ocean, objects are easy to detect and birds locate vessels easily from long distances and approach to investigate. Bird mortality has been documented as a result

of light-induced attraction and subsequent collision with vessels. Birds exhibiting this behavior are typically alcids and petrels, with bird strikes typically occurring at night and occasionally resulting in mortality (Black 2005). In addition, alcids may also dive to escape disturbance, increasing their potential for collision with a vessel or gear in the water. Vessels will have down-shielded lighting to minimize the potential light attraction of birds (typical mitigation measures are listed below and in Appendix D). However, even if Marbled Murrelets or other birds were attracted to the survey vessels or dove near a survey vessel, there is a very low potential for either vessel collision or entanglement, since the vessels are moving relatively slowly at less than 6 kn (< 11.1 km/hr) and the gear is towed from 1 to 3.5 m (3.3 to 11.5 ft) below the surface. There is no empirical evidence indicating that these types of marine and coastal birds could become entangled in HRG survey gear in spite of the potential for attraction to this gear. Given the low potential for collision or gear entanglement, the impacts are not expected to result in mortality or serious injury to individual birds and are therefore expected to have a negligible impact to these types of seabirds from vessel attraction.

Shorebirds including the Western Snowy Plover that reside along the shorelines are not known to be attracted to vessels. Therefore, there would not be any impacts to shorebirds from vessel attraction. The Short-tailed Albatross and Hawaiian Petrel are members of Family *Procellariidae*, which are highly pelagic, and could be attracted to survey vessels offshore. However, as discussed above for other pelagic bird families, there is a low potential of impact from vessel collision or gear entanglement; therefore, the impacts are expected to be negligible to individual birds and their populations, as the Short-tailed Albatross and Hawaiian Petrel are rarely present in the vicinity of the Oregon WEAs.

## Disturbance to Nesting or Roosting

There is the potential for impact to marine and coastal birds from the potential disturbance of breeding colonies by airborne noise from vessels and equipment (Turnpenny and Nedwell 1994). Most marine and coastal bird species nest and roost along the shore and on coastal islands. Survey vessels for renewable energy projects are expected to make daily round trips to their shore base.

If a vessel approached too close to a breeding colony, vessels could cause a disturbance to breeding birds, with the potential to adversely affect egg and nestling mortality. Surveys would not occur close enough to land to affect marine and coastal bird breeding colonies during survey activities. However, survey vessels are anticipated to transit from a shore base to offshore and return daily. The expectation is that this daily vessel transit would occur at one of the shore bases identified or at other established ports, which have established transiting routes for ingress and egress in the coastal areas and existing vessel traffic. Because of this existing vessel traffic, it is not anticipated that marine and coastal birds would roost in adjacent areas, or if they did already roost nearby, the addition of survey vessels would not significantly increase the existing vessel traffic such that there would be any noticeable effect. In addition, noise generated from the survey vessels and equipment would typically dissipate prior to reaching the coastline and the nesting habitats of coastal birds. Impacts of airborne vessel and equipment noise to nesting or roosting marine and coastal birds would be negligible.

The Western Snowy Plover is a ground nester along the shoreline. As discussed above, these taxa are not expected to nest in areas that would be disturbed by survey vessels transiting from port to offshore or coastal locations; therefore, there would be no impact to the nesting of these taxa. The Marbled Murrelet breeds inland in coastal old-growth forests and will not be impacted at their nesting sites. Short-tailed Albatross and Hawaiian Petrel do not breed near the Proposed Action Area; therefore, these species would not experience nesting impacts from survey activities.

### Disturbance to Feeding or Modified Prey Abundance

Marine and coastal birds require specialized habitat requirements for feeding (Kushlan et al. 2002). Survey vessel and equipment noise could cause pelagic bird species, including gulls, terns, jaegers, alcids, pelicans, storm-petrels, albatrosses, shearwaters, and petrels, to be disturbed by the survey vessel and equipment noise and relocate to alternative areas, which could result in a localized, temporary displacement and disruption of feeding. These alternative areas may not provide food sources (prey) or habitat requirements similar to that of the original (preferred) habitat and could result in additional energetic requirements expended by the birds and diminished foraging opportunity. However, it is expected that if these species temporarily moved out of the area it would be limited to a small portion of a bird's foraging range, and it would be unlikely that this temporary relocation would affect foraging success. Impacts to pelagic birds from disturbance associated with vessel and equipment noise would be negligible.

Coos Bay and the southern Oregon coastline are extremely important for transient shorebirds during both northbound and southbound migrations. Possible indirect impacts to marine and coastal birds from vessel and equipment noise may include relocation of some prey species, which is primarily linked to seasonality. During their annual migrations, a number of marine and coastal birds have specific stopover locations for species-specific foraging to accumulate fat reserves. Because of the noise produced from survey vessels, there is the potential for an indirect impact of modified prey abundance and distribution that migrating birds rely on for the accumulation of fat reserves to fuel their migration, which could result in additional energetic requirements for the migrating birds. However, it is unlikely that bird prey species would be affected by survey vessels to a level that would affect foraging success. As noted previously, surveys would not take place within coastal nearshore areas or within bays (e.g., Coos Bay). If prey species exhibit avoidance of the area in which a survey is performed, it is expected to be limited to a very small portion of a bird's foraging range and for a limited duration. Therefore, there is the potential for minor, temporary displacement of species from a portion of preferred feeding grounds during migration and minor, short-term displacement of marine and coastal bird species from non-critical activities during non-migration seasons resulting in minor impacts.

Western Snowy Plovers feed along the shoreline and would not be impacted by vessel and equipment noise. Marbled Murrelets and Brown Pelicans forage in nearshore waters and could be temporarily displaced from preferred foraging areas by transiting vessels. Short-tailed Albatrosses and Hawaiian Petrels are only present while on long-distance foraging trips or during the non-breeding season and would experience temporary displacement. This would be limited to a very small portion of a bird's foraging range. It is unlikely that this temporary relocation resulting from survey vessel noise would affect foraging success of Short-tailed Albatrosses and Hawaiian Petrels.

### Aircraft Traffic and Noise

Potential impacts to marine and coastal birds from aircraft traffic include noise disturbance and collision. Noises generated by project-related survey aircraft that are directly relevant to birds include airborne sounds from passing aircraft for both individual birds on the sea surface and birds in flight above the sea surface. Both helicopters and fixed-wing aircraft generate noise from their engines, airframe, and propellers. The dominant tones for both types of aircraft are generally below 500 Hz (Richardson et al. 1995) and are within the airborne auditory range of birds. Aircraft noise entering the water depends on aircraft altitude, the aspect (direction and angle) of the aircraft relative to the receiver, and sea surface conditions. The level and frequency of sounds propagating through the water column are affected by water depth and seafloor type (Richardson et al. 1995). Because of the expected airspeed (250 km/hr [135 kn]), noise generated by survey aircraft is expected to be brief in duration, and

birds may return to relaxed behavior within 5 minutes of the overflight (Komenda-Zehnder et al. 2003); however, birds can be disturbed up to 1 km (0.6 mi) away from an aircraft (Efroymson et al. 2000).

The physical presence of low-flying aircraft can disturb marine and coastal birds, including those on the sea surface as well as in flight. Behavioral responses to flying aircraft include flushing the sea surface into flight or rapid changes in flight speed or direction. These behavioral responses can cause collision with the survey aircraft. However, Efroymson et al. (2000) reported that the potential for bird collision decreases for aircrafts flying at speed greater than 150 km/h.

Considering the relatively low numbers of aerial surveys, along with the short duration of potential exposure to aircraft-related noise, physical disturbance, and potential collision to marine and coastal birds, it is expected that potential impacts from this activity would range from negligible to minor.

# Metocean Buoys

Potential impacts to marine and coastal birds from met buoys include noise disturbance/lighting, collisions, loss of habitat, and decommissioning. Noise and other disturbance generated by the installation or decommissioning of met buoys are expected to be short-term and localized, resulting in negligible impacts to birds. Because buoy height is anticipated to be up to approximately 12 m (40 ft) above the ocean surface, collisions with buoys are unlikely. Although seabirds, including terns, gulls, and cormorants may roost on buoys, roosting on buoys does not pose a threat to these birds. Thus, overall impacts to birds from met buoys are expected to be negligible. Although it is possible that Peregrine Falcons could use a tower as a perch to opportunistically prey on seabirds, this predation would be expected to have a negligible impact on birds overall.

Due to their excellent vision, birds flying during daytime hours are unlikely to collide with met buoys. However, birds that are night-flying or flying under other conditions that would impair their vision could potentially collide with met buoys, leading to injury or death. Managing the type of lighting present on the buoys can minimize collisions.

Because the met buoys would be 18–32 mi from the shoreline, the chances of birds colliding with the buoys would be rare, resulting in minor impacts on marine and coastal bird populations. Because the met buoys would be removed after the site assessment activities are concluded or at the end of the lease, any impacts on birds from the buoys would be temporary and thus negligible.

### Trash and Debris

Plastic is found in the surface waters of all the world's oceans and poses a potential hazard to marine birds through entanglement or ingestion (Laist 1987). The ingestion of plastic by marine and coastal birds can cause obstruction of the gastrointestinal tract, which can result in mortality. Plastic ingestion can also include blockage of the intestines and ulceration of the stomach. In addition, plastic accumulation in seabirds has also been shown to be correlated with the body burden of polychlorinated biphenyls (PCBs), which can cause lowered steroid hormone levels and result in delayed ovulation and other reproductive problems (Pierce et al. 2004).

Site characterization activities may generate trash comprising paper, plastic, wood, glass, and metal. Most trash is associated with galley and offshore food service operations. However, over the last several years, companies operating offshore have developed and implemented trash and debris reduction and improved handling practices to reduce the amount of offshore trash that could potentially be lost into the marine environment. These trash management practices include substituting paper and ceramic cups and dishes for those made of Styrofoam, recycling offshore trash, and transporting and storing supplies and materials in bulk containers when feasible, and have resulted in a reduction of accidental loss of trash and debris. In addition, all authorizations for shipboard surveys would include guidance for

marine debris awareness. The guidance would be similar to BSEE's Notice to Lessees (NTL) No. 2015-G03 ("Marine Trash and Debris Awareness and Elimination") or any NTL that supersedes this NTL. Therefore, the amount of trash and debris dumped offshore would be expected to be minimal, as only accidental loss of trash and debris is anticipated, some of which could float on the water surface. Therefore, impacts from trash and debris on marine and coastal birds, as generated by site characterization vessels or sampling and other site characterization related activities, would be negligible. See Appendix D for Best Management Practices to Minimize Marine Trash and Debris.

#### Impacts of Accidental Fuel Spills

If the accident occurred in nearshore waters, shorebirds (including Western Snowy Plovers), waterfowl, and coastal seabirds (such as alcids [including Marbled Murrelets] gulls, terns, loons, pelicans, cormorants, and grebes) could be impacted either directly or indirectly. Direct impacts would include physical oiling of individuals. The effects of oil spills on coastal and marine birds include the potential of tissue and organ damage from oil ingested during feeding and grooming from inhaled oil, and stress that could result in interference with food detection, predator avoidance, homing of migratory species, and respiratory issues.

Indirect effects could include oiling of nesting and foraging habitats and displacement to secondary locations. The potential of a vessel collision occurring is quite low, with the potential for a resultant spill even lower. Impacts to birds from accidents are unlikely; however, if they occur, there could be possible impacts on their food supply. Impacts to shorebirds, waterfowl, and marine bird species would range from negligible to minor depending on timing and location. Since the populations of the Western Snowy Plover and Marbled Murrelet are already in peril, if an accidental fuel spill occurred that affected any of these species or their food supply, there would be a moderate impact to these species since birds are very susceptible to oiling impacts.

If the accidental event occurred in offshore waters, fuel and diesel would float on the water surface. There is potential for oceanic and pelagic seabirds, such as alcids, storm-petrels, albatrosses, shearwaters, and petrels, to be directly and indirectly affected by spilled diesel fuel. Impacts would include oiling of plumage and ingestion (resulting from preening). Indirect impacts could include oiling of foraging habitats and displacement to secondary locations. The potential of a vessel collision occurring is quite low, with the potential for a resultant spill even lower. Impacts to oceanic and pelagic birds from a spill incident involving survey vessels within offshore waters would range from negligible to minor. However, since populations of Short-tailed Albatross and Hawaiian Petrel are already imperiled, if an accidental fuel spill occurred that affected them, there would be a moderate impact to that species since birds are susceptible to oiling impacts.

### Measures to Minimize Potential Adverse Impacts to Birds

To minimize the potential for adverse impacts on birds, BOEM has developed measures to reduce or eliminate the potential risks to or conflicts with specific environmental resources. If leases or grants are issued, BOEM may require the lessee to comply with these measures, as deemed appropriate at the time of review, through lease stipulations and/or as conditions of SAP approval. The following measures are intended to ensure that the potential for adverse impacts on birds is minimized, if not eliminated.

 The lessee will use only red flashing strobe-like lights for aviation obstruction lights and must ensure that these aviation obstruction lights emit infrared energy within 675–900 nanometers wavelength to be compatible with DOD night vision goggle equipment.

- Any lights used to aid marine navigation by the lessee during construction, operations, and decommissioning of a meteorological tower or buoys must meet USCG requirements for private aids to navigation (Form CG-2554: https://www.dcms.uscg.mil/forms/smdsearch4081/2554/).
- For any additional lighting not described in (1) or (2) above, the lessee must use such lighting only when necessary, and the lighting must be hooded downward and directed, when possible, to reduce upward illumination and illumination of adjacent waters.
- An annual report shall be provided to BOEM documenting any dead birds found on vessels and structures during site assessment and site characterization. The report must contain the following information: the name of species, date found, location, a picture to confirm species identity (if possible), and any other relevant information. Carcasses with Federal or research bands must be reported to the U.S. Geological Survey's Bird Band Laboratory, available at <a href="https://www.pwrc.usgs.gov/BBL/bblretry/">https://www.pwrc.usgs.gov/BBL/bblretry/</a>.
- Anti-perching devices must be installed on the met buoys to minimize the attraction of birds.

#### Conclusion

Overall, impacts to birds would be **negligible**. The construction, presence, and decommissioning of met buoys would pose minimal threats to birds. Loss of water column habitat, benthic habitat, and associated prey abundance are expected to have negligible impacts because of the small area affected by buoys. Impacts to birds in coastal waters from vessel traffic are expected to be negligible due to the amount of existing vessel traffic. Impacts on birds from site characterization surveys are expected to be negligible. Impacts to birds from trash or debris releases and from accidental fuel spills would be moderate for species that have special-status designations and are susceptible to spills, but since it is an accidental impact and unlikely to happen, the impact to birds in general are expected to be negligible. Potential noise impacts from met buoy deployment could have localized, short-term minor impacts on birds foraging near or migrating through the construction site, and noise impacts from decommissioning are expected to be negligible. The risk of collision with a met buoy would be negligible because of buoy height and distance from shore. Additionally, lessees operating on the OCS can reduce impacts to birds by following the Best Management Practices (Appendix D).

# 3.5.3 No Action Alternative

Coastal and marine birds in the geographic analysis area are subject to a variety of ongoing human-caused impacts that overlap with the Proposed Action, including fisheries bycatch in gillnet and other fisheries, oil spills, various contaminants, plastics pollution, anthropogenic noise, habitat destruction, introduced predators, disturbance of marine and coastal environments, and climate change. Many coastal and marine bird migrations cover long distances, and these factors can have impacts on individuals over broad geographical scales. Climate change has the potential to impact the distribution and abundance of coastal and marine bird prey due to changing water temperatures, ocean currents, and increased acidity.

Under this alternative, commercial leases and grants would not be issued in the Coos Bay and Brookings WEAs. However, BOEM expects other ongoing activities and planned actions to have continuing regional impacts on coastal and marine birds over the timeframe considered in this EA. Impacts from urban development and increasing air, vessel, and onshore traffic will continue to contribute to climate change and will have negative impacts on coastal and marine birds. Implementation of the No Action Alternative would not meaningfully reduce ongoing impacts to coastal and marine birds from existing and potential future actions. The largest ongoing contributors to impacts on coastal and marine birds and bats stem from habitat destruction, disturbance of marine and coastal environments, and commercial and recreational fishing activities, primarily through bycatch.

# 3.6 **SOCIOECONOMICS**

# 3.6.1 Affected Environment

The area of potential socioeconomic effects from site assessment and site characterization activities in the Oregon WEAs includes Coos and Curry counties and the Ports of Newport (Yaquina), Coos Bay, Port Orford, Brookings, Crescent City, and Humboldt (Eureka). This affected environment for socioeconomics was selected due to their proximity to the WEAs—within 88 mi or less of the Oregon WEAs (Figure 3-5) and the likelihood that activities associated with the Proposed Action will be based in their ports. Port facilities and capacity for supporting the activities, such as site assessments and site characterizations, are associated with the Proposed Action.

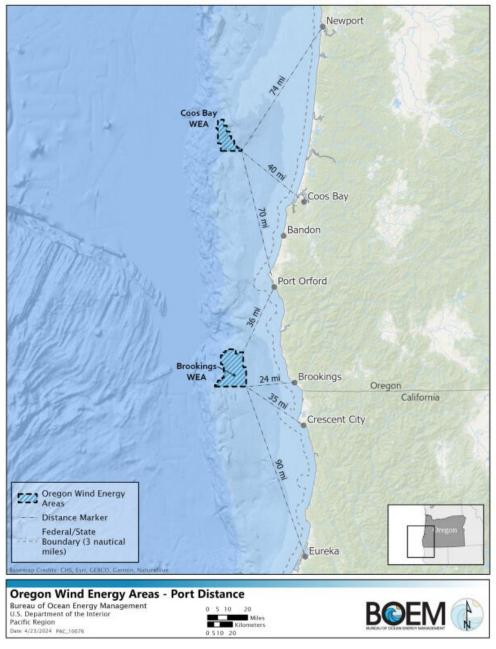


Figure 3-5: Ports < 88 Miles from the Brookings and Coos Bay WEAs

#### 3.6.1.1 Counties

**Coos County** has a total of 1,596 mi<sup>2</sup> located on Oregon's southern coast north of Curry County and south of Douglas County. It is known as a working-class area with community and Tribal roots (Smith and Masterson 2013). Coos Bay, Oregon's largest estuary and deepest bay on the Pacific Coast between Seattle and San Francisco, and the Coos Bay Rail, established in the 1800s, which connects regional manufacturers to the nation's rails system today, are important features of Coos County.

**Curry County** has a total of 1,627 mi<sup>2</sup> located on Oregon's southern coast north of Del Norte County, California and south of Coos County, Oregon. Curry County is a resource-based economy with connections to the Rogue River and Siskiyou National Forest. Recreational activities include windsurfing at Floras Lake, hiking forests and beaches, and sightseeing (Travel Curry County).

**Lincoln County** has a total of 980 mi<sup>2</sup> located on Oregon's northern coast north of Lane County and south of Tillamook County. Travel (primarily tourism), trade, health services and construction are the primary industries in Lincoln County (Bureau of Economic Analysis). Newport, situated within the County, is one of the two major fishing ports of Oregon (along with Astoria) and ranks in the top twenty of fishing ports in the U.S.

Coos, Curry, and Lincoln counties have smaller workforces, higher unemployment rates, and lower per capita income when compared to statewide data. Total employment is the lowest in Curry County. Coos, Curry, and Lincoln counties' population and labor statistics are detailed in Table 3-9.

Table 3-9: Population, Labor Force, and Emp	ployment Statistics
---	---------------------

Area	Population*	Labor Force Participation Rates	Total Employment*	Unemployment Rate	Per Capita Income*
Coos County	64,990	49.1%	18,020	4.4%	\$31,824
Curry County	23,447	43.7%	5,343	4.4%	\$34,302
Lincoln County	50,813	47.9%	13,733	4.1%	\$32,776
Oregon	4,240,137	62.3%	1,575,613	3.4%	\$37,816

Source: State of Oregon Employment Department, data for 2021; \*Census Quick Facts, Population data for 2022, Employment for 2021; Labor Force percentages from Morrissette (2022).

The total ocean economy provides a large portion of the total employment in Coos and Curry counties compared to the statewide data. The total ocean economy provides 3.4% in Lincoln County, which is similar to statewide data. NOAA (2022) defines the total ocean economy as all ocean economic activities—living resources, marine construction, ship and boat building, marine transportation, offshore mineral extraction, and tourism and recreation—within a defined U.S. geography.

Coos County ocean-related jobs make up 14% of employment, 18% of employment in Curry County, and 24% of employment in Lincoln County, compared to 2% statewide. Ocean economy wages per employee are well below the coastal statewide average in Curry and Lincoln counties and modestly below Coos County. Coos, Curry, and Lincoln counties' total ocean economy employment and wages are detailed in Table 3-10.

Table 3-10: Ocean Economy Employment and Wages

Area	% of Total Economy	Employed	% of total county employment*	Wages (\$ millions)	Wages per Employee
Coos County	14%	3,115	17%	\$99.3	\$31,900
Curry County	18%	1,133	21%	\$26.2	\$23,100
Lincoln County	24%	4,034	3.4%	\$114.0	\$28,300
Oregon	2%	39,481	3%	\$1,600	\$39,300

Source: NOAA 2022, data from 2020; \*total employment from Table 3-9 divided by ocean economy number of individuals employed.

Recreation and tourism are the primary ocean economy sectors in Coos, Curry, and Lincoln counties. Tourism and recreation included eating and drinking establishments, hotels, marinas, boat dealers and charters, campsites and RV parks, science water tours, and recreational fishing (NOAA 2022), which is further explained in section 3.8. The next highest ocean economy sector in "other" for Coos and Curry counties includes representation from marine construction, ship and boat building, offshore mineral extraction, or non-categorized data. In contrast, living resources is the next highest industry sector for Lincoln County. Living Resources includes commercial fishing, fish hatcheries, aquaculture, and seafood processing and seafood markets (NOAA 2022), which is further examined in section 3.7. Coos, Curry, and Lincoln counties' ocean economy sectors are detailed in Table 3-11.

Table 3-11: Ocean Economy by Sector in 2020

Area	Living Resources	Tourism & Recreation	Marine Transportation	Other**
Coos County	7.9%	77.4%	1.3%	13.4%
Curry County	*	89%	*	11%
Lincoln County	9.1%	88.2%	*	2.7%
Oregon	6.1%	54.7%	32.3%	6.8%

<sup>\*</sup>Indicates unavailable information

### 3.6.1.2 Ports

A lessee may use one of these six ports to perform activities associated with the Proposed Action, such as characterizing a lease site (e.g., installation of meteorological towers and meteorological buoys), conducting resource surveys (e.g., meteorological, and oceanographic data collection), or testing installation of various technology. This section describes and summarizes the location, facilities, vessel accommodations and restrictions (shoreside and marine), interests, and employment capacity for Newport (Yaquina), Coos Bay, Port Orford, Brookings, Crescent City, and Humboldt (Eureka) (See Table 3-12). Map figures for each port are in Appendix C.

<sup>\*\*</sup>Data classified as "other" contains information that is aggregated. Source: NOAA 2022

Table 3-12: Summary of Port Critical Components Often Associated with Vessels Carrying Out
Proposed Action Activities

Proposed Action Activities						
Port	Miles from WEA*	Vessel Restrictions	Vessel Accommodatio ns	Port Interests	Employed*	Impact Category
Port of Port Orford	70 from Coos Bay; 36 from Brookings	No shoreside capacity, vulnerable to southern storms, shallowness	None	Commercial (boats < 40 ft)	4 (FTE)	Negligible
Port of Brookings	23	Shallowness, jetties, narrow entrance, no maintenance facilities	Few	Recreational	7	Negligible
Port of Coos Bay	40	Conflict of industrial and privately owned uses, few maintenance facilities	Moderate to Moderate-High	Commercial, Recreation, and Industrial	31	Minor
Port of Newport (Yaquina Bay)	74	n/a	Moderate-High to High	Commercial, Recreational, Industrial, and Institutional**	28	Minor
Port of Crescent City	32	Shallowness, jetties, narrow entrance, no maintenance facilities	None	Recreation and Tourism	14 (FTE)	Negligible
Port of Humboldt Bay (Eureka)	88 from Brookings; 23 from "Lease areas OCS-P 0561 and OCS-P 0562" in California	Conflict of industrial and privately owned uses, few maintenance facilities, precarious channel conditions	Moderate to Moderate-High	Commercial, Recreation, and Industrial	6	Moderate

<sup>\*</sup>Employment figures are estimates from Port websites and staff directories.

Source: Individual port websites, including staff directories and Army Corps of Engineers

The Port of Port Orford, Oregon: Port Orford is on Oregon's coast, 250 mi south of the Columbia River and 390 mi north of San Francisco Bay. Port Orford facilities include almost three acres of dock area and two large-capacity hydraulic cranes for lifting boats from the water for repairs and/or storage and removing fish catches from boats. The turning basin at Port Orford is 340 ft long, 100 ft wide, and 16 ft deep. The extension to locally constructed breakwater is 550 ft long (USACE 2023). Port Orford is home to many commercial fishermen and used as a "harbor of refuge" during severe storms (USACE 2023). About 150 fishing and private boats, ranging from 20 to 40 ft in size, use the dock each year. Although not situated directly on the Port of Port Orford, the Oregon State University (OSU) Port Orford Field Station—part of OSU's coastwide Marine Studies Initiative—supports research such as SCUBA surveys, hook-and-line (catch and release) surveys of fish populations, and remote operated vehicles (ROV) and oceanographic monitoring (OSU). The Port of Port Orford has a five volunteer Commissioners Board, one general manager, and four part-time crane operators (Port of Port Orford).

### The Port of Brookings Harbor, Oregon

The Port District of Brookings Harbor covers an area of 400 mi<sup>2</sup> reaching from the mouth of the Chetco River to the Oregon-California border, north to the drainage of the Pistol River, and east to the Curry-Josephine County line. The navigation channel is 14 ft long and 120 ft deep. The turning basin is 650 ft

<sup>\*\*</sup>Institutional refers to both or either university and/or Federal government research physical (dock space or vessels) and or human capital.

long, 250 ft wide, 14 ft deep. Commercial boat basin access is 200 ft long, 100 ft wide, 12 ft deep (U.S. Army Corps).

The Port of Brookings has two large boat basins, one for commercial fishing boats and the other for sport boats, and a public boat launching ramp. There are four fish receiving docks and a sea-going barge dock for lumber loading and storage, as well as a U.S. Coast Guard Station and a privately owned marina. The Port of Brookings has over 502 moorage slips, more than 280 passable days per year, it is classified as a shallow-draft harbor, and has more than 31,000 bar crossings and 95,000 recreational users annually (Port of Brookings Harbor).

The Port of Brooking Harbor has a five volunteer Commissioners Board, which is responsible for all activities at the Port. The Port also employs six staff to manage the harbor, office, fuel dock, and beach front RV park (Port of Brookings Harbor).

#### The Port of Coos Bay, Oregon

The Port of Coos Bay is on the Oregon coast 200 mi south of mouth of Columbia River and 445 mi north of San Francisco Bay; it is about 13 mi long and 1 mi wide, with an area at high tide of about 15 mi<sup>2</sup>. The Port of Coos Bay has three channels: (1) from the Pacific Ocean to river mile 1, the channel is 700 ft wide and 47 ft deep; (2) from Coos Bay to Millington, there is a channel 2 mi long, 150 ft wide and 22 ft deep; and (3) from deep water in Coos Bay to Charleston, the channel is 3,200 ft long, 150 ft wide, and 17 ft deep (USACE 2023).

The Port of Coos Bay offers public access for fishing and harbor crafts and three lumber docks. It also owns a 200-ft dock on the Isthmus Slough, a barge slip, and two small-boat basins capable of mooring 250 fishing and recreation craft (U.S. Army Corps). Several industrial and private interests within the Port of Coos Bay are described below:

- North Bend and Empire (industrial) privately owned mill and lumber docks and oil terminals.
- North Split (industrial) T-dock and wood chip loading facility.
- Charleston (commercial) receipt of fresh fish and shellfish and a large seafood receiving and processing plant.
- Joe Ney Slough (private) floating moorage for mooring about 50 fishing vessels.
- Jordan Cove (industrial) 248 ft long dock for wood chip ships.

Oregon International Port of Coos Bay is designated a State Port, consequently members of the Board of Commissioners are appointed by the Governor and confirmed by the Oregon Senate for 4-year terms. There are 12 port staffers, 16 maria staff, including maintenance personnel in Charleston, and 18 staff supporting the adjacent Coos Bay Rail (Port of Coos Bay).

# The Port of Newport (Yaquina Bay), Oregon

The Port of Newport is located on the central Oregon coast in the City of Newport and encompasses approximately 59 mi<sup>2</sup>. The Port of Newport has an access channel is 2,035 ft long, 100 ft wide, and 10 ft deep (U.S. Army Corps). The Port of Newport has two berths: one is 435 ft long and the second one is 520 ft long, capable of serving ocean-going vessels at McLean Point on north side of bay. Port of Newport has a public wharf with 300 ft of frontage for servicing fishing boats and maintains 510 berths for mooring commercial and sport fishing vessels. On the south side of bay, about 1.2 mi above the entrance, the Port of Newport has constructed South Beach Marina with a 600-pleasure craft and shallow-draft fishing boat capacity. The marina provides shelter for 232 boats and is maintained by the Port of Newport to a depth of 10 ft. In collaboration with the Marine Science Center, OSU, maintains a

220-ft pier for docking large and small research vessels, as well as a 100-ft float for docking small boats above the port entrance (USACE 2023). The Port of Newport has robust staff compromised of several port managers, including those with specialized financial and operation roles, separate teams of commercial and recreational marina staff, RV park staff, international terminal staff, and at least two NOAA-employee liaisons (Port of Newport).

### **Crescent City Harbor, California**

Upon review of all ports within 88 mi of the WEAs, Crescent City in Del Norte County had the lowest ability to support activities associated with Proposed Action, and thereby is not included in the description. The Port of Crescent City has identified "supporting wind farm development" in their strategic plan (Crescent City Harbor District 2018), but it has little to no physical (infrastructure or geophysical) capacity and few socioeconomic abilities (e.g., harbor staffing) to support activities associated with the Proposed Action. Details about Crescent City Harbor activities and employment is available on their website. Details about the location and entrance channel are available on the <u>USACE</u> website.

### The Port of Humboldt Bay, California

The Port of Humboldt Bay (Humboldt Harbor) is on the northern California coast approximately 225 nm north of San Francisco and approximately 156 nm south of Coos Bay, Oregon. Humboldt Bay is the only harbor between San Francisco and Coos Bay with deep-draft channels large enough to permit the passage of large commercial ocean-going vessels. The Bar and Entrance Channel is approximately 8,500 ft long and 500 to 1,600 ft wide, with a congressionally authorized depth of 48 ft Mean Lower Low Water and an allowable over depth of 3 ft. The Humboldt Harbor oversees and promotes several projects and programs, such as dredging, retention and improvement of commercial fishing facilities, improvement of transportation and maritime facilities, pilotage licensing, Oil Spill Co-op coordination, shoreline protection projects, mariculture, and aquaculture. Humboldt Bay Harbor and Recreation and Conservation District has approximately six full time personnel (Humboldt Bay Harbor).

# 3.6.2 Impacts of the Proposed Action

#### *3.6.2.1 Counties*

Temporary increases in employment from Proposed Action activities, such as surveying, tower and buoy fabrication, and construction could occur in various local economies associated with onshore- and offshore-related industries in Coos, Curry and Lincoln counties, Oregon. However, BOEM expects any impacts to employment, population, and the local economies in and around these counties to be short-term, and imperceptible, and thus negligible. An analysis of similar projects on the east coast (BOEM 2014) found that the small number of workers (approximately 10–20 people) directly employed in site characterization surveys would be insufficient to have a perceptible impact on local employment and population.

The approximate number of workers directly employed could be measurable, but the benefits to the local economy in Curry County would be difficult to measure, especially when there are no ports that can adequately support the activities performed in a site characterization or assessment. Although, Coos County and Lincoln County have ports that can support the activities performed in a site characterization or assessment, the ports and counties have more than three times the amount of population, total ocean economy employees, and port staff represented in Curry County. Therefore, the overall beneficial impacts to the local economy, including labor, employment, and wages, would be negligible when taking into consideration the distribution of activities and the time frame over which they would occur in Coos and Lincoln counties.

#### 3.6.2.2 Ports

Proposed Action impacts on the Port of Port Orford and Brookings in Curry County, Oregon, and the Port of Crescent City in Del North County, California are negligible. These three ports have the lowest physical (infrastructure or geophysical) capacity and socioeconomic ability to support Proposed Action activities.

The Ports of Coos Bay, Newport, and Humboldt have suitable physical infrastructure or geophysical capacity for hosting maritime vessels frequently used in carrying out the Proposed Action. Coos Bay has the physical characteristics (i.e., a deep-draft navigation channel and available upland space) to serve various staging, operations and maintenance for floating offshore wind (McDonald, 2022). Trowbridge et al. (2022) notes that the Port of Coos Bay "represents the best option (across metrics) for supporting floating wind activities in Oregon." The Ports of Coos Bay and Newport have sufficient human capital to support additional vessels coming in and out of their ports, though the Port of Humboldt Bay does not. Therefore, impacts on employment, labor, and wages in the Port of Humboldt Bay are moderate.

The cumulative impact of leasing in the Oregon WEA and the California lease areas OCS-P 0561 and OCS-P 0562 could be moderate on the Port of Humboldt Bay. California lease area OCS-P 0561 is 23 mi from the Port of Humboldt Bay (Figure 3-6), which could heighten its use and attractiveness to vessels conducting surveying, tower and buoy fabrication, and other activities needed to carry out the Proposed Action in Oregon. Furthermore, the Port of Humboldt has already begun development as a terminal project aimed to "design and construct the site in such a way that it can serve multiple purposes either simultaneous with the offshore wind energy functions" (Humboldt Bay Harbor, Recreation and Conservation District 2023, Shields et al. 2023).

#### Conclusion

The Proposed Action would produce **negligible** impacts on employment and wages in Curry County and the Port of Port Orford and the Port of Brookings. The Proposed Action would have beneficial, short-term, and minor impacts on employment and wages in Coos County if site characterization and assessment use locally based employees, pay employees state-average wages, and use the Port of Coos Bay facilities (e.g., fuel, repair, storage, docking). The impact of the Proposed Action to the Port of Crescent City would be **negligible**. The Port of Humboldt Bay, the Port of Newport and Port of Coos Bay have the highest likelihood of hosting and serving vessels used for site assessment and characterization. The impacts on employment, labor, and wages are anticipated to be **minor**, beneficial, and unobtrusive in the Port of Newport.

# 3.6.3 No Action Alternative

Under this alternative, commercial leases and grants would not be issued in the Coos Bay or Brookings WEA. However, BOEM expects other activities and planned actions to have continuing regional impacts on economic activity over the timeframe considered in this EA. Impacts from urban development and increasing air, vessel, and onshore traffic will continue to contribute to climate change and will have negative impacts on the region's economy. Implementation of the No Action Alternative would not meaningfully reduce ongoing impacts to economic activities from existing and potential future actions.

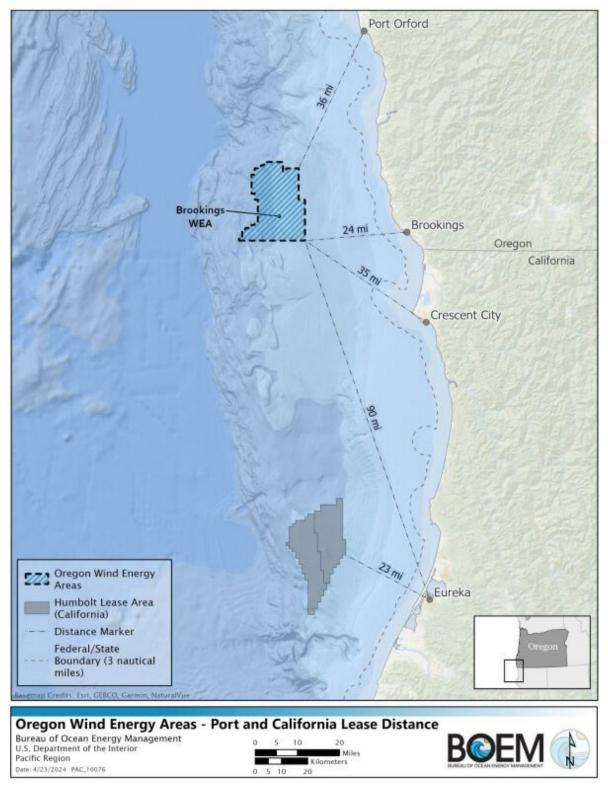


Figure 3-6: Distance Between Port of Humboldt and the Oregon and California WEAs

# 3.7 **COMMERCIAL FISHING**

# 3.7.1 Affected Environment

The waters offshore Oregon support numerous types of fishing, and stakeholders place high cultural and economic significance on these activities. The tables below summarize the importance of commercial fisheries for the ports in Oregon which are closest to the Oregon WEAs, specifically Newport (Yaquina), Coos Bay, and Brookings. Species of commercial interest in Oregon include groundfish, coastal pelagic species, crab, highly migratory species, salmon, shellfish, and shrimp. In 2021, commercial fishery landings and revenue were 51,948 metric tons and 74.6 million dollars for the Port of Newport, 10,073 metric tons and 43.2 million dollars for the Port of Coos Bay, and 5,472 metric tons and 18.7 million dollars for the Port of Brookings, respectively (Table 3-13). Table 3-14 describes the trends in fishing effort and vessel characteristics, and Table 3-15 describes Oregon commercial fisheries, gear types, and locations.

Table 3-13: Commercial Fishery Landings and Revenue for Oregon Port Areas, 2021

Port Areas in Oregon	Landed Weight (Metric Tons)	Dollars (Millions)
Newport	51,948	74.6
Coos Bay	10,073	43.2
Brookings	5,472	18.7
Total	144,055	205.4

Source: PacFIN 2022b

Table 3-14: Trends in Fishing Effort and Vessel Characteristics

Sector	Average Length of Haul	Main Geographic Area	Usual Depth (in fathoms)	Average Length (ft) of Vessel (2020)	Number of Vessels (2020)
Trawl, Bottom trawl	~3 hours	Astoria, OR; hotspots near Newport, OR and Fort Bragg, CA 0-100		70′	50
Trawl, Mid-water trawl, rockfish	~1.2–1.8 hours	Central WA to Central OR, concentrated on OR-WA border 50–100		87′	28
Trawl, Mid-water trawl, shoreside whiting	~2–2.5 hours	Concentrated near Newport, OR and Astoria, OR		93′	28
Trawl, Mid-water trawl, At-sea whiting- Catcher-processors	~2.5–3.3 hours	lat 48–47°N, lat 43°N 100–250		303′	10
Trawl, Mid-water trawl, At-sea whiting- Mothership	~2–2.5 hours	lat 47°N and lat 43°N	100–250	107′	15
Fixed gear, Pot, Open Access, Non-Catch Share	~15–40 pots per set	Majority between Astoria, OR and Fort Bragg, CA		35′	87
Fixed gear, Hook-and- line, Open Access, Non- Catch Share	~2,500 hooks per set	lat 48–32°N, dispersed evenly along coast, proportion of landings in the 48°N, 39°N, & 34°N latitudinal bins increased slightly.	Majority depth 150– 200 but up to 750	27′	528

Sector	Average Length of Haul	Main Geographic Area	Usual Depth (in fathoms)	Average Length (ft) of Vessel (2020)	Number of Vessels (2020)
Fixed gear, Pot, Limited Entry, Catch Share	~15–40 pots per set	Washington and Oregon, plus two areas of concentration off Fort Bragg and San Francisco, CA	100–600	59′	36
Fixed gear, Hook-and- line, Limited Entry, Catch Share	· ·	> 50% occurred in the 48°N latitudinal bin in 2017 and 2019; increased landings in the 46°N latitudinal bin 2017 to 2019; no landings south of 43°N after 2016.	Majority depth 200– 250 but up to 750	47'	33

<sup>1</sup> fathom = 6 feet.

Sources: Somers et al. 2022, FishEYE Web application: https://connect.fisheries.noaa.gov/fisheye/fisheyelandingpage.html.

**Table 3-15:** Oregon Commercial Fisheries, Gear Types, and Locations

Fishery	Gear Type	Washington	Oregon
Tuna	Mobile (troll/pole, hook, and line)	Generally near surface, 30–40 nm or more from shore	Generally near surface, 30 nm or more from shore at 50–100 up to 500–2,000 fathoms
Salmon	Mobile (troll, hook, and line)	10–180 fth from Canada to Oregon border	Breakers to 200 fathoms; sometimes up to 650 fathoms
Crab	Fixed (pot)	0–10 fth up to 90–100 fth; mostly sandy or mud bottom; Important Tribal issues here – only southernmost 38 mi open to all	Breakers to 130 fathoms and up to 700 in some years; around tops of canyons, high spots
Shrimp	Mobile (trawl)	30–150 fth; muddy, flat, soft bottom	30–150 fathoms; 90% in 60–140 fathoms; muddy, soft, flat bottom
Groundfish	Mobile (bottom and midwater trawl, hook, and line)	Surface to 700 fth; midwater trawl generally at 1,000 fth, but nets are not this deep	Breakers to 400–700 fathoms; 1,200 fathoms for midwater, but nets are not this deep
Black Cod (Sablefish)	Mobile (trawl); fixed (pots, long line)	100–500 fth	100-500/650 fathoms
Halibut	Fixed (long line)	90–100 fth	22 nm at 100–125 fathoms
Spot Prawns	Fixed (pot)	85–130 fth; primarily hard bottom at ~100 fth	85-130 fth; primarily hard bottom at ~100 fth

<sup>1</sup> fathom = 6 feet; 1 nm (nautical mile) =  $^{2}$ ,025 yards or 1.5 statute (land) miles.

Bottom trawling is not allowed outside of 700 fathoms in the entire West Coast EEZ.

Source: Based on Industrial Economics, Inc. 2012, Table 6-5

# NCCOS Report (Carlton et al. 2024): Data and Information

Data and information from the Appendices of Carlton et al. (2024) provide an overview of the commercial fisheries resources in the Oregon Call Areas and WEAs. The Carlton et al. (2024) models

used information from NMFS and Oregon Department of Fish and Wildlife (ODFW) for nine fisheries in Oregon, including at-sea hake mid-water trawl, groundfish bottom trawl, shoreside hake mid-water trawl, groundfish fixed gear-longline, Dungeness crab, albacore commercial, and albacore charter. Spatial models show raw effort, raw revenue, and ranked importance (combined effort and revenue) across fisheries.

# 3.7.2 Impacts of the Proposed Action

Data collection buoys and vessel traffic associated with the Proposed Action may generate space-use conflicts and interfere with fishing operations by (1) making the area occupied by met buoys temporarily less accessible as fishing grounds, (2) reducing fishing efficiency, and/or (3) causing economic losses associated with gear entanglement. Data collection buoys emplaced within leases may inadvertently be spatially incompatible with nearby fishing operations, particularly for bottom trawling, due to the challenge of navigating and deploying/retrieving fishing gear near fixed structures. Fishers may suffer decreased efficiency when trying to avoid buoys during their operations. If fishers fail to avoid buoys, subsequent entanglement may result in damage to or loss of fishing gear. If damage to a data collection buoy or its scientific instrumentation occurs because of fishing operations, the fishing vessel captain could be held financially responsible.

The spatial extent of fishing grounds that may be impacted by buoys and traffic is estimated using, as an analog, USCG safety zone considerations for OCS facilities (33 CFR §147.1), where 500 m (1,640 ft) safety zones were established to promote the safety of life and property (e.g., 33 CFR §147.1109). This approach estimates a 0.785 km² (0.303 mi²) circular zone per buoy—a very small fraction of the total fishing grounds available for the Pacific Coast Groundfish Fishery (PFMC 2020), the Pacific Coast Salmon Fishery (PFMC 2016), and the West Coast albacore fishery (Frawley et al. 2021). Given that harvest strategies vary among individual fishers, potential impacts may also vary. The Pacific Fishery Management Council's (PFMC) role and background is further explained in Appendix B.

Oregon and its nearshore waters host a variety of commercial fisheries, so the expected increase in activity from Proposed Action vessels will be small compared to the overall level of effort. Marine vessels associated with the Proposed Action mobilizing and transiting from ports to the WEA may reduce efficiency of fishing operations due to time delays associated with congestion or avoidance. These vessels may accidentally damage fishing gear (e.g., by cutting trap floats) or release marine debris which could cause entanglement or interfere with other fishing operations. These impacts would be short-term and temporary; lessees have five years to complete their surveys, buoy deployments typically last one year, and the duration of a single survey is days or a few weeks.

Many of the region's important fishing grounds are in depths less than 900 m (2,953 ft), so a buoy within the WEA (900 m and 1,300 m [2,953 ft and 4,265 ft] depth) decreases conflict with the fishing industry due to its offshore location. At the end of the 5-year term data collection, instrumentation will be decommissioned, and large marine debris objects removed so any space-use conflict will be eliminated. Vessel operators are required to comply with pollution regulations outlined in 33 CFR 151.51-77 so only accidental loss of trash and debris is anticipated. Lessees will develop a Fisheries Communications Plan with a designated liaison. Other measures may include a Local Notice to Mariners, vessel traffic corridors, lighting specifications, incident contingency plans, or other appropriate measures. Some of these navigational safety measures are also expected to reduce negative interactions between fishers and project vessels.

Impacts from project activities to fish in the Project Area are likely to be largely undetectable and temporary due to the minimal influence project activities may have across larger spatial and temporal scales. Impacts to fish from met buoy installation, HRG and geotechnical surveys, and vessel operations

associated with the Proposed Action will be localized and short-term. Impacts are expected to last for the duration of the activities that are producing the noise and are not expected to have long-lasting consequences. Fish species capable of sensing the introduced noise may alter their behavior and leave the affected area temporarily.

PTS exposure distances (in m) from mobile, impulsive, intermittent HRG sources towed at a speed of 4.5 kn for fishes are the following for the listed HRG sources: boomers, bubble guns (4.3 kHz) 3.2 m, and sparkers (2.7 kHz) 9.0 m. This range is conservative as it assumes full power, an omnidirectional source, and does not consider absorption over distance. Maximum disturbance distances from HRG mobile, impulsive, intermittent sources towed at a speed of 4.5 knots for fishes for the following HRG sources are: boomers, bubble guns (4.3 kHz) 708 m, and sparkers (2.7 kHz) 1,585 m. Chirp Sub-Bottom Profilers (5.7 kHz) do not cause PTS exposure or disturbance to fishes, because the sound source is out of the hearing range of fishes (BOEM 2022). BOEM anticipates further investigation to all these anthropogenic noise sources in preparation for future environmental review of a COP.

### Conclusion

Potential impacts to commercial fishing from the Proposed Action are expected to be **minor** and temporary in duration (five years or less), and primarily associated with a spatial incompatibility around the data collection buoy(s) and interactions with project vessels, which is comparatively small in size when compared to the full extent of available fishing grounds. BOEM recommends lessees incorporate BMPs that will aim to minimize adverse effects to commercial fishing from their site assessment and site characterization activities.

### 3.7.3 No Action Alternative

Under this alternative, commercial leases and grants would not be issued in the Oregon WEAs. However, BOEM expects ongoing activities and planned actions to have continuing regional impacts on commercial fishing over the timeframe considered in this EA. Impacts from urban development and increasing air, vessel, and onshore traffic will continue to contribute to climate change and will have negative impacts on commercial fishing. Implementation of the No Action Alternative would not meaningfully reduce ongoing impacts to commercial fishing from existing and potential future actions.

### 3.8 **RECREATION AND TOURISM**

This section defines and describes the recreation and tourism ocean economy and the environments affected by the Proposed Action. Recreation and tourism occur on coastal lands and include shore-based activities such as visiting historic towns and landmarks, biking, bird watching, and beach going. Recreation and tourism also include ocean activities and attractions used by locals and tourists, such as recreational fishing, diving, and scenic water tours.

#### 3.8.1 Affected Environment

The affected environment for recreation and tourism includes Coos, Curry, and Lincoln counties due to their proximity to the WEAs and likelihood that activities associated with the Proposed Action will be based in their ports.

Coos County is home to the Port of Coos Bay and Bandon Dunes Golf Resort, one of the top tourist attractions in Oregon. Coos County is comprised of various historical sites and known as Oregon's Adventure Coast.

Curry County is mostly rural, varied geography, and a mild, wet climate that hosts farming, ranching, fishing, and foraging, as well as several recreational opportunities (e.g., visiting state parks, diving,

windsurfing, kayaking, and surfing). The Chetco, Sixes, and Rogue River are tourist attractions for rafting expeditions. The Port of Port Orford and the Port of Brookings Harbor are also located in Curry County.

Lincoln County is home to the City and Port of Newport (Yaquina Bay) and includes the Historic Bayfront district and several tourist attractions, such as the Yaquina Head lighthouse, the Yaquina Bay Bridge, Oregon Coast Aquarium, and Underseas Garden.

Most of the total ocean economy jobs in Coos, Curry, and Lincoln Counties are in the tourism and recreation sectors (Table 3-16).

Table 3-16: Ocean Economy by Sector

Area	Living Resources	Tourism & Recreation	Marine Transportation	Other*
Coos County	7.9%	77.4%	1.3%	13.4%
Curry County	*	89%	*	11%
Lincoln County	9.1%	88.2%	*	2.7%
Oregon	6.1%	54.7%	32.3%	6.8%

Source: The National Ocean Economics Program (ENOW Explorer) publishes datasets on ocean economy employment, wages, and sectors by state and county in the U.S.

### 3.8.1.1 Tourism and Recreation Gross Domestic Product

In 2020, 62.7% of the total economy, when measured by GDP, brought in \$114.5 million, with an average of \$47,500 GDP per employee, to Coos County. 79.5% of the total economy, when measured by GDP, brought in \$38.7 million, with an average of \$38,400 GDP per employee, to Curry County. 79.7% of the total economy, when measured by GDP, brought in \$169.7 million, with an average of \$47,700 GDP per employee to Lincoln County. The Ocean Economy Tourism and Recreation GDP for Coos, Curry, and Lincoln counties is summarized in Table 3-17.

Table 3-17: Tourism and Recreation GDP

Area	% of the Ocean Economy	Total GDP (in Million)	GPD by Employee	
Coos County	62.7%	\$114.5	\$47,500	
Curry County	79.5%	\$38.7	\$38,400	
Lincoln County	79.7%	\$169.7	\$47,700	
Oregon	36.6%	\$1,000	\$46,500	

Source: The National Ocean Economics Program (ENOW Explorer) publishes datasets on ocean economy employment, wages, and sectors by state and county in the U.S.

LaFranchi and Daugherty (2011) surveyed Oregonians regarding non-consumptive activities or activities enjoyed on the coast without taking anything out of the ocean or from the beach. They found that the top activities were beach going, sightseeing or scenic enjoyment, wildlife viewing, and/or photography and that \$87.72 was the average expenditure per person. Further, visits to Lincoln County made up almost 43% of the total distribution of coastal trips reported (Figure 3-7).

<sup>\*</sup>Data classified as "other" contains information that is aggregated.

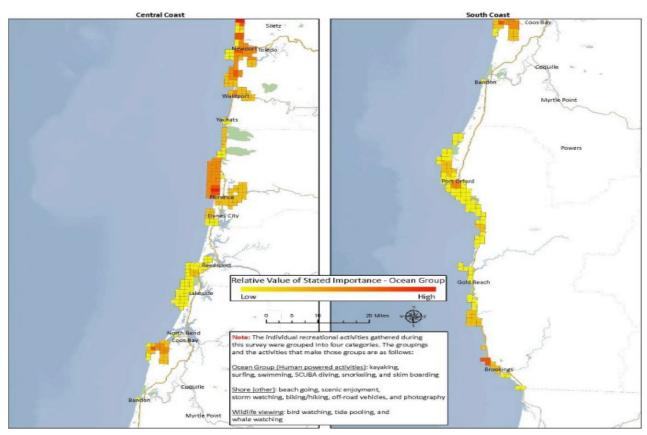


Figure 3-7: Coastal Oregon Recreation Use: Non-Consumptive Ocean-Based Activities

Source: LaFranchi and Daugherty (2011)

### 3.8.1.2 Recreational Fishing

Recreational fishing refers to non-commercial activities of fishermen who fish for sport or pleasure, regardless of whether the fish are retained or released. Several businesses and industries (e.g., the forhire fleets, bait and tackle businesses, tournaments) support recreational fisheries (NOAA 2015) Recreational fishing ports and related or supported industries could be impacted by the Proposed Action in Lincoln, Coos, and Curry Counties. Annual recreational fishing data for the number, weight, and species caught; target species; number of anglers; number of trips ("effort"); and expenditures are available through angler surveys and charter boat logbooks and the Recreational Fisheries Information Network (RecFIN) that is managed by the Pacific Fishery Management Council (PFMC). Recreational fishing activities and trends in southern Oregon are summarized in Table 3-18.

Table 3-18: Gear, Location, and Number of Vessels in Southern Oregon Recreational Fisheries

Species	Principal Gears	Fishing Area	# of Recreational Boat Fishing Trips*
Tuna	Surface-hook-and line: Troll and bait boat (live bait)	Out to 20–50 nm (within a 70–80-mile radius of port)	4,067
Groundfish	Hook-and-line, pots	Bottom fishing very important; within 5 nm or 40 fathoms (within 30-mile radius of port); look for reefs and high spots	40,507

Species	Principal Gears	Fishing Area	# of Recreational Boat Fishing Trips*
Halibut	Hook-and-line	Within 40–100 fathoms; focus on sand or gravel habitat	3,637
Salmon	Hook-and-line, Troll	Breakers to 50 fathoms; usually stay within 20 nm	27,441
Crab	Pots	Often inside of bays and estuaries; in the ocean out to 20–70 fathoms	Not available

Sources: PFMC 2022a; PFMC 2023a; RecFIN 2023, Based on Industrial Economics, Inc. 2012, Tables 6-5 and 6-6; \*Ports included in the analysis are Winchester Bay, Port Orford, Gold Beach, Florence, Charleston, Brookings, and Bandon.

Carlton et al. (2024) identified the most suitable areas for potential WEAs in the Oregon Call Areas using comprehensive spatial analysis to understand and define space-use conflicts between fisheries and Proposed Action. Their overall suitability analysis showed few interactions or conflicts in the salmon trolling fishery and the charter albacore tuna<sup>1</sup> in the proposed WEAs, but it also revealed low to moderate space use conflict in the Coos Bay Call Area. However, no interactions or space use conflict between fisheries and the Proposed Action was shown for the proposed Brookings Call Area and low to moderate space use conflict occurred in the albacore and salmon fisheries in the Coos Bay Call Area. The overall suitability results for albacore tuna and salmon from Carlton et al. (2024) are shown in Appendix C.

# 3.8.1.3 Industries Supporting Recreational Fisheries

Many businesses, such as restaurants, hotels, boat rental and repair shops, bait and tackle stores, and fishing guides, provide goods and services to recreational fishers ("anglers"). In 2021, there were approximately 120,000 boat angler trips and 1.3 million fish caught in southern Oregon (NOAA 2023). In 2017, the average expenditure per angler per day in Oregon ranged from \$193.52 for a private boat or boat rental to \$485.22 for a charter boat (Lovell et al. 2020). The total recreation-related establishments in Coos, Curry, and Lincoln counties are summarized in Table 3-18.

Table 3-19: Recreational Related Establishments in Coos. Curry. and Lincoln Counties. 20	Table 3-19:	Recreational Related Es	stablishments in Coos.	Curry, ar	nd Lincoln Counties.	2019
--	-------------	-------------------------	------------------------	-----------	----------------------	------

Industry	Coos	Curry	Lincoln	Oregon
Restaurants	132	70	170	1625
Hotels, motels, and B&Bs	27	29	94	380
RV parks and campgrounds	6	15	14	69
Marinas	2	-	4	9
Boat dealers	3	-	2	11
Scenic and sightseeing water transportation (a)	1	1	12	16
Recreational goods rental	1	-	1	7
Sporting and athletic goods manufacturing	2	-	-	8
All other recreation industries (b)	2	5	6	78

<sup>(</sup>a) Includes party/head and charter boats.

(b) Includes fishing guide services and recreational fishing clubs.

<sup>&</sup>lt;sup>1</sup> Salmon trolling and albacore fishing are hook-and-line fisheries that use several lures or baited hooks towed from the vessel. The vessel is almost always moving and trying to match speed to the targeted species. Added vessel traffic from the Proposed Action could impede or create space use conflicts with trolling fisheries.

Source: U.S. Bureau of Labor Statistics 2022: NAICS 72251, restaurants and other eating places; 7211, traveler accommodation; 721211, RV parks and campgrounds; 713930, marinas, 441222, boat dealers; 487210, scenic and sightseeing water transportation; 532284, recreational goods rental; 339920, sporting and athletic goods manufacturing; 713990, all other amusement and recreation industries.

## 3.8.2 Impacts of the Proposed Action

#### 3.8.2.1 Routine Activities

The temporary placement of met buoys could impact marine viewsheds and beach going tourism, which is high in Lincoln County, but relatively low for Coos and Curry counties. Ocean sports, such as surfing, diving, and kayaking, rarely occur on the OCS and will not be affected or impacted. Increased maritime traffic for conducting geophysical, geotechnical, biological, archaeological, and ocean use surveys could have small, short-term, minor impacts on recreational fisheries, namely salmon and albacore fishing in Coos and Lincoln counties, but negligible in Curry County.

#### Conclusion

Recreation and tourism bring outside money into Coos, Curry, and Lincoln's economy when visitors from more than 50 miles away come for recreation, overnight stays, to visit friends and family, and to conduct business. The Proposed Action could increase the amount of people visiting the affected counties and thereby increase economic activities such as restaurants and hotels. The impacts from the Proposed Action on recreation and tourism will likely be short-term, beneficial, and difficult to measure and overall **minor**.

### 3.8.3 No Action Alternative

Under this alternative, commercial leases and grants would not be issued in the Coos or Brookings WEA. However, BOEM expects ongoing activities and planned actions to have continuing regional impacts on tourism and recreational activity over the timeframe considered in this EA. Impacts from urban development and increasing air, vessel, and onshore traffic will continue to contribute to climate change and will have negative impacts on tourism and recreational activity. Implementation of the No Action Alternative would not meaningfully reduce ongoing impacts to tourism and recreational activity.

# 3.9 **ENVIRONMENTAL JUSTICE**

Environmental justice (EJ) means the just treatment and meaningful involvement of all people, regardless of income, race, color, national origin, Tribal affiliation, or disability, in agency decision-making and other Federal activities that affect human health and the environment so that people:

- (i) are fully protected from disproportionate and adverse human health and environmental effects (including risks) and hazards, including those related to climate change, the impacts of environmental and other burdens, and the legacy of racism or other structural or systemic barriers; and
- (ii)have equitable access to a healthy, sustainable, and resilient environment in which to live, play, work, learn, grow, worship, and engage in cultural and subsistence practices (EO 14096).

The effects of this Proposed Action on minority, low-income, Tribal, and disabled populations were analyzed in accordance with Executive Order 14096—Revitalizing Our Nation's Commitment to Environmental Justice for All (88 FR 25251); Executive Order 13166—Improving Access to Services for Persons with Limited English Proficiency (Federal Register 2000); CEQ's Environmental Justice Guidance Under NEPA (CEQ 1997); and EPA's Technical Guidance for Assessing Environmental Justice in Regulatory Analysis (EPA 2016).

### 3.9.1 Affected Environment

This Proposed Action's potential areas of impact on the human environment are Coos County, Curry County, and possibly (depending on wind velocity and survey activity) portions of Douglas, Lane, and Lincoln counties, which are the corresponding onshore areas with respect to the Coos Bay WEA and the Brookings WEA.

# 3.9.2 Demographics

Demographic analysis of Coos, Brookings, Douglas, Lane, and Lincoln counties shows that there are no minority populations that exceed 50% of the total county population, and that the minority population percentages of the counties are generally lower, with the exception of American Indians, than the minority population percentages of Oregon (Table 3-19). All four counties surveyed have a larger percentage of disabled persons and persons living in poverty than the percentages in Oregon.

EJ-related impacts most often occur on a localized, sub-county scale. Therefore, additional analyses were performed using screening and mapping tool (EPA 2024) to focus on local demographics in select communities with the potential of being impacted (Table 3-20). Demographics were determined for 5-mi radii centered on schools (Table 3-20) chosen for their potential downwind locations with respect to WEAs and vessel traffic and proximity to port activity. Again, there were no indications of minority or low-income neighborhoods that might be disproportionately, adversely impacted by the Proposed Action.

Table 3-20: Demographics for Coos, Brookings, Douglas, Lane, and Lincoln Counties

Category	Coos	Curry	Douglas	Lane	Lincoln	Oregon	U.S.
Total population	64,990	23,598	112,297	382,353	50,813	4,240,137	333,287,557
White alone	89.9%	91.2%	92.1%	88.6%	89%	85.9%	75.5%
Black or African American alone	0.7%	0.7%	0.6%	1.3%	1.0%	2.3%	13.6%
American Indian and Alaska Native alone	3.0%	2.7%	2.1%	1.6%	4.1%	1.9%	1.3%
Asian alone	1.4%	1.0%	1.2%	3.2%	1.6%	5.1%	6.3%
Native Hawaiian and Other Pacific Islander alone	0.3%	0.2%	0.2%	0.3%	0.2%	0.5%	0.3%
Hispanic or Latino	7.5%	8.0%	6.8%	10.1%	10.1%	14.4%	19.1%
White alone, not Hispanic or Latino	83.9%	84.8%	86.4%	80.2%	81.1%	73.5%	58.9%
Persons in poverty	17.4%	14.8%	16.5%	14.4%	15.2%	12.1%	11.5%
Language other than English spoken at home age 5 yrs +	5.2%	6.7%	3.8%	8.4%	7.2%	15.3%	21.7%
With a disability, under age 65 years, 2017–2021	16.6%	15.5%	14.2%	12.8%	15.3%	10.2%	8.7%

Source: U.S. Census Bureau (2023)

Adam Middle Sunset Middle | Siuslaw Middle Yaquima View State Category School, School, Coos School, Elementary Average **Brookings Florence** School, Newport Bay Population 12,425 33,224 13,704 12,530 4,240,137 People of Color (see note) 19% 20% 22% 24% 12% Limited English-Speaking 1% 1% 1% 1% 2% Households Language spoken at home 9% 7% 5% 14% (total non-English) English 91% 93% 95% 86% Spanish 7% 4% 2% 11% Air Toxics Cancer Risk 16 20 20 17 28 (lifetime risk per million) Air Toxics Respiratory Health 0.24 0.3 .33 .18 0.38 Index Persons with Disabilities 23.1% 24.3% 19.3% 14.9% 21.9%

Table 3-21: Micro-Demographics for Schools in Selected Areas

Note: The term "People of Color" is defined by the U.S. EPA as the people in a block group who list their racial status as a race other than white alone and/or list their ethnicity as Hispanic or Latino.

Source: EPA (2023a)

# 3.9.3 Impacts of the Proposed Action

This Proposed Action involves marine vessels for each lease conducting survey operations and deploying or servicing buoys. The IPFs with respect to EJ are primarily related to air and water pollutant releases. Socioeconomic impacts on EJ communities will be negligible due to the action's required level of personnel and activity.

The air emissions are derived primarily from internal combustion engines used for propulsion of marine vessels, and auxiliary engines used for powered equipment such as cranes and winches. These emissions are primarily NO<sub>2</sub>, SO<sub>2</sub>, CO, and PM. GHGs are also produced, primarily in the form of CO<sub>2</sub>. Other sources are the emissions of hydrocarbons from fuel and lubricants. Fuel and lubricants can be released during both normal operations and as a result of emergency events. In the unlikely event of a marine vessel capsize or hull breach, hydrocarbons will enter the marine environment and either vaporize, become entrained in the seawater, or, if met with an ignition source, would create combustion contaminants, including visible emissions and odors. Liquid and gaseous pollutants can also be released during the vessel refueling process and as breathing losses from both onboard and onshore storage tanks. The possibility of hydrogen releases from buoy lead-acid batteries exists but is negligible, due to the extremely small amounts released.

Vessel operations during activities will be limited in scope and short in duration. Most of the routine emissions from normal vessel operations will be emitted approximately 20 to 40 mi offshore and will be diluted by normal atmospheric mixing action prior to reaching shore. Emissions will be indistinguishable from those of other marine vessels traversing offshore southern Oregon and will not significantly impact the air quality in corresponding counties, and therefore will have no EJ impacts.

# **Limited English Proficiency (LEP)**

Limited English Proficiency refers to persons who are not fluent in English. While the proportion of Hispanics and Latinos in the 5-county area of potential impact (7.5–10.1%) is below both the Oregon and national averages, Spanish may be spoken in at least 11% of households in the area (Table 3-20).

Translation of vital documents and interpretation of vital information may be provided at BOEM's discretion and in accordance with resource availability.

#### Conclusion

Due to the limited scope and short duration of the proposed project activities, the project is not expected to cause any significant adverse impacts in the corresponding onshore communities. Therefore, no significant disproportionately high adverse human health or environmental effects on minority, low-income, Tribal, or disabled populations are expected, and impact is **negligible**.

The population of the potentially affected area is overwhelmingly non-Hispanic white, and the proportions of minorities and persons in poverty are all below Oregon percentages, except for the percentage of American Indians (Table 3-19).

Two of the basic tenets of EJ are disclosure and public participation in government environmental permitting processes. There is a significant Hispanic population in the 5-county study area. This potential problem may be resolved by providing translation and interpretation services to the public, as needed, and as BOEM resources permit.

There appear to be significant proportions of people with disabilities—up to 24.3% in the 5-mi radius around Siuslaw Middle School in Florence. This is significantly greater than the Oregon State value of 14.9%. Because disabilities vary, there may not be a single action or a set of actions that would address all possibilities. BOEM may employ targeted outreach methods such as video conferencing.

#### 3.9.4 No Action Alternative

Under the No Action Alternative, leases and grants would not be issued for the two WEAs and there would be no G&G activities pursuant to conducting wind energy activities. Adoption of the No Action Alternative would have no impacts on minority, low-income, Tribal, and disabled populations in the 5-county area. Ambient concentrations of air contaminants would remain unchanged, subject to future changes in the economy, regulations, technology, and population.

The absence of site assessment and site characterization activities within the WEAs would not have disproportionately high or adverse environmental or health effects on minority, low-income, Tribal, or disabled populations.

# 3.10 TRIBES AND TRIBAL RESOURCES

BOEM conducted preliminary coordination with Tribes specifically mentioned in this section and will incorporate and respond to those reviews for the final version. BOEM looks forward to further input and continuing BOEM's responsibilities to work with Tribal governments. This section is for public disclosure and comment.

Among Tribes with ancestral ties and current connections to the land and sea in the region of the Proposed Action are the Confederated Tribes of Coos, Lower Umpqua, and Siuslaw Indians (CTCLUSI), Confederated Tribes of Siletz Indians (CTSI), Coquille Indian Tribe, Elk Valley Rancheria, and Tolowa Deeni` Nation. Additionally, the Confederated Tribes of the Umatilla Indian Reservation, Confederated Tribes of Warm Springs, Cow Creek Band of Umpqua Tribe of Indians, Hoh Tribe, Karuk Tribe, Makah Tribe, Quileute Tribe, and Quinault Indian Nation have expressed concerns over impacts to migratory species of cultural, spiritual, and economic importance that may pass through the WEAs. Given the limitations of this EA, this section briefly highlights some important connections to the resources in the region.

While current models suggest the potential for archaeological findings along the southern Oregon and northern California coast that date back 15,000 years (Jenkins et al. 2012), the first people may have arrived over 20,000 years ago (Peltier and Fairbanks 2006, Raghavan et al. 2015). Oral history of many Tribes associates their creation with the ocean or adjacent lands. The abundant natural resources of the coast became vital to the lifeways and cultural identities of the Indigenous Peoples. The ocean and rivers of the region provided food, transportation, opportunities for trade, and the coastal landscapes, seascapes, and viewsheds became sacred cultural elements.

Many Native Americans live near and use areas where BOEM activities are proposed and conducted. The ancestors of today's tribes occupied vast areas of land and depended on nearby ocean resources, even prior to both sea level rise at the end of the last ice age and interaction with the U.S. government. Furthermore, it is important to note the impact that the history of Federal law and policy has had on tribal access to ancestral lands. Policies such as the Indian Removal Act of 1830 enabled mass removal of Native Americans from their lands; these types of actions continue to have long-lasting impacts on tribes and their relationship with the Federal government. Jurisdictional boundaries, such as the California/Oregon border, further fragmented Tribes. During the "Termination Era" of the mid-20<sup>th</sup> Century, the Western Oregon Indian Termination Act ceased Federal recognition of Tribal sovereignty in western Oregon (Public Law 588, 1954). The California Rancheria Act terminated recognition of 44 Tribes in California, including Elk Valley and Smith River (Tolowa) (Public Law 85-671, 1958). Tribal resilience and protests, however, led to Federal restoration acts, particularly in the 1970s and 1980s, as well as recent land restoration acts.

Today, Tribes maintain cultural, spiritual, economic, and customary connections to marine and shoreline resources of the region. Some Tribes hold adjudicated rights to marine resources in the region. Ocean viewsheds—unobstructed ocean views—hold important cultural and spiritual significance. Many Tribes provide environmental stewardship of natural resources in southern Oregon and northern California, and they share concerns about ecosystem threats from climate change, habitat degradation, and exploitation of wild plants and animals. Several Tribes support conservation initiatives and protected status for traditional lands (cf., Tolowa Dee-ni` Nation c2006-2023a; Coquille Indian Tribe 2023). In September 2023, Tolowa Dee-ni` Nation, along with Resighini Rancheria and Cher-Ae Heights Indian Community of the Trinidad Rancheria, announced the Yurok-Tolowa-Dee-ni` Indigenous Marine Stewardship Area, which extends south from the California/Oregon border (Native News Online 2023). CTCLUSI nominated a large portion of Coos Bay as a Traditional Cultural Property (TCP) (https://ctclusi.org/wp-content/uploads/2020/11/CTCLUSI-FAQs.pdf). Tribes in the region also generate income from ventures tied to coastal and marine resources, including commercial fishing (e.g., Tolowa Dee-ni` Nation c2006-2023b).

The United States has a unique legal relationship with Indian tribal governments as set forth in the Constitution of the United States, treaties, statutes, Executive Orders, and court decisions. Further, the Federal Government has enacted numerous statutes and regulations that establish and define a trust relationship with Indian tribes, recognizing the right of self-governance and supporting tribal sovereignty and self-determination. Tribes exercise inherent sovereign powers over their members and territory. The Federal Government continues to work with Indian tribes on a government-to-government basis to address issues concerning Indian tribal self-government, tribal trust resources, and Indian tribal treaty and other rights (Executive Order 13175).

## Confederated Tribes of Coos, Lower Umpqua, and Siuslaw Indians

The CTCLUSI is a confederation of three coastal Tribes: Coos (including Hanis Coos and Miluk Coos), Lower Umpqua Tribe, and Siuslaw Tribe (CTCLUSI 2023). The CTCLUSI claim a direct interest in land and waters in Coos, Curry, Lincoln, Douglas and Lane Counties, and inland to high points in the Coastal

Range. The CTCLUSI also claim a direct interest in the Ocean from shore to at least 12 nm past the continental shelf.

In 1855, CTCLUSI signed the Oregon Coast Treaty, but it was never ratified by Congress. In 1954, the Western Oregon Termination Act was passed by Congress severing relations with 43 Tribes and bands of Indians in Western Oregon, including CTCLUSI. In 1984, after years of hard work, Public Law 98-481 restored Federal recognition to CTCLUSI.

Since Restoration, CTCLUSI has worked toward the restoration and protection of its lands and the surrounding environment. On January 8, 2018, the Western Oregon Tribal Fairness Act (Public Law 115-103) was signed into law. This law provides for approximately 14,700 acres of BLM administered lands in western Oregon to be held in trust on behalf of CTCLUSI. In 2019, CTCLUSI nominated a large portion of the lands and waters of Coos Bay (Q'alya Ta Kukwis Shichdii Me) as a TCP pursuant to the National Historic Preservation Act. Federal agencies have acknowledged and recognized the TCP as eligible for listing on the National Register of Historic Places.

CTCLUSI have been actively engaged with BOEM and the State of Oregon in offshore wind planning and have provided extensive comments throughout the process. The Tribe has shared its concerns about potential impacts to ocean viewsheds, submerged pre-contact landforms, traditional cultural properties, commercial fisheries, and resident and migratory species of importance to the Tribe. CTCLUSI is a member of the BOEM Oregon Intergovernmental Renewable Energy Task Force and entered into a comanagement agreement with Oregon Department of Fish and Wildlife in 2023 to protect, restore, and enhance fish and wildlife populations and habitat in southwest Oregon. On October 25, 2023, CTCLUSI Council passed a resolution (23-153) *Opposing Offshore Wind Energy Development to Protect Tribal Resources*.

### **Coquille Indian Tribe**

The Coquille Indian Tribe had permanent settlements on Lower Coos Bay and the Coquille River. Today, the Tribe manages the Coquille Forest in Coos County, Oregon, and has a co-management agreement with ODFW to protect, restore, and enhance fish and wildlife populations and habitat in southwest Oregon. The Tribe is a member of the BOEM Oregon Intergovernmental Renewable Energy Task Force and has been engaged with BOEM and the State of Oregon in offshore wind planning, providing input throughout the process. The Tribe has expressed concerns about potential impacts to sustainable ecosystems, ocean viewsheds, submerged pre-contact landforms, as well as potential impacts to the local economy, fisheries, and treaty rights.

# Tolowa Dee-ni` Nation and Elk Valley Rancheria

Tolowa Dee-ni` Nation: Ancestral lands of the Tolowa Dee-ni` Nation include over 100 mi of coastline in southern Oregon and northern California (from Sixes River to the north and Wilson Creek to the south), and inland to the Coastal Range within the Applegate Watershed. Today, Tolowa people mainly live at the former Smith River Rancheria. In September 2023, Tolowa Dee-ni` Nation, Resighini Rancheria, and Cher-Ae Heights Indian Community of the Trinidad Rancheria announced the Yurok-Tolowa-Dee-ni` Indigenous Marine Stewardship Area, an ocean-protected area extending 3 nm from the California/Oregon border south to Little River (Native News Online 2023). On November 9, 2023, Tolowa Dee-ni' Nation Council passed a Resolution (2023-47) in opposition to offshore wind energy.

*Elk Valley Rancheria*: Elk Valley Rancheria is geographically located in Tolowa ancestral territory. The Tribe, along with the Smith River Rancheria, comprises the modern-day descendants of the Tolowa people. Del Norte County is part of their aboriginal territory.

BOEM has invited government-to-government consultation and engagement with Tolowa Dee-ni` Nation and Elk Valley Rancheria throughout the planning process and will continue to do so. Elk Valley Rancheria submitted comments through the Federal Register on the Draft WEAs and BOEM consulted with the Tribe in November 2023; Tolowa Dee-ni' Nation met with BOEM on February 6, 2024, to discuss their concerns.

#### **Confederated Tribes of Siletz Indians**

The Confederated Tribes of Siletz Indians (CTSI) includes descendants of over 30 Tribal bands from southern Washington to northern California. Treaties between 1851 and 1855 led to the development of the Coast (Siletz) Reservation, established by Executive Order in 1855, and extending along the coast from the Siltcoos River to Cape Lookout. In 1954, Federal recognition of CTSI was terminated by Public Law 588. In 1977, CTSI was the second Tribe in the country restored to Federal recognition (CTSI 2023). To date, the Tribe has declined invitations for government-to-government consultation on the Oregon WEAs; BOEM will continue to invite government-to-government consultation and engagement with CTSI.

#### **Other Interested Tribes**

Through BOEM's engagement with West Coast Tribes, the Confederated Tribes of the Umatilla Indian Reservation, Confederated Tribes of Warm Springs, Cow Creek Band of Umpqua Tribe of Indians, Hoh Tribe, Karuk Tribe, Makah Tribe, Quileute Tribe, and Quinault Indian Nation have each expressed concerns over migratory species of cultural, spiritual, and economic importance that may pass through the WEAs. The Umatilla, Cow Creek, and Karuk Tribes have expressed concerns about impacts that offshore wind energy development may have on salmon and other anadromous species; Hoh, Makah, Quileute, and Quinault Tribes each have adjudicated treaty-reserved rights extending onto the OCS offshore Washington and have concerns over potential impacts to migratory species of cultural, spiritual, and economic importance, as well as concerns over displacement of commercial fishers into their adjudicated treaty areas. Comment letters on the Draft WEAs were received from: CTCLUSI, Confederated Tribes of Warm Springs, Coquille Indian Tribe, Cow Creek Band of Umpqua Indians, Elk Valley Rancheria, Karuk Tribe, the Makah Tribe, and a combined letter from the Hoh and Quileute Tribes and Quinault Indian Nation.

# 3.10.1 Affected Environment

This analysis considers Tribes and Tribal resources in the affected environment that may be impacted from issuance of lease(s), site assessment activities, and site characterization. It does not consider impacts from construction of wind turbines, which cannot be undertaken until BOEM receives for review a COP. Issuance of a wind lease only provides the ability to submit a COP. Tribal governments have expressed concerns about impacts from offshore wind energy development to submerged archaeological sites, ocean viewsheds, traditional cultural properties, fisheries, treaty-reserved rights, resident and migratory species, and associated ecosystems. Tribal representatives have expressed to BOEM that Tribes identify themselves as part of their interconnected coastal ecosystems and that they often consider impacts to elements of the ecosystem to be impacts on the Tribe. Tribal governments have also stated they do not have sufficient workforce and technical capacity to adequately review activities related to offshore wind planning and development.

# 3.10.2 Impacts of the Proposed Action

The assessment of potential impacts to Tribes and Tribal resources is informed by communications between Tribes and BOEM, including informational and consultation meetings relating to offshore energy development in Oregon and northern California. Given the concerns shared by several Tribes

over potential impacts within the California Current Ecosystem, BOEM invited government-to-government consultations with over eighty West Coast Tribes, including all Tribes identified above. BOEM held consultations with CTCLUSI and the Coquille Indian Tribe related to the Proposed Action; additionally, BOEM consulted with Elk Valley Rancheria and held information sharing meetings with the Karuk Tribe and Tolowa Dee-ni' Nation. The IPFs in section 2.6 apply to Tribes and Tribal resources. This section discusses the IPFs of noise, bottom disturbance, entanglements, vessels, and economics, and altered viewsheds. Air emissions, which are analyzed in sections 3.2 and 3.9, and lighting, analyzed in sections 3.5 and 3.7, are not covered in this section, because the potential impacts are the same.

#### 3.10.2.1 Noise

Tribes may identify impacts to Tribal resources if fish, marine mammals, and other marine organisms are affected by noise produced during HRG surveys. Impacts to fish and EFH from HRG surveys and vessels are expected to be minimal and temporary in duration (section 3.3). Noise impacts on marine mammals from HRG surveys and vessels could have short, intermittent behavioral effects on individual animals. However, impacts of noise on marine species are expected to be negligible to minimal (section 3.4). Throughout the leasing and site assessment process, BOEM will continue to engage with Tribes interested in HRG surveys, associated noise, and potential effects on marine organisms.

# 3.10.2.2 Bottom Disturbance and Entanglements

Impacts on archaeological resources from seafloor disturbance would be avoided or mitigated by the requirement for an archaeological survey prior to the occurrence of any seafloor-disturbing activities within the lease area (section 3.11). Impacts of bottom disturbance or entanglements on marine habitats (section 3.3) and wildlife (section 3.4) are expected to be negligible.

### 3.10.2.3 Vessels

Vessels associated with site assessment and characterization have potential to impact Tribes through interference with Tribal uses of the ocean for cultural activities and commercial and customary fishing activities. BOEM assumes vessels supporting surveys and met buoy installation would launch from existing port facilities. Survey vessels may be visible to Tribes in coastal and nearshore areas when vessels traverse from ports to the WEAs. However, over the 5-year period of site assessment and characterization, BOEM expects the types of vessels and the level of vessel activity to mostly be indistinguishable from the existing level of vessel activity.

Survey vessels transiting from ports to the WEA lease areas could coincide with Tribal fishing activities. As with other fishing groups, there is potential for Tribal fishers to experience reduced efficiency of fishing efforts from increased vessel congestion in ports and nearshore areas. The level of increased vessel activity and associated potential space-use conflicts with Tribal fishers would likely result in few short-term occurrences or would be indistinguishable from existing levels of vessel activity in nearshore areas. Accidental impacts such as damage or entanglement to Tribal fishers' gear from survey vessels or debris are possible, but the likelihood of such events can be reduced or avoided through standard vessel safety measures, as described for commercial fishing (section 3.7). Overall, impacts from nearshore vessel activities are anticipated to be negligible to minor given the limited total number of vessel trips expected in the context of existing levels of activity in the region.

### 3.10.2.4 Economic Impacts

Considering the temporary nature and limited economic effects of site assessment and characterization activities, economic impacts on Tribes from these activities is expected to be temporary and with limited change, if any, from existing conditions (section 3.6). Overall, economic impacts on Tribes from site assessment and characterization activities are expected to be negligible. Economic impacts of

commercial wind development in the WEAs, including economic impacts on Tribes, would be analyzed for any COPs submitted.

#### 3.10.2.5 Altered Viewsheds

While the impact of turbine construction on ocean viewsheds is concerning to Tribes, the Proposed Action does not include significant or long-term alteration of viewsheds. Survey vessels could be within the viewshed of onshore historic properties, but such effects would be limited and temporary. The amount of regular existing ocean vessel traffic is much greater than temporary, short-term vessel activity for site surveys, and boats regularly in the area for other purposes include vessels much larger than survey vessels. Met buoys are not expected to be noticeably visible from the shore or inland areas. The potential visual impact of wind turbines in the WEAs was simulated for various day and night conditions at key observation points in Oregon (BOEM 2023b), and a visual resource impact assessment of installed wind turbines would be included in the analyses of specific COPs.

#### Conclusion

Potential impacts to Tribes and Tribal resources from effects of noise, bottom disturbance, and entanglements on resources important to Tribes are expected to be negligible based on the impact assessment of these factors on fish, marine mammals, and historic properties. Impacts of increased vessel activity on Tribal uses of coastal and nearshore areas would be negligible to minor because vessel activity would likely be mostly indistinguishable from existing levels, or would be temporary, and would not extend beyond the immediate timeframe of survey activities. Impacts of vessels on nearshore and offshore Tribal fishing activities would likely be negligible to minor, with potential for short-term spaceuse conflicts between individual vessels. Impacts on Tribes from economic effects of the Proposed Action would be negligible. No impacts from changes in ocean and coastal viewsheds are anticipated for site assessment and characterization activities. Overall, impacts to Tribes and Tribal resources from the Proposed Action are expected to be minor and temporary.

#### 3.10.3 No Action Alternative

Under the No Action Alternative, BOEM would not hold a lease sale within the WEAs, and no lease-related site assessment and characterization activities would occur. Although leases would not be issued under the No Action Alternative, BOEM expects ongoing activities and planned actions, along with changing environmental conditions, to have continuing local and regional impacts on Tribes and Tribal resources over the timeframe considered in this EA.

Ongoing and expected future activities under the No Action Alternative include continued commercial and recreational vessel traffic, port utilization and maintenance, commercial and recreational fishing, nearshore maintenance and development projects, and ongoing and future water management regimes, including dams. These actions have potential to produce space-use conflicts or impacts on resource availability for Tribal members; however, such impacts are, for the most part, expected to represent a continuation of existing conditions and impact levels. Tribes and Tribal resources are also expected to be impacted by continuation of recent patterns of increased drought conditions and wildfire frequency and severity (Goode et al. 2018). Implementation of the No Action Alternative would not meaningfully reduce ongoing impacts to Tribes and Tribal resources when compared to the Proposed Action.

### 3.11 HISTORIC PROPERTIES

Historic properties are defined as any pre-contact period or historic period district, site, building, structure, or object included in, or eligible for inclusion in, the National Register of Historic Places

(NRHP) (54 USC § 300308). This can also include properties of traditional religious and cultural importance to a Tribe that meet criteria for inclusion in the NRHP (54 USC § 302706). Both site assessment activities (i.e., installation of meteorological buoys) and site characterization (i.e., HRG survey and geotechnical exploration) have the potential to affect historic properties. Construction activities associated with the placement of site assessment structures that disturb the ocean bottom have the potential to affect historic properties on or under the seabed. Vessel traffic associated with surveys and construction, although indistinguishable from existing ocean vessel traffic could, at times, be visible from coastal areas, potentially impacting historic properties onshore. Similarly, although indistinguishable from other lighted structures on the OCS, some meteorological buoys might be visible from historic properties onshore.

#### 3.11.1 Affected Environment

Historic properties within or nearby the two WEAs include potential submerged pre-contact sites dating back at least 15,000 years and shipwrecks dating from at least the 16<sup>th</sup> through mid-20<sup>th</sup> centuries. Based on the current understanding of sea level rise and the earliest date of human occupation in the western hemisphere, any submerged pre-contact site on the Pacific OCS would be located shoreward of the 130 m (427 ft) bathymetric contour line (Clark et al. 2014; ICF International et al. 2013). Additionally, pre-contact period sites would most likely be found in the vicinity of paleochannels or river terraces that offer the highest potential of site preservation; however, preservation conditions are variable and depend on local geomorphological conditions and the speed of sea level rise. Water depths across the WEAs range from approximately 567–1,531 m (1,860–5,023 ft), therefore, the potential for submerged pre-contact period sites is non-existent within the WEAs. There is, however, the potential for submerged pre-contact sites to exist within a yet to be determined transmission cable corridor extending from the two WEAs toward shore.

According to the BOEM Pacific Shipwreck Database, there are no reported shipwreck losses within or near the Brookings WEA. The current Database does not indicate any losses within the Coos Bay WEA, but there are two potential locations for the same vessel, *C.A. Klose*, immediately east of the WEA. Though the database lists *C.A. Klose*'s possible location in this area, it is not likely to be there considering there are sources that identify the vessel as having been wrecked and salvaged in 1906 off Ocean Park, WA (Gibbs 1991).

The information presented in this section is based on existing and available information and is not intended to be a complete inventory of historic properties within the affected environment. The WEAs have not been extensively surveyed and that, in part, is the reason that BOEM requires the results of historic property identification surveys to be submitted with a SAP and COP. Additional background information on potential historic properties near the WEA and an overview of the types of cultural resources that might be expected on the Pacific OCS may be found in the BOEM-funded report *Inventory and Analysis of Coastal and Submerged Archaeological Site Occurrence on the Pacific Outer Continental Shelf* (ICF International et al. 2013). See Appendix D for Best Management Practices to Minimize Potential Adverse Impacts to Historic Properties.

# 3.11.2 Impacts of the Proposed Action

## 3.11.2.1 Site Characterization

As described in section 2.5.2, site characterization activities include shallow hazards assessments, and geological, geotechnical, archaeological, and biological surveys, and may include installation, operation, and decommissioning of meteorological buoys. HRG surveys do not impact the seafloor and therefore have no ability to impact cultural resources. Geotechnical testing and sediment sampling does impact the bottom and, therefore, does have the ability to impact cultural resources. However, if the lessee

conducts HRG surveys prior to conducting geotechnical/sediment sampling, the lessee may avoid impacts on historic properties by relocating the sampling activities away from potential cultural resources. Therefore, BOEM assumes the lessee will conduct HRG surveys prior to conducting geotechnical/sediment sampling, and, when a potential historic property is identified, the lessee will avoid it.

BOEM recommends lessees incorporate Best Management Practices into their plans. These practices are typical mitigation measures developed through years of conventional energy operations and refined through BOEM's renewable energy program and consultations under Section 106 of the National Historic Preservation Act. These measures will minimize or eliminate potential effects from site assessment and site characterization activities and protect historic properties. BOEM intends to include the following elements in the lease(s) that will ensure avoidance of historic properties:

The lessee may only conduct geotechnical exploration activities, including geotechnical sampling or other direct sampling or investigation techniques, in areas of the leasehold in which an analysis of the results of geophysical surveys have been completed for that area. The geophysical surveys should follow the recommendations in BOEM's Archaeological Survey Guidelines, and the analysis must be completed by a qualified marine archaeologist who meets both the Secretary of the Interior's Professional Qualifications Standards (48 Federal Register (FR) 44738–44739) and has experience analyzing marine geophysical data. This analysis must include a determination whether any potential archaeological resources are present in the area, and the geotechnical (seabed and subsurface) sampling activities must avoid potential archaeological resources by a minimum of 50 m (164 ft). The avoidance distance must be calculated from the maximum discernible extent of the archaeological resource. In no case may the lessee's actions impact a potential archaeological resource without BOEM's prior approval.

Additionally, during all ground-disturbing activities, including geotechnical exploration, BOEM requires that the lessee observes the unanticipated finds requirements stipulated in 30 CFR 585.802. If the lessee, while conducting activities, discovers a potential archaeological resource while conducting construction activities or other activities, the lessee must immediately halt all seafloor-disturbing activities within the area of discovery, notify BOEM within 72 hours of the discovery, and keep the location of the discovery confidential and not take any action that may adversely affect the resource until BOEM has made an evaluation and instructed the lessee on how to proceed.

Finally, vessel traffic associated with survey activities, although indistinguishable from existing ocean vessel traffic, could at times be within the viewshed of onshore historic properties. These effects would be limited and temporary.

### 3.11.2.2 Site Assessment

As described above, site assessment activities consist of construction, operation, and decommissioning of up to six meteorological buoys per lease area. To assist BOEM in complying with the National Historic Preservation Act (NHPA) and other relevant laws (30 CFR 585.611(a), and (b)(6)), the SAP must contain a description of the archaeological resources that could be affected by the activities proposed in the plan.

BOEM anticipates that bottom disturbance associated with the installation of meteorological buoys would disturb the seafloor up to an estimated 10 m2 although the maximum disturbance is likely 2.3-m2 footprint (PNNL 2019). This includes all anchorages and appurtenances of the support vessels. Impacts on archaeological resources to an estimated 10 m2 of each meteorological buoy could result in direct destruction or removal of archaeological resources from their primary context. Although this would be extremely unlikely given that site characterization surveys described above would be conducted prior to the installation of any structure (see e.g., 30 CFR 585.610-611), should contact between the activities

associated with site assessment and a historic property occur, there may be damage or loss to archaeological resources.

Should the surveys reveal the possible presence of an archaeological resource in an area that may be affected by its planned activities, the applicant would have the option to demonstrate through additional investigations that an archaeological resource either does not exist or would not be adversely affected by the seafloor/bottom-disturbing activities (see 30 CFR 585.802(b. Although site assessment activities have the potential to affect cultural resources either on or below the seabed or on land, existing regulatory measures, coupled with the information generated for a lessee's initial site characterization activities and presented in the lessee's SAP, make the potential for bottom-disturbing activities (e.g., anchoring, installation of meteorological buoys) to cause damage to cultural resources very low.

Installation of meteorological buoys would likely not be visible from shore, based on the low profile of the structure (current industry standard buoys rise 12 to 15 ft above the sea surface); distance from shore; and earth curvature, waves, and atmosphere. Visual impacts to onshore cultural resources would be limited and temporary in nature and would consist predominately of vessel traffic, which most likely also would not be distinguishable from existing vessel traffic. Therefore, the likelihood of impacts on onshore cultural resources from meteorological structures and from construction vessel traffic would also be very low.

#### Conclusion

Bottom-disturbing activities have the potential to affect historic properties. However, existing regulatory measures, information generated for a lessee's initial site characterization activities, and the unanticipated discoveries requirement make the potential for bottom-disturbing activities (e.g., coring, anchoring, installation of meteorological buoys) to have an adverse effect (i.e., cause significant impact or damage) on historic properties very low. Visual effects on onshore cultural resources from meteorological structures, and vessel traffic associated with surveys and structure construction, are expected to be **negligible** and temporary in nature.

### 3.11.3 No Action Alternative

Under the No Action Alternative, no leases or grants would be issued in the Oregon WEAs at this time, and therefore no lease-related site assessment and characterization impacts on offshore cultural, historical, or archaeological resources would occur. Although leases would not be issued under the No Action Alternative, BOEM expects ongoing activities (such as bottom trawling) and changing environmental conditions to have continuing impacts on historic resources.

# **3.12 CUMULATIVE IMPACTS**

"Cumulative impact" is the impact on the environment that results from the incremental impact of the action when added to other past, present, and reasonably foreseeable future actions, regardless of what agency (federal or non-federal) or person undertakes such other actions. Cumulative impacts can result from individually minor but collectively significant actions taking place over time. Cumulative impacts are considered for the action alternative. They were determined by combining the impacts of the action alternative proposed in this document with the impacts of other past, present, and reasonably foreseeable future actions (see Appendix B). Summarized below is the possible extent of future offshore wind development in Oregon on the Pacific Outer Continental Shelf.

#### **3.12.1 Geology**

The cumulative impacts under the Proposed Action resulting from activities performed as part of a SAP and site characterization activities would be **negligible** for the seafloor or subsea geology. The estimated area of disturbance from bottom sampling would be spread out across the leases within the WEAs and along the potential offshore export cable corridors. Therefore, collection of bottom samples would create negligible cumulative impacts.

#### 3.12.2 Air Quality

Any additional emissions resulting from this Proposed Action would be additive to the existing environmental load, including emissions from nearby projects such as wind energy associated activities in the Humboldt Harbor area. However, cumulative impacts from the additional marine vessel and other emissions associated with the Proposed Action would be relatively small compared with the existing and projected future vessel traffic in the area and would not represent a substantive incremental contribution to cumulative impacts on air quality. Cumulative impacts are expected to be **negligible**.

#### 3.12.3 Marine and Coastal Habitats and Associated Biotic Assemblages

The incremental impacts under the Proposed Action resulting from individual impact-producing factors would range from negligible to minor for marine and coastal habitats and associated biotic assemblages (including EFH). BOEM estimates that the cumulative impacts associated with the Proposed Action combined with ongoing and reasonably foreseeable planned actions would be **moderate** within the geographic analysis area because a notable and measurable adverse impact is anticipated, and most resources are expected to recover once impacting agents are removed and remedial or mitigating actions are completed. The primary impact-producing factors analyzed under the no-action alternative stem from bottom disturbance and turbidity from urban development, fishing, and dredging activities; water quality changes from point and non-point sources of pollution (including oil spills and urban and agricultural runoff); noise from marine vessels; and artificial reef effects from other marine infrastructure projects, such as telecommunication cables, mariculture, or other offshore energy projects, including future offshore wind development.

#### 3.12.4 Marine Mammals and Sea Turtles

BOEM anticipates that the cumulative impacts associated with the Proposed Action and with ongoing and reasonably foreseeable planned actions as well as the environmental baseline would be **moderate** for marine mammals and sea turtles in Action Area because, though the impacts are unavoidable, the viability of the resource is not threatened, and affected marine mammal and sea turtle populations would recover completely when stressors are removed, or remedial actions taken. The main impact drivers stem from site characterization surveys, and construction, presence, and decommissioning of buoys; both of which will result in increases in vessel traffic and noise.

#### 3.12.5 Coastal and Marine Birds

The incremental impacts under the Proposed Action resulting from individual IPFs are expected to be minor for birds and impacts from ongoing and planned actions are expected to be several times greater than the incremental impacts of the Proposed Action alone. BOEM anticipates that the cumulative impacts associated with the Proposed Action and with ongoing and reasonably foreseeable planned actions as well as the environmental baseline would be **moderate** for birds in the geographic analysis area because, though the impacts are unavoidable, the viability of the resource is not threatened, and affected birds would recover completely when stressors are removed, or remedial actions taken. The main impact drivers stem from site characterization surveys, and construction, presence, and

decommissioning of buoys; both of which will result in increases in vessel traffic, noise, and artificial lighting.

#### 3.12.6 Socioeconomics

Considering all the IPFs together, BOEM anticipates the overall impacts on the social and economic characteristics from planned activities, including the proposed project, and other offshore wind projects under BOEM's regulatory purview, in Coos County and the Ports of Coos Bay to be beneficial, minor, and difficult to measure. The cumulative impacts on Curry County and the Ports of Newport (Yaquina), Port Orford, Brookings, and Crescent City, to be negligible. The cumulative impacts on Curry County and the Ports of Newport (Yaquina), Port Orford, Brookings, and Crescent City, to be negligible. The impacts of the Proposed Action on employment, labor, and wages, as well as the cumulative impact of leasing in the Oregon WEA and the California lease areas OCS-P 0561 and OCS-P 0562 could be moderate in the Port of Humboldt.

#### 3.12.7 Commercial Fishing

The incremental impacts under the Proposed Action because of the above-mentioned individual IPFs will result in negligible impacts for commercial fisheries and do not add significantly to impacts from ongoing and planned actions, including other offshore wind projects under BOEM's regulatory purview. See Appendix B for a brief description of the role of the PFMC in managing commercial fishing. BOEM anticipates that the potential cumulative impacts to commercial fisheries associated with the Proposed Action and with ongoing and reasonably foreseeable planned actions as well as the environmental baseline would be expected to be **minor** and temporary in duration (five years or less).

#### 3.12.8 Recreation and Tourism

Considering all the IPFs together, BOEM anticipates the overall impacts on recreation and tourism from planned activities, including the Proposed Action, and other offshore wind projects under BOEM's regulatory purview, in Curry, and Lincoln Counties to be beneficial, **minor** and difficult to measure. The cumulative impacts on recreational fishing, specifically the albacore and tuna fisheries, in Coos County or near the Coos WEA could be **moderately** adverse. Although recreational fishing distribution may shift spatially, the overall impact on the fishing effort or intensity would be small and short term, and the fishery is expected to recover completely.

#### 3.12.9 Environmental Justice

Cumulative impacts from the additional marine vessel emissions associated with the Proposed Action would be relatively small compared with the existing and projected future vessel traffic in the area. This would not represent a substantive incremental contribution to cumulative impacts on minority populations or those who have disabilities and is therefore expected to be **negligible**.

#### 3.12.10 Tribes and Tribal Resources

Combining Tribal knowledge and concerns with scientific concepts and procedures leads to holistic and effective environmental stewardship. A potential cumulative effect for Tribal governments is the increased burden on Tribal staff to adequately engage in offshore activities within current regulatory timelines. Insufficient workforce and/or specific subject matter experts can be an impediment to providing in depth reviews and meaningful engagement. Additional administrative burden and cost for Tribes is a cumulative impact as multiple agencies are requesting expertise on lengthy technical documents and is considered to be **minor** and temporary.

#### 3.12.11 Historic Properties

With the two WEAs being far apart in distance, it is not likely one WEA would add cumulative visual effects to the other because, the vessel traffic and meteorological structures would not be visible or discernible from the other WEA. This is similar for the Humboldt Bay leases that are south of Brookings off the California coast, in that their distance and visual effects to onshore cultural resources would be **negligible** and temporary.

# 4 Consultation and Coordination, and Stakeholder Comments

#### 4.1 PUBLIC INVOLVEMENT

BOEM worked in partnership with the State of Oregon to outreach and involve the public in wind energy planning offshore Oregon starting in 2021. See section 2.4 for links to previous comment dockets and summary reports.

#### 4.2 **CONSULTATION**

#### 4.2.1 Endangered Species Act (ESA) and Marine Mammal Protection Act (MMPA)

Section 7(a)(2) of the ESA requires each Federal agency to ensure that any action that they authorize, fund, or carry out is not likely to jeopardize the continued existence of a listed species or result in the adverse modification of designated critical habitat. To satisfy its ESA obligations, BOEM consults with NMFS and USFWS regarding potential impacts to listed species and designated critical habitat under the jurisdiction of the Services.

BOEM will request consultation under the ESA with NMFS on the Proposed Action expected to occur in the lease areas. If the lessee intends to design and conduct biological or other surveys to support offshore renewable energy plans that could interact with ESA-listed species, the surveys must be within the scope of activities described in forthcoming ESA consultations, or the lessee must consult further with BOEM and the Services (NMFS and USFWS). Additional time should be allowed for consultation and/or permits authorizing proposed activities which are outside of the scope of existing consultations/authorizations.

To ensure compliance with the MMPA, per BOEM regulation 30 CFR§ 585.801(b), BOEM will require that lease holders must not conduct any activity under their lease that may result in an incidental taking of marine mammals until the appropriate authorization has been issued under the MMPA of 1972 as amended (16 U.S.C. 1361 et seq.).

Operators in the OCS will incorporate BMPs to minimize or eliminate potential effects from site assessment and site characterization activities to protected marine mammal and sea turtle species, including vessel strike avoidance measures, visual monitoring, and shutdown and reporting (Appendix D). These practices have been developed through years of conventional energy operations and refined through BOEM's renewable energy program, updated scientific data, and consultations with NMFS. All survey plans and SAPs will be reviewed by BOEM to ensure inclusion of appropriate BMPs.

The lessee must comply with the BMPs identified by BOEM through its ESA consultation process, as well as those prescribed by any relevant authorization under the MMPA. These measures may be updated due to statutory, regulatory, or other consultation processes, including but not limited to consultation under the ESA or the MMPA. BOEM will provide up-to-date information at the pre-survey meeting, during survey plan review, or at another time prior to survey activities as requested by the lessee. At the lessee's option, the lessee, its operators, personnel, and contractors may satisfy these survey

requirements related to protected species by complying with the NMFS-approved measures to safeguard protected species that are most current at the time an activity is undertaken under this lease, including but not limited to new or updated versions of the ESA consultation, or through new or activity-specific consultations.

#### 4.2.2 Essential Fish Habitat (EFH) Consultation

The Magnuson-Stevens Fishery Conservation and Management Act (as amended) requires Federal agencies to consult with NMFS regarding actions that may adversely affect designated Essential Fish Habitat (EFH), and this consultation is ongoing. The assessment herein relied on formal EFH descriptions for managed species provided by the Pacific Fishery Management Council (PFMC 2022b; 2022c; 2023b; 2023c). BOEM will combine the consultation for fishes and invertebrates listed under the ESA with the EFH consultation and will communicate with the NMFS Oregon Coastal Office regarding ESA-listed species.

#### 4.2.3 Coastal Zone Management Act (CZMA)

The Coastal Zone Management Act requires that Federal actions that are reasonably likely to affect any land or water use or natural resource of the coastal zone be "consistent to the maximum extent practicable" with relevant enforceable policies of the State's federally approved coastal management program (15 CFR 930 Subpart C). BOEM will prepare a Consistency Determination (CD) under 15 CFR 930.36(a) to determine whether issuing leases and site assessment activities (including the construction/installation, operation and maintenance, and decommissioning of wind energy research buoys) in the Oregon WEAs is consistent to the maximum extent practicable with the provisions identified as enforceable by the Coastal Zone Management Program of the State of Oregon.

Concurrence is needed prior to lease issuance and is issued by the Oregon Coastal Management Program (OCMP), which follows a networked model that consists of multiple agencies with authority in the coastal zone. The OCMP is led by the Oregon Department of Land Conservation and Development (DLCD) and comprised of several Federal agencies, 10 State agencies, 33 cities, and 7 counties that have enforceable policies that complete the program, plus four coastal Tribes that are critical partners. In preparation of the CD and to facilitate the Federal consistency review process, BOEM will consult regularly with OCMP agencies, including working directly with Oregon DLCD and working through DLCD to collaborate with other agencies such as the Oregon Department of Fish and Wildlife.

#### 4.2.4 National Historic Preservation Act (NHPA)

Section 106 of the NHPA (54 U.S.C. § 306108) and its implementing regulations (36 CFR 800) require Federal agencies to consider the effects of their undertakings on historic properties and afford the Advisory Council on Historic Preservation (ACHP) an opportunity to comment. BOEM determined that issuing commercial leases within the Oregon WEAs and granting ROWs and RUEs within the region constitutes an undertaking subject to Section 106 of the NHPA (16 U.S.C. 470f) and its implementing regulations (36 CFR § 800)

BOEM has a Draft Programmatic Agreement (PA) pursuant to 36 CFR § 800.14(b) to fulfill its obligations under Section 106 of the NHPA for renewable energy activities on the OCS offshore Oregon. At the time of writing this EA, the PA has been routed for signature. BOEM initiated consultation on this EA through letters sent electronically on February 15, 2024, with the Oregon State Historic Preservation Office (SHPO) and ACHP. A separate letter was sent to 14 federally recognized Tribes on February 12, 2024, that provided advanced notice of the Oregon WEAs, EA, and invited them to be Cooperating Tribal Nations on the EA and as a consulting party for Section 106 of the NHPA.

BOEM further identified potential consulting parties pursuant to 36 CFR § 800.3(f), shared the list of parties with Oregon SHPO on February 7, 2024, and sent invitations to be a consulting party on February 15, 2025. The letter to these parties, which included certified local governments, historical preservation societies, and museums, solicited public comment and input regarding the identification of, and potential effects on, historic properties for the purpose of obtaining public input for the Section 106 review (36 CFR § 800.2(d)(3)) and invited them to participate as a consulting party. BOEM will continue with the consultation process as the Draft EA circulates for public comment.

# 4.2.5 Tribal Coordination and Government-to-Government Consultations with Federally Recognized Tribal Nations

BOEM recognizes the unique legal relationship of the United States with Tribal Nations. BOEM has a Trust responsibility and is required to consult with federally recognized Tribes, if a BOEM action (departmental regulation, rulemaking, policy, guidance, legislative proposal, grant funding formula changes, or operational activity) may have substantial direct effect on a federally recognized Tribe. In recognition of this special relationship, BOEM extended invitations to Tribal Nations for government-to-government and Tribal Nation coordination meetings. BOEM recognizes the special expertise that Tribal governments have with respect to potential environmental consequences that may occur because of this Proposed Action and invited those Tribes to participate as Cooperating Tribal Nations (cooperating agencies) in this EA.

# 5 List of Preparers and Reviewers

Name	Role
David Ball, Erin Boydston	Tribes and Tribal Resources
Desray Reeb	Marine Mammals and Sea Turtles
Donna Schroeder	Marine and Coastal Habitats and Associated Biotic Assemblages
David Pereksta	Coastal and Marine Birds and Bats
Ingrid Biedron	Commercial Fishing
Stephanie Webb	Socioeconomics, Recreation, and Tourism
Erick Huchzermeyer	Geology, Geophysical, Geotechnical
Katsumi Keeler	Air Quality, Environmental Justice
Bert Ho	Historic Properties
Linette Makua, Melanie Hunter	NEPA Coordination
Abigail Ryder	Public Outreach Coordination
Lisa Gilbane	Project Supervisor
Matt Blazek	Vessel Traffic, Navigation
Erin Boydston, Natalie Dayal	Technical Editing

## 6 References

- Allen LG, Pondella II DJ, Horn MH, (eds). 2006. The ecology of marine fishes: California and adjacent waters. 1st ed. Berkeley (CA): University of California Press. 660 p.
- Baker K, Howson U. 2021. Data collection and site survey activities for renewable energy on the Atlantic Outer Continental Shelf: biological assessment. U.S. Department of the Interior. 152 p.
- Bartol SM, Ketten DR. 2006. Turtle and tuna hearing. In: Swimmer Y, Brill R, editors. Sea turtle and pelagic fish sensory biology: developing techniques to reduce sea turtle bycatch in longline fisheries. Report No.: NOAA-TM-NMFS-PIFSC-7. ed. Honolulu (HI): U.S. Department of Commerce, National Oceanographic and Atmospheric Administration, National Marine Fisheries Service, Pacific Islands Fisheries Science Center. p. 98–105
- Bartol SM, Musick JA, Lenhardt ML. 1999. Auditory evoked potentials of the loggerhead sea turtle (*Caretta caretta*). Copeia. 1999(3):836–840. doi:10.2307/1447625.
- Benjamins S, Harnois V, Smith H, Johanning L, Greenhill L, Carter C, Wilson B. 2014. Understanding the potential for marine megafauna entanglement risk from renewable marine energy developments. Perth: Scottish Natural Heritage. 95 p. Report No.: 791.
- Black A. 2005. Light induced seabird mortality on vessels operating in the Southern Ocean: incidents and mitigation measures. Antarctic Science. 17(1):67-68.
- BLM. 1980. Final environmental impact statement proposed 1981 outer continental shelf oil and gas lease sale offshore central and northern California, OCS Sale No. 53. Volume 1. Los Angeles (CA): U. S. Department of the Interior, Pacific Outer Continental Shelf Office. 750 p.
- BOEM. 2014. Atlantic OCS proposed geological and geophysical activities Mid-Atlantic and South Atlantic planning areas: Final programmatic environmental impact statement. New Orleans (LA): U.S. Department of the Interior, Bureau of Ocean Energy Management. 3 vols. 788 p. Report No.: OCS EIS/EA BOEM 2014-001.
- BOEM. 2015. Commercial Wind Lease Issuance and Site Assessment Activities on the Atlantic Outer Continental Shelf Offshore North Carolina: Revised Environmental Assessment. Sterling (VA): U.S. Department of the Interior, Bureau of Ocean Energy Management. 353 p. Report No.: OCS EIS/EA BOEM 2015-038.
- BOEM. 2019. Guidelines for Information Requirements for a Renewable Energy Site Assessment Plan (SAP). Washington (DC): U.S. Department of the Interior, Bureau of Ocean Energy Management, Renewable Energy Programs. 60 p.
- BOEM. 2022. Offshore Wind Lease Issuance, Site Characterization, and Site Assessment: Central and Northern California. Biological Assessment, Endangered and Threatened Species, and Essential Fish Habitat Assessment. Camarillo (CA): U.S. Department of the Interior, Bureau of Ocean Energy Management. 113 p.
- BOEM. 2023a. Guidelines for Providing Geophysical, Geotechnical, and Geohazard Information Pursuant to 30 CFR Part 585. Washington (DC): U.S. Department of the Interior, Bureau of Ocean Energy Management, Renewable Energy Programs. 30 p.
- BOEM. 2023b. Oregon offshore wind visual simulation. Camarillo (CA): U.S. Department of the Interior, Bureau of Ocean Energy Management. https://www.boem.gov/renewable-energy/state-activities/oregon-offshore-wind-visual-simulation.
- Calambokidis J, Kratofil MA, Palacios DM, Lagerquist BA, Schorr GS, Hanson MB, Baird RW, Forney KA, Becker EA, Rockwood RC, Hazen EL. 2024. Biologically Important Areas II for cetaceans within U.S. and adjacent waters West Coast Region. Frontiers in Marine Science. 11. doi:10.3389/fmars.2024.1283231.
- Carlton J, Jossart JA, Pendleton F, Sumait N, Miller J, Thurston-Keller J, Reeb D, Gilbane L, Pereksta D, Schroeder D, Morris Jr JA. 2024. A wind energy area siting analysis for the Oregon Call Areas. Camarillo (CA): U.S. Department of the Interior, Bureau of Ocean Energy Management. 237 p. Report No.: BOEM 2024-15.

- Carretta JV, Oleson EM, Forney KA, Weller DW, Lang AR, Baker J, Orr AJ, Hanson B, Barlow J, Moore JE, Wallen M, et al. 2023. U.S. Pacific marine mammal stock assessments: 2022. La Jolla (CA): U.S. Department of Commerce. Report No.: NMFS-SWFSC-684.
- CEQ. 1997. Environmental justice guidance under the National Environmental Policy Act. Council on Environmental Quality. Washington (DC): 64 p.
- Clark J, Moitrovica J, Alder J. 2014. Coastal paleogeography of the California—Oregon—Washington and Bering Sea continental shelves during the latest Pleistocene and Holocene: implications for the archaeological record. Journal of Archaeological Science. 52:12-23. doi:10.1016/j.jas.2014.07.030.
- Cochrane GR, Hemery LG, Henkel SK. 2017, Oregon OCS seafloor mapping: Selected lease blocks relevant to renewable energy: U.S. Geological Survey Open-File Report 2017-1045 and Bureau of Ocean Energy Management OCS Study BOEM 2017-018, 51 p., https://doi.org/10.3133/ofr20171045.
- Cochrane GR, Kuhnz LA, Dartnell P, Gilbane L, Walton M. 2022. Multibeam echosounder, video observation, and derived benthic habitat data offshore of south-central California in support of the Bureau of Ocean Energy Management Cal DIG I, offshore alternative energy project. Survey USG. https://doi.org/10.5066/P9QQZ27U.
- Commission IW. 2016. Report of the Working Group on non-deliberate human-induced mortality of cetaceans. Journal of Cetacean Research and Management. 17:1-92.
- Conrad JE, Rudebusch JA. 2023. Methane seeps derived from water-column acoustic backscatter data collected along Cascadia margin offshore Oregon and Northern California, 2018-2021. U.S. Geological Survey Data Release. doi:10.5066/P9TW2X7Y
- Coquille Indian Tribe. 2023. Our Lands Today Coquille Indian Tribe. [accessed September 20, 2023]. https://www.coquilletribe.org/
- Crescent City Harbor District. 2018. Crescent City Harbor District Strategic Plan 2018-2028. Crescent City (CA): 21 p.
- Crocker SE, Fratantonio FD. 2016. Characteristics of sounds emitted during high-resolution marine geophysical surveys. Herndon (VA): U.S. Department of the Interior, Bureau of Ocean Energy Management. 266 p. Report No.: OCS Study BOEM 2016-044, NUWC-NPT Technical Report 12,203.
- CTCLUSI. c2022-2023. History--A Brief History of the Coos, Lower Umpqua & Siuslaw Indians. [accessed September 20, 2023]. https://ctclusi.org/history/
- CTSI. 2023. https://www.ctsi.nsn.us/heritage/
- Del Norte County Historical Society. 2023. The Tolowa. [accessed September 20, 2023]. https://delnortehistory.org/tolowa/
- Dooling RJ, Lohr B, Dent ML. 2000. Hearing in birds and reptiles. In: Comparative hearing: birds and reptiles. Springer. p. 308-359.
- eBird. 2023. https://ebird.org/home.
- Efroymson RA, Rose WH, Nemeth S, Suter II GW. 2000. Ecological risk assessment framework for low-altitude overflights by fixed-wing and rotary-wing military aircraft. ORNL/TM-2000/289 Oak Ridge National Laboratory, Oak Ridge, TN.
- EPA. 2016. Technical guidance for assessing environmental justice in regulatory analysis. U.S. Environmental Protection Agency. 120 p.
- EPA. 2022. Global greenhouse gas emissions data. U.S. Environmental Protection Agency; [accessed 2023 Aug 31]. https://www.epa.gov/ghgemissions/global-greenhouse-gas-emissions-data.
- EPA. 2023. EJScreen ACS summary report for Los Osos Middle School, Monte Young Park, and Avila Beach Pier. Washington (DC): U.S. Environmental Protection Agency; [accessed 2023 Aug 31]. https://ejscreen.epa.gov/mapper/.

- Frawley T, Muhling B, Brodie S, Fisher M, Tommasi D, Le Fol G, Hazen E, Stohs S, Finkbeiner E, Jacox M. 2021. Changes to the structure and function of an albacore fishery reveal shifting social-ecological realities for Pacific Northwest fishermen. Fish and Fisheries. 22(2):280-297.
- Gibbs, J. 1991. Pacific Graveyard. Hillsboro (OR): Binford and Mort Publishing.
- Goldfinger C, Henkel S, Romsos C, Havron A, Black B. 2014. Benthic habitat characterization offshore the Pacific Northwest, volume 1: evaluation of continental shelf geology. Camarillo (CA): U.S. Department of the Interior, Bureau of Ocean Energy Management, Pacific OCS Region. 161 p. Report No.: OCS Study BOEM 2014-662.
- Goode R, Gaughen S, Fierro M, Hankins D, Johnson-Reyes K, Middleton BR, Owl TR, Yonemura R. 2018. California's fourth climate change assessment report: Summary report from Tribal and Indigenous communities within California. Sacramento (CA): California Governor's Office of Planning and Research, California Natural Resources Agency, State of California Energy Commission. 69 p.
- Hansen KA, Maxwell A, Siebert U, Larsen ON, Wahlberg M. 2017. Great cormorants (*Phalacrocorax carbo*) can detect auditory cues while diving. The Science of Nature. 104(5-6):45. doi:10.1007/s00114-017-1467-3.
- Harnois V, Smith HCM, Benjamins S, Johanning L. 2015. Assessment of entanglement risk to marine megafauna due to offshore renewable energy mooring systems. International Journal of Marine Energy. 11:27-49. doi:10.1016/j.ijome.2015.04.001.
- Hegrenas O, Gade K, Hagen OK, Hagen PE. 2009. Underwater transponder positioning and navigation of autonomous underwater vehicles. In: MTS/IEEE Oceans Conference and Exhibition, Biloxi, 2009; 1-7 p.
- Henkel S, Gilbane L, Phillips A, Gillett D. 2020. Cross-shelf habitat suitability modeling for benthic macrofauna. Camarillo (CA): U.S. Department of the Interior, Bureau of Ocean Energy Management, Pacific Outer Continental Shelf Region. 71 p. Report No.: OCS Study BOEM 2020-008.
- Humboldt Bay Harbor. Notice of Preparation of Draft Environmental Impact Report.
- Humboldt Bay Harbor. 2023. Notice of Preparation of Draft Environmental Impact Report. Humboldt Bay Harbor, Recreation and Conservation District.
- ICF International, Southeastern Archaeological Research, Davis Geoarchaeological Research. 2013. Inventory and analysis of coastal and submerged archaeological site occurrence on the Pacific Outer Continental Shelf.

  Camarillo (CA): U.S. Department of the Interior, Bureau of Ocean Energy Management. 366 p. Report No.: OCS Study BOEM 2013-0115.
- Jenkins DL, Davis LG, Stafford TW, Campos PF, Hockett B, Jones GT, Cummings LS, Yost C, Connolly TJ, Yohe RM, Gibbons SC, et al. 2012. Clovis Age Western Stemmed Projectile Points and Human Coprolites at the Paisley Caves. Science. 337(6091):223-228. doi:doi:10.1126/science.1218443.
- Kaplan B, Beegle-Krause C, French McCay D, Copping A, Geerlofs S. 2010. Updated summary of knowledge: selected areas of the Pacific Coast. Camarillo (CA): U.S. Department of the Interior, Bureau of Ocean Energy Management, Regulation, and Enforcement, Pacific Outer Continental Shelf Region. 939 p. Report No.: OCS Study BOEMRE 2010-014.
- Kennicutt MC, Brooks JM, Bidigare RR, McDonald SJ, Adkison DL, Macko SA. 1989. An upper slope "cold" seep community: Northern California. Limnology and Oceanography. 34(3):635-640.
- Komenda-Zehnder S, Cevallos M, Bruderer B. 2003. Effects of disturbance by aircraft overflight on waterbirds—an experimental approach. In: Proceedings International Bird Strike Committee May; May 5–9, 2003; Warsaw, Poland. Warsaw, Poland:
- Kushlan JA, Steinkamp MJ, Parsons KC, Capp J, Cruz MA, Coulter M, Davidson I, Dickson L, Edelson N, Elliot R, Erwin M, et al. 2002. Waterbird conservation for the Americas: The North American waterbird conservation plan, version 1. Waterbird Conservation for the Americas. Washington (DC): 78 p.
- Lacroix DL, Lanctot RB, Reed JA, McDonald TL. 2003. Effect of underwater seismic surveys on molting male Longtailed Ducks in the Beaufort Sea, Alaska. Canadian journal of zoology. 81(11):1862-1875.

- Laist DW. 1987. Overview of the biological effects of lost and discarded plastic debris in the marine environment. Marine pollution bulletin. 18(6):319-326.
- Lenhardt M. 2002. Sea turtle auditory behavior. The Journal of the Acoustical Society of America. 112(5):2314–2319. doi:10.1121/1.1526585.
- Lenhardt ML. 1994. Seismic and very low frequency sound induced behaviors in captive loggerhead marine turtles (*Caretta caretta*). In: Fourteenth Annual Symposium on Sea Turtle Biology and Conservation; 1994 Mar 1–5; Hilton Head (SC). p 238–241.
- Lenz BL, Sawyer DE, Phrampus B, Davenport K, Long A. 2018. Seismic imaging of seafloor deformation induced by impact from large submarine landslide blocks, offshore Oregon. Geosciences. 9(1):10.
- Lim J, Trowbridge M. 2023. <boom-2023-038. Lim&Trowbridge2023.pdf>. BOEM.
- Love GW. 2013. Whale pulled my chain. [accessed September 16, 2023]. https://www.youtube.com/watch?v=MtnK3DHJOal.
- Lovell S, Hilger J, Rollins E, Olsen N, Steinback S. 2020. The Economic Contribution of Marine Angler Expenditures on Fishing Trips in the United States, 2017. [accessed 2023 February 3]. https://spo.nmfs.noaa.gov/content/tech-memo/economic-contribution-marine-angler-expenditures-fishing-trips-united-states-2017.
- MacDonald M. 2022. Coos Bay offshore wind port infrastructure study. Beaverton (OR): Report No.: Final Report to TotalEnergies SBE US.
- Merle SG, Embley RW, Johnson HP, Lau TK, Phrampus BJ, Raineault NA, Gee LJ. 2021. Distribution of methane plumes on Cascadia Margin and implications for the landward limit of methane hydrate stability. Frontiers in Earth Science. 9. doi:10.3389/feart.2021.531714.
- Meyer-Gutbrod EL, Greene CH, Davies KTA, Johns DG. 2021. Ocean regime shift is driving collapse of the North Atlantic right whale population. Oceanography. 34(3):22–31. doi:10.5670/oceanog.2021.308.
- Michel J, Dunagan J, Boring C, Healy E, Evans W, Dean J, McGillis A, Hain J. 2007. Worldwide synthesis and analysis of existing information regarding environmental effects of alternative energy uses on the Outer Continental Shelf. Herndon (VA): 269 p.
- MMS. 2007. Physical and Chemical Characteristics of the Platform Gina Shell Mound Final Report. Camarillo (CA): 224 p.
- Montevecchi WA. 2006. Influences of artificial light on marine birds. In: Rich C, Longcore T, editors. Ecological consequences of artificial night lighting. Island Press. p. 94-113.
- Montevecchi WA, Wiese F, Davoren G, Diamond A, Huettmann F, Linke J. 1999. Seabird attraction to offshore platforms and seabird monitoring from offshore support vessels and other ships: literature review and monitoring designs.
- Morrissette T. 2022. Oregon labor force participation rates by county, 2021. State of Oregon, Employment Department; [accessed 2023 September 12]. https://www.qualityinfo.org/-/oregon-labor-force-participation-rates-by-county-2021.
- National Data Buoy Center. 2008. Moored buoy program. Stennis Space Center (MS): NOAA; [accessed 2022 Aug 01].
  - https://webarchive.library.unt.edu/web/20130214041406/http://www.ndbc.noaa.gov/mooredbuoy.shtml.
- Native News Online Staff. 2023 Sep 22. Three California Tribal Nations Declare First U.S. Indigenous Marine Stewardship Area. Native News Online. Indian Country Media LLC (ICM). [accessed 22 September 2023]. https://nativenewsonline.net/environment/three-california-tribal-nations-declare-first-u-s-indigenous-marine-stewardship-area

- NMFS. 2012. Endangered and threatened wildlife and plants: final rule to revise the critical habitat designation for the endangered leatherback sea turtle. Federal Register. 77(4170):4170-4201.
- NMFS. 2016. Technical guidance for assessing the effects of anthropogenic sound on marine mammal hearing: underwater acoustic thresholds for onset of permanent and temporary threshold shifts. Silver Spring (MD): U.S. Department of Commerce, National Oceanic and Atmospheric Administration, National Marine Fisheries Service. 189 p. Report No.: NOAA Technical Memorandum NMFS-OPR-55.
- NMFS. 2018. 2018 revision to: technical guidance for assessing the effects of anthropogenic sound on marine mammal hearing (version 2.0). Underwater thresholds for onset of permanent and temporary threshold shifts. Silver Spring (MD): U.S. Department of Commerce, National Oceanic and Atmospheric Administration, National Marine Fisheries Service, Office of Protected Resources. 178 p. Report No.: NOAA Technical Memorandum NMFS-OPR-59.
- NMFS. 2021. Endangered and threatened wildlife and plants: designating critical habitat for the Central America, Mexico, and Western North Pacific distinct population segments of humpback whales. Federal Register. 86(21082):21082-21157.
- NMFS, USFWS. 2020a. Endangered Species Act status review of the leatherback turtle (Dermochelys coriacea). Silver Springs, MD: Department of Commerce. 396 p.
- NMFS, USFWS. 2020b. Loggerhead Sea Turtle (Caretta caretta) 5-Year Review: Summary and Evaluation. Silver Spring, MD: National Marine Fisheries Service and U.S. Fish and Wildlife Service. 65 p.
- NOAA. 2023. ENOW Explorer. Silver Spring (MD): National Oceanic and Atmospheric Administration Office for Coastal Management; [accessed 2023 September 9]. https://coast.noaa.gov/enowexplorer/.
- Oregon State University. Port Orford Field Station. [accessed 2023 September 12]. https://portorfordfieldstation.oregonstate.edu/.
- Peltier WR, Fairbanks RG. 2006. Global glacial ice volume and Last Glacial Maximum duration from an extended Barbados sea level record. Quaternary Science Reviews. 25(23-24):3322-37.
- PFMC. 2016. Pacific Coast Salmon Fishery Management Plan for commercial and recreational salmon fisheries off the coasts of Washington, Oregon, and California as revised through Amendment 19. Portland (OR): 90 p.
- PFMC. 2020. Pacific coast groundfish fishery management plan for the California Oregon, and Washington groundfish fishery. Portland (OR): 147 p.
- PFMC. 2022a. Status of the U.S. West Coast Fisheries for Highly Migratory Species through 2021. https://www.pcouncil.org/documents/2022/10/g-4-attachment-1-2021-hms-stock-assessment-and-fishery-evaluation-document-electronic-only.pdf/.
- PFMC. 2022b. Pacific Coast Groundfish Fishery Management Plan for the California, Oregon, and Washington groundfish fishery. Portland (OR): Pacific Fishery Management Council. 147 p. https://www.pcouncil.org/documents/2022/08/pacific-coast-groundfish-fishery-management-plan.pdf/
- PFMC. 2022c. Pacific Coast Salmon Fishery Management Plan for Commercial and Recreational Salmon Fisheries off the Coasts of Washington, Oregon, and California as Revised through Amendment 23. Portland (OR): Pacific Fisheries Management Council. 84 p. https://www.pcouncil.org/documents/2022/12/pacific-coast-salmon-fmp.pdf/
- PFMC. 2023a. Review of 2022 Ocean Salmon Fisheries: Stock Assessment and Fishery Evaluation Document for the Pacific Coast Salmon Fishery Management Plan. 356 p.
- PFMC. 2023b. Fishery Management Plan for U.S. West Coast Fisheries for Highly Migratory Species as Amended through Amendment 7. Portland (OR): Pacific Fishery Management Council. 86 p. https://www.pcouncil.org/documents/2023/04/fishery-management-plan-for-west-coast-fisheries-for-highly-migratory-species-through-amendment-5.pdf/

- PFMC. 2023c. Coastal Pelagic Species Fishery Management Plan as Amended through Amendment 20. Portland (OR): Pacific Fishery Management Council. 53 p. https://www.pcouncil.org/documents/2023/06/coastal-pelagic-species-fishery-management-plan.pdf/
- Pierce KE, Harris RJ, Larned LS, Pokras MA. 2004. Obstruction and starvation associated with plastic ingestion in a Northern Gannet *Morus bassanus* and a Greater Shearwater *Puffinus gravis*. Marine Ornithology. 32:187-189.
- PNNL. 2019. California LiDAR Buoy Deployment: Biological Assessment / Essential Fish Habitat Assessment. Richland (WA): U.S. Department of Energy Pacific Northwest Site Office. 39 p.
- Port of Brookings Harbor. Port of Brookings Harbor. [accessed 2023 September 12]. https://www.portofbrookingsharbor.com/about-us.html.
- Port of Coos Bay. Port of Coos Bay. "Our Crew". [accessed 2023 September 13]. https://www.portofcoosbay.com/our-crew.
- Port of Newport. Port of Newport. [accessed 2023 September 13]. https://www.portofnewport.com/port-of-newport.
- Port of Port Orford. Port of Port Orford. [accessed 2023 September 12]. https://portofportorford.org/.
- Raghavan M, Steinrücken M, Harris K, Schiffels S, Rasmussen S, DeGiorgio M, Albrechtsen A, Valdiosera C, Ávila-Arcos MC, Malaspinas AS, Eriksson A. 2015. Genomic evidence for the Pleistocene and recent population history of Native Americans. Science. 349(6250):aab3884. DOI: 10.1126/science.aab3884
- RecFIN. 2023. Report CEE001 Effort Estimates. Reports Dashboard.
- Richards S. 2012. Whale in a tangle with visiting yacht's mooring. [accessed September 16, 2023].
- Richardson WJ, Greene Jr CR, Malme Cl, Thomson DH. 1995. Marine mammals and noise. Academic press.
- Ridgway SH, Wever EG, McCormick JG, Palin J, Anderson JH. 1969. Hearing in the giant sea turtle, *Chelonia mydas*. PNAS. 64(3):884–890. doi:10.1073/pnas.64.3.884.
- Rockwood RC, Calambokidis J, Jahncke J. 2017. High mortality of blue, humpback and fin whales from modeling of vessel collisions on the U.S. West Coast suggests population impacts and insufficient protection. PLOS ONE. 12(8):e0183052. doi:10.1371/journal.pone.0183052.
- Romsos CG, Goldfinger C, Robison R, Milstein RL, Chaytor JD, Wakefield WW. 2007. Development of a regional seafloor surficial geologic habitat map for the continental margins of Oregon and Washington, USA. In: Mapping the seafloor for habitat characterization. Geological Association of Canada. p. 219-243.
- Ruppel CD, Weber TC, Staaterman ER, Labak SJ, Hart PE. 2022. Categorizing active marine acoustic sources based on their potential to affect marine animals. Journal of Marine Science and Engineering. 10(9):1278. doi:10.3390/jmse10091278.
- Saez L, Lawson D, DeAngelis M. 2021. Large whale entanglements off the U.S. West Coast, from 1982-2017. Silver Spring, MD: National Oceanic and Atmospheric Administration, U.S. Office of Protected Resources. 50 p. Report No.: NOAA-TM-NMFS-OPR-63A.
- Schwemmer P, Mendel B, Sonntag N, Dierschke V, Garthe S. 2011. Effects of ship traffic on seabirds in offshore waters: implications for marine conservation and spatial planning. Ecological Applications. 21(5):1851-1860.
- Seminoff JA, C.D. Allen, G.H. Balazs, P.H. Dutton, T. Eguchi, H.L. Hass, S.A. Hargrove, M. Jensen, D.L. Klemm, A.M. Lauritsen, S.L. MacPherson, P. Opay, E.E. Possardt, S. Pultz, E. Seney, K.S. Van Houtan, and R.S. Waples. 2015. Status review of the green turtle (*Chelonia mydas*) under the U.S. Endangered Species Act. Report No.: NOAA-TM-NMFS-SWFSC-539.
- Shields M, Cooperman A, Kreider M, Oteri F, Hemez Z, Gill L, Sharma A, Fan K, Musial W, Trowbridge M, Knipe A, et al. 2023. The Impacts of Developing a Port Network for Floating Offshore Wind Energy on the West Coast of the United States. Golden (CO): National Renewable Energy Laboratory. 169 p. Report No.: NREL/TP-5000-86864.

- Shipley TH, Houston MH, Buffler RT, Shaub FJ, Mcmillen KJ, LAOD JW, Worzel JL. 1979. Seismic evidence for widespread possible gas hydrate horizons on continental slopes and rises. AAPG bulletin. 63(12):2204-2213.
- Smith T, Masterson S. 2013. Bridging the Gaps Community Food Assessment, Coos County. [accessed 2023 September 11].
  - https://ofbportals.oregonfoodbank.org/home/partner\_support/partner\_support/community\_food\_systems/communityfoodassessments.
- Southall BL. 2005. Final report of the 2004 NOAA International Symposium: Shipping noise and marine mammals. Arlington (VA): NOAA. 40 p.
- State of Oregon Employment Department. Southwestern Oregon. [accessed 2023 September 11]. https://www.qualityinfo.org/southwestern-oregon.
- Stemp R. 1985. Observations on the effects of seismic exploration on seabirds. In: Proceedings of the Workshop on the Effects of Explosives Use in the Marine Environment; 29-31 p.
- Sydeman WJ, Poloczanska E, Reed TE, Thompson SA. 2015. Climate change and marine vertebrates. Science: Oceans and Climate. 350(6262):772-777.
- Tajalli Bakhsh T, Monim M, Simpson K, Lapierre T, Dahl J, Rowe J, Spaulding M, Group] R. 2020. Potential Earthquake, landsilde, tsunami and geohazards for the U.S. Offshore Pacific Wind Farms Camarillo (CA): U.S. Department of the Interior, Bureau of Safety and Environmental Enforcement (BSEE), and Bureau of Ocean Energy Management. Report No.: BOEM/BSEE E17PS00128.
- Tetra Tech Inc. 2010. Garden State offshore energy project plan for the deployment and operation of a meteorological data collection buoy within interim lease site, Block 7033. Prepared for Deepwater Wind, LLC.
- Tetra Tech Inc. 2015. USCG final environmental impact statement for the Port Ambrose Project deepwater port application, vol I and II. Washington (DC): U.S. Coast Guard Vessel and Facility Operating Standards. 549 p. Report No.: USCG-2013-0363.
- Tissot BN, Wakefield WW, Hixon MA, Clemons JE. 2008. Twenty years of fish-habitat studies on Heceta Bank, Oregon. Marine Habitat Mapping Technology for Alaska.203-217.
- Tolowa Dee-ni` Nation. c2006-2023a. The Acquisition of Xaa-wan'-k'wvt. Tolowa Dee-ni' Nation, CA. [accessed 20 September 2023]. https://www.tolowa-nsn.gov/246/OUR-LANDS
- Tolowa Dee-ni` Nation. c2006-2023b. Enterprises. Tolowa Dee-ni' Nation, CA. [accessed 20 September 2023]. https://www.tolowa-nsn.gov/101/Enterprises
- Trowbridge M, Lim J, Phillips S. 2022. Port of Coos Bay Port, port infrastructure assessment for offshore wind development. U.S. Department of the Interior, Bureau of Ocean Energy Management. 91 p. Report No.: OCS Study BOEM 2022-073.
- Turnpenny AW, Nedwell J. 1994. The effects on marine fish, diving mammals and birds of underwater sound generated by seismic surveys. Fawley Aquatic Research Laboratories Ltd. Consultancy report.
- U.S. Bureau of Labor Statistics. 2022. Quarterly Census of Employment and Wages: Employment and Wages Data Viewer. Data Tools. https://data.bls.gov/cew/apps/data\_views/data\_views.htm#tab=Tables.
- U.S. Census Bureau. 2022a. All sectors: Nonemployer statistics by legal form of organization and receipts size class for the U.S., States, and selected geographies: 2019. Economic Surveys.
- U.S. Census Bureau. 2022b. Quick facts, Oregon, United States. U.S. Department of Commerce, U.S. Census Bureau; [updated 2022 July 01; accessed 2023 September 15]. https://www.census.gov/quickfacts/fact/table/OR,US/PST045222.
- U.S. Navy. 2017. Criteria and thresholds for U.S. Navy acoustic and explosive effects analysis (Phase III). 183 p.
- USACE. 2023. Portland District Website. Oregon Coast. Coos Bay, Port Orford, Yaquina Bay, Chetco River. [accessed 2023 September 12]. https://www.nwp.usace.army.mil/Locations/Oregon-Coast/.

- USACE San Francisco District. Current Project. Crescent City Harbor. U.S. Army Corps of Engineers; [accessed 2023 September 13]. https://www.spn.usace.army.mil/Missions/Projects-and-Programs/Current-Projects/Crescent-City-Harbor-/.
- USACE San Francisco District. Current Project. Humboldt Harbor and Bay. U.S. Army Corps of Engineers; [accessed 2023 September 13]. https://www.spn.usace.army.mil/Missions/Projects-and-Programs/Current-Projects/Humboldt-Harbor-Bay--/.
- USCG. 2011. Pollution incidents in and around U.S. waters, a spill/release compendium: 1969–2004 and 2004–2009. U.S. Coast Guard Marine Information for Safety and Law Enforcement (MISLE) System.
- Watt JT, Brothers DS. 2021. Systematic characterization of morphotectonic variability along the Cascadia convergent margin: Implications for shallow megathrust behavior and tsunami hazards. Geosphere. 17(1):95-117.
- Western Regional Climate Center. 2023a. Station wind rose Coos Bay, Oregon. Western Regional Climate Center; [accessed 2023 Sep 15]. https://wrcc.dri.edu/cgi-bin/rawMAIN.pl?orOCOO.
- Western Regional Climate Center. 2023b. Station wind rose Red Mound, Oregon. Western Regional Climate Center [accessed 2023 Sep 15]. https://wrcc.dri.edu/cgi-bin/rawMAIN.pl?orOREM.
- Wiese FK, Montevecchi W, Davoren G, Huettmann F, Diamond A, Linke J. 2001. Seabirds at risk around offshore oil platforms in the North-west Atlantic. Marine Pollution Bulletin. 42(12):1285-1290.



### **U.S.** Department of the Interior (DOI)

The DOI protects and manages the Nation's natural resources and cultural heritage; provides scientific and other information about those resources; and honors the Nation's trust responsibilities or special commitments to American Indians, Alaska Natives, and affiliated island communities.



### **Bureau of Ocean Energy Management (BOEM)**

BOEM's mission is to manage development of U.S. Outer Continental Shelf energy and mineral resources in an environmentally and economically responsible way.

#### Appendix F: Oregon Inadvertent Discovery Plan Form Template

# ARCHAEOLOGICAL INADVERTENT DISCOVERY PLAN (IDP)

[Project Name]

[Project Manager] [Date] [SHPO case number]

### HOW TO USE THIS DOCUMENT

Archaeology consists of the physical remains of the activities of people in the past. This IDP should be followed should any archaeological sites, objects, or human remains are found. These are protected under Federal and State laws and their disturbance can result in criminal penalties.

This document pertains to the work of the Contractor, including any and all individuals, organizations, or companies associated with [the project].

#### What may be encountered

Archaeology can be found during any ground-disturbing activity. If encountered all excavation and work in the area MUST STOP. Archaeological objects vary and can include evidence or remnants of historic-era and precontact activities by humans. Archaeological objects can include but are not limited to:

- O Stone flakes, arrowheads, stone tools, bone or wooden tools, baskets, beads.
- Historic building materials such as nails, glass, metal such as cans, barrel rings, farm implements, ceramics, bottles, marbles, beads.
- o Layers of **discolored earth** resulting from hearth fire
- Structural remains such as foundations
- o Shell Middens
- **Human skeletal remains** and/or **bone fragments** which may be whole or fragmented. *For photographic examples of artifacts, please see Appendix A. (Human remains not included)*

If there is an inadvertent discovery of any archaeological objects see procedures below.

If in doubt call it in.

#### DISCOVERY PROCEDURES: WHAT TO DO IF YOU FIND SOMETHING

- 1. Stop ALL work in the vicinity of the find
- 2. Secure and protect area of inadvertent discovery with 30 meter/100 foot buffer—work may continue outside of this buffer
- 3. Notify Project Manager and Agency Official
- 4. Project Manager will need to contact a professional archaeologist to assess the find.
- 5. If archaeologist determines the find is an archaeological site or object, contact SHPO. If it is determined to *not* be archaeological, you may continue work.

#### **HUMAN REMAINS PROCEDURES**

1. If it is believed the find may be human remains, stop ALL work.

- 2. Secure and protect area of inadvertent discovery with 30 meter/100 foot buffer, then work may continue outside of this buffer with caution.
- 3. Cover remains from view and protect them from damage or exposure, restrict access, and leave in place until directed otherwise. **Do not take photographs. Do not speak to the media**.
- 4. Notify:
  - Project Manager
  - Agency Official
  - Oregon State Police **DO NOT CALL 911**
  - SHPO
  - LCIS
  - Appropriate Native American Tribes
- 5. If the site is determined not to be a crime scene by the Oregon State Police, do not move anything! The remains will continue to be *secured in place* along with any associated funerary objects, and protected from weather, water runoff, and shielded from view.
- 6. Do not resume any work in the buffered area until a plan is developed and carried out between the State Police, SHPO, LCIS, and appropriate Native American Tribes and you are directed that work may proceed.

#### **CONTACT INFORMATION**

- Project Manager, [Name]: [555-555-5555]
- Agency Official, [Name]: [555-555-5555]
- Contracted Archaeologist, [Name]: [555-555-5555]
- Oregon State Police, Lt. Craig Heuberger: 503-508-0779 cheuber@osp.oregon.gov
- Oregon State Historic Preservation Office (SHPO),
  - o [SHPO archaeologist who reviewed submission]: [number]
  - o Asst. State Archaeologist, John Pouley: 503-480-9164
  - o GIS Archaeologist, Jamie French: 503-979-7580
- LCIS, Mitch Sparks: 503-986-1086
- Appropriate Tribes
  - [add tribes as provided by LCIS]

#### CONFIDENTIALITY

[The project] and employees shall make their best efforts, in accordance with federal and state law, to ensure that its personnel and contractors keep the discovery confidential. The media, or any third-party member or members of the public are not to be contacted or have information regarding the discovery, and any public or media inquiry is to be reported to [lead agency]. Prior to any release, the responsible agencies and Tribes shall concur on the amount of information, if any, to be released to the public.

To protect fragile, vulnerable, or threatened sites, the National Historic Preservation Act, as amended (Section 304 [16 U.S.C. 470s-3]), and Oregon State law (ORS 192.501(11)) establishes that the location of archaeological sites, both on land and underwater, shall be confidential.

# APPENDICES AND SUPPLEMENTARY MATERIALS

A. Visual reference and examples of archaeology

[B. Relevant maps such as APE and monitoring areas if relevant]