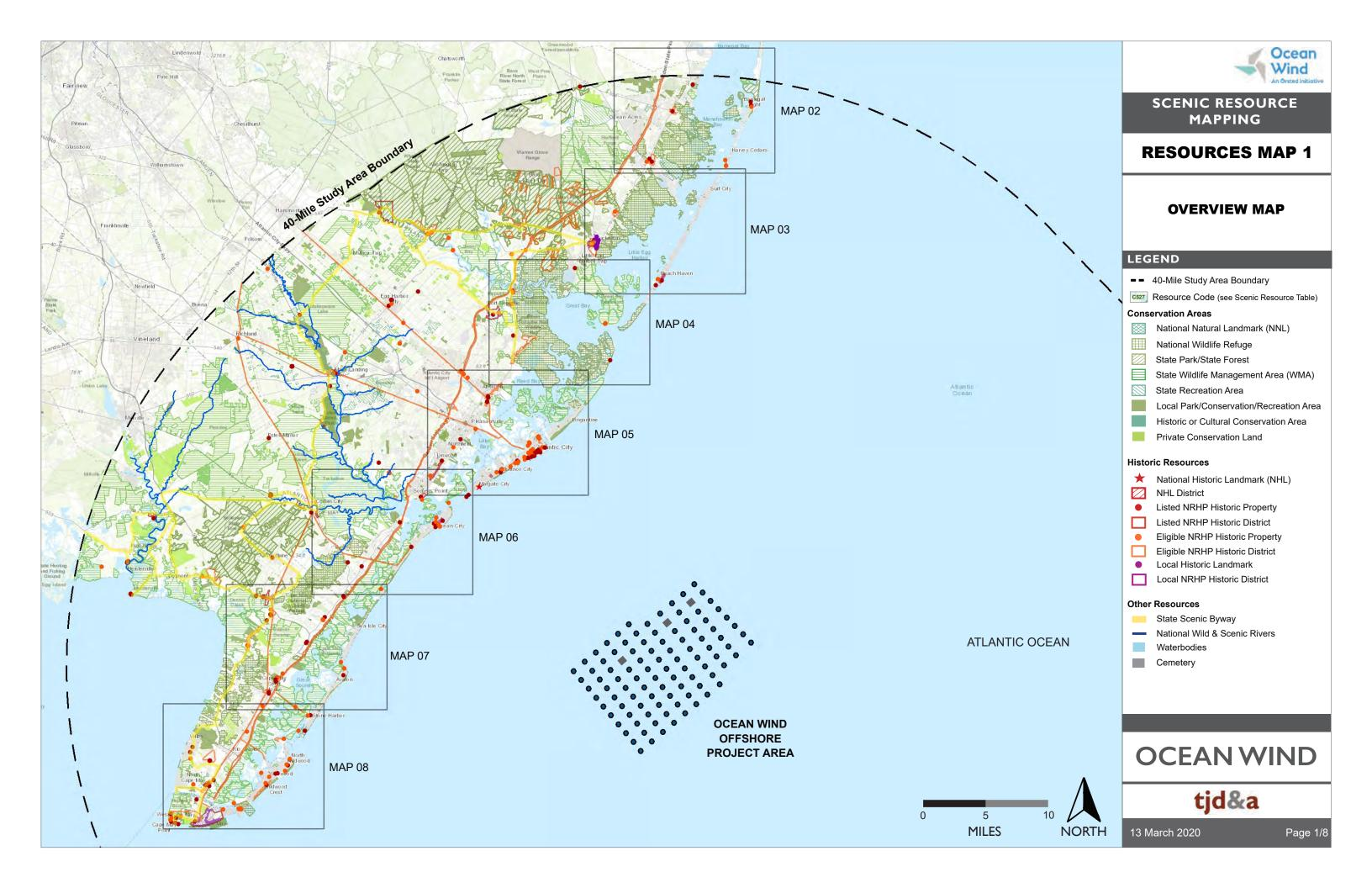


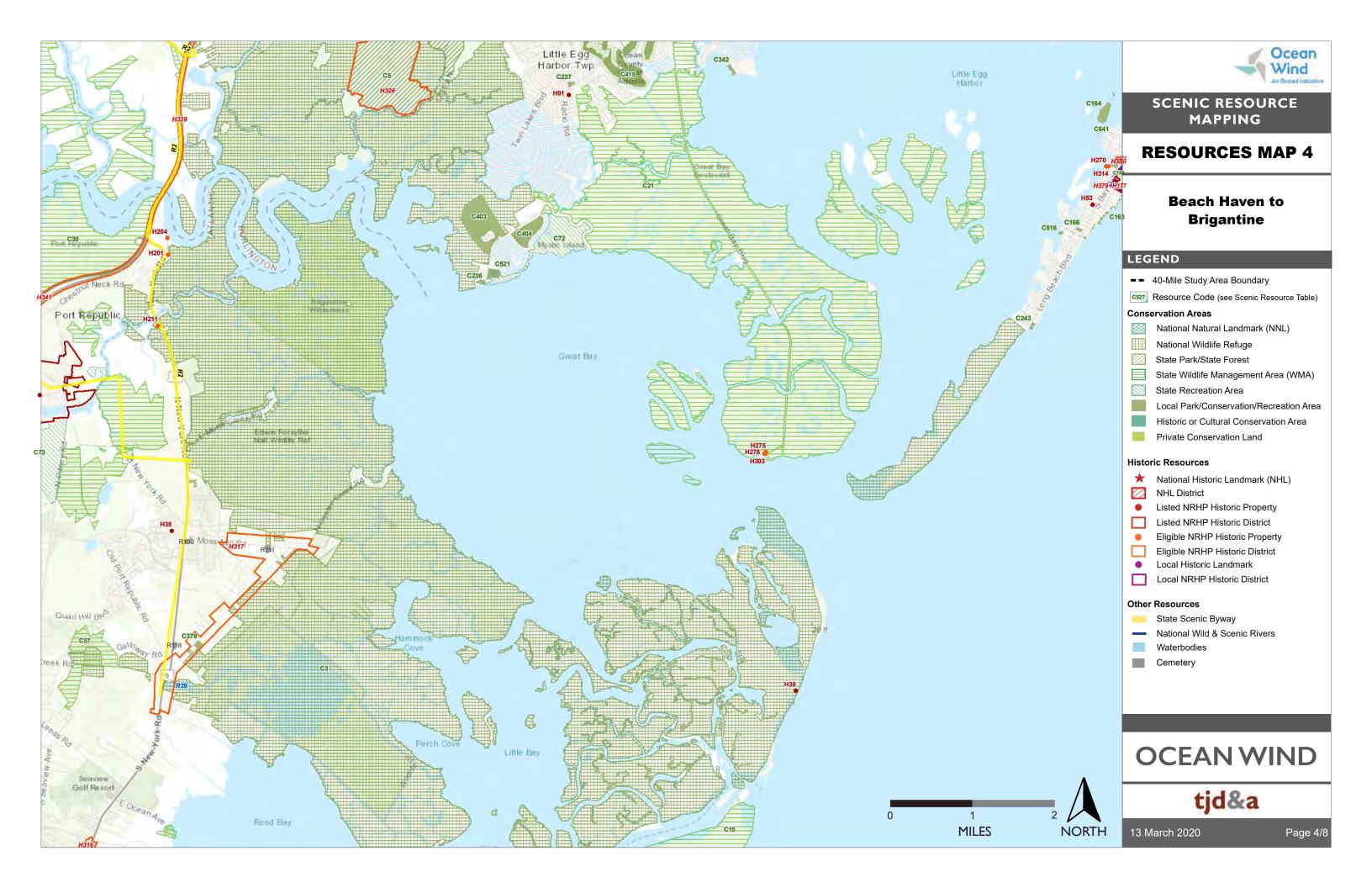
VIA Appendix B Scenic Resource Table

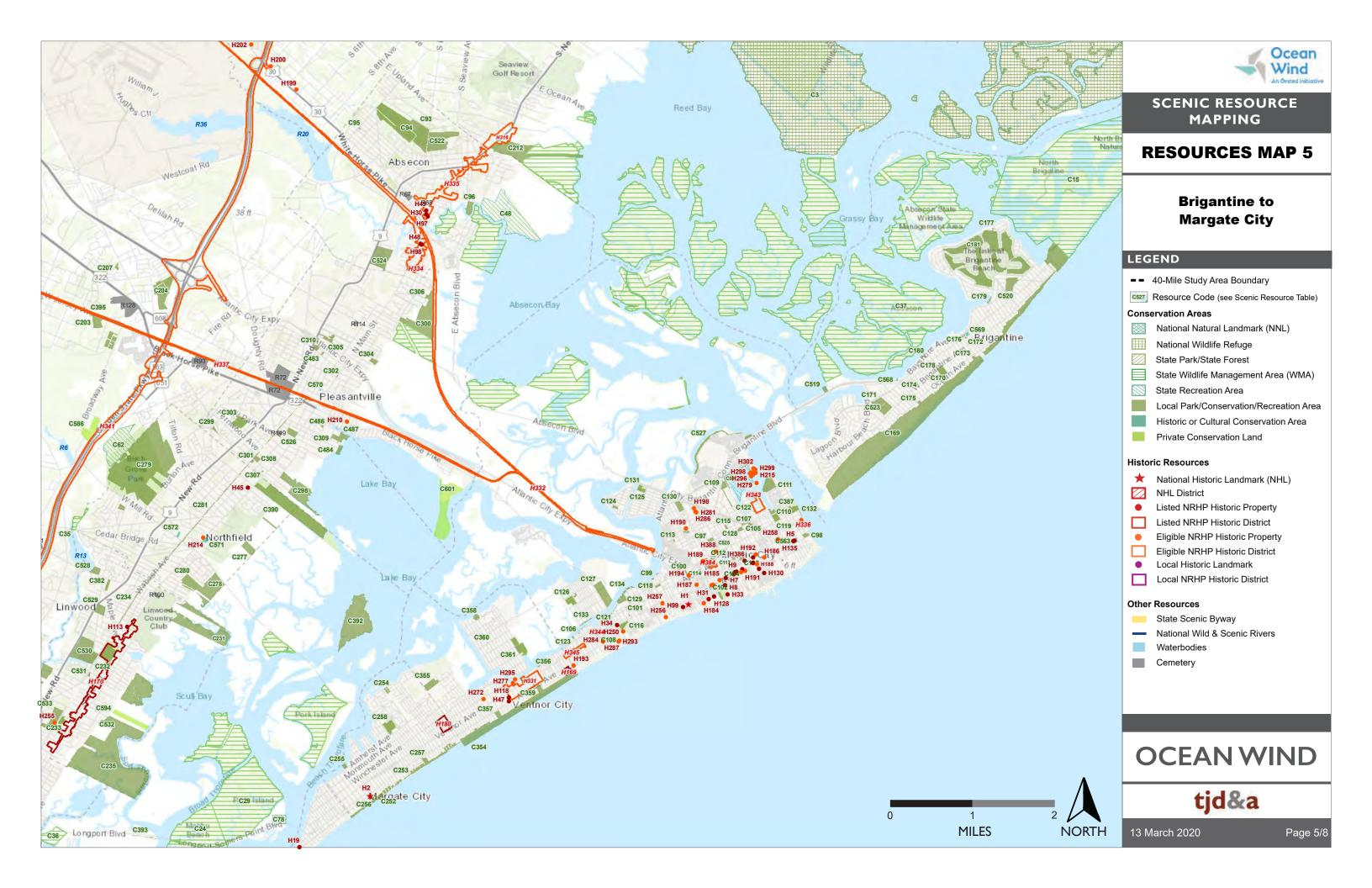
Ocean Wind Visual Impact Assessment Report 1 March 2021

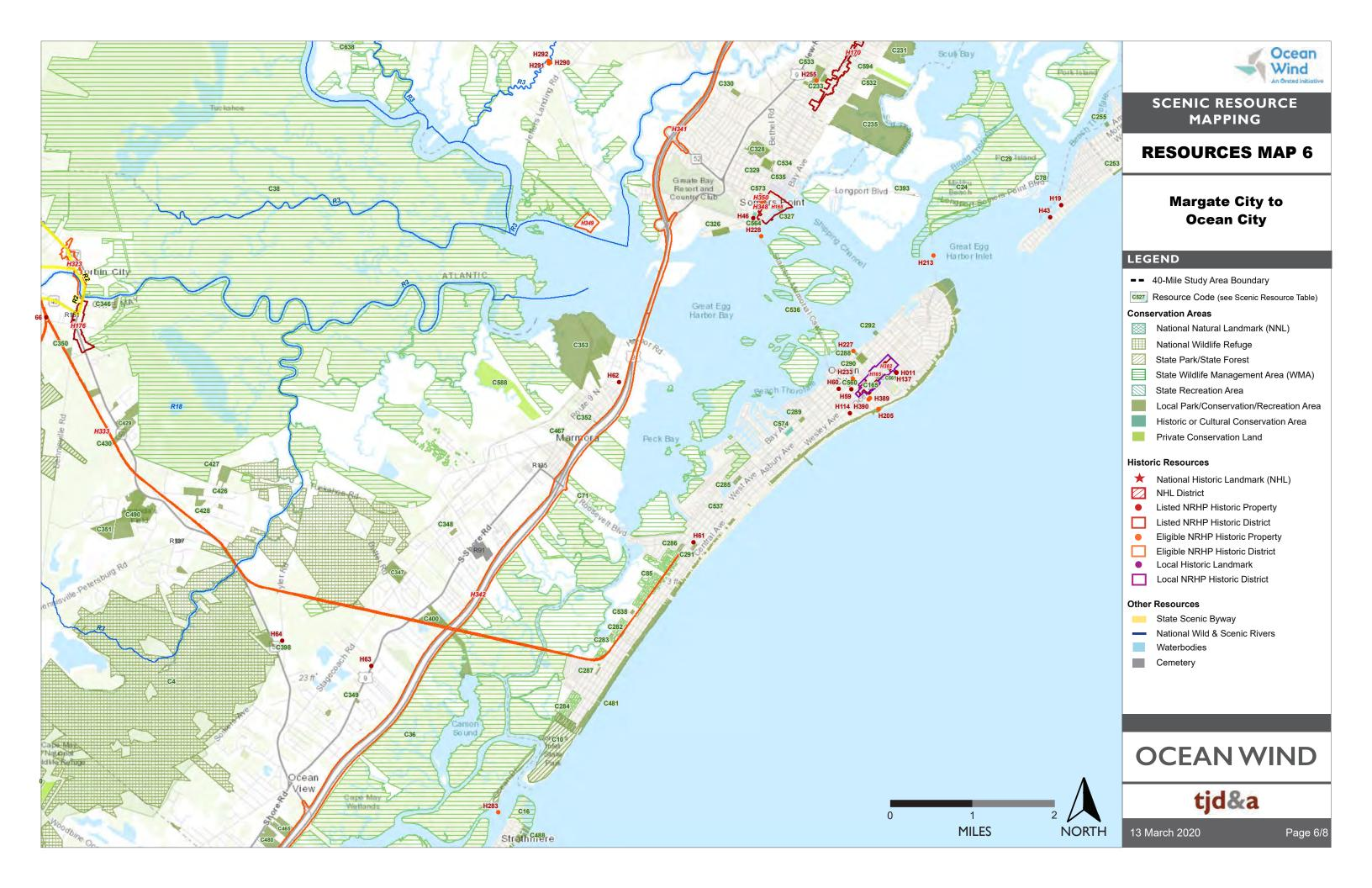


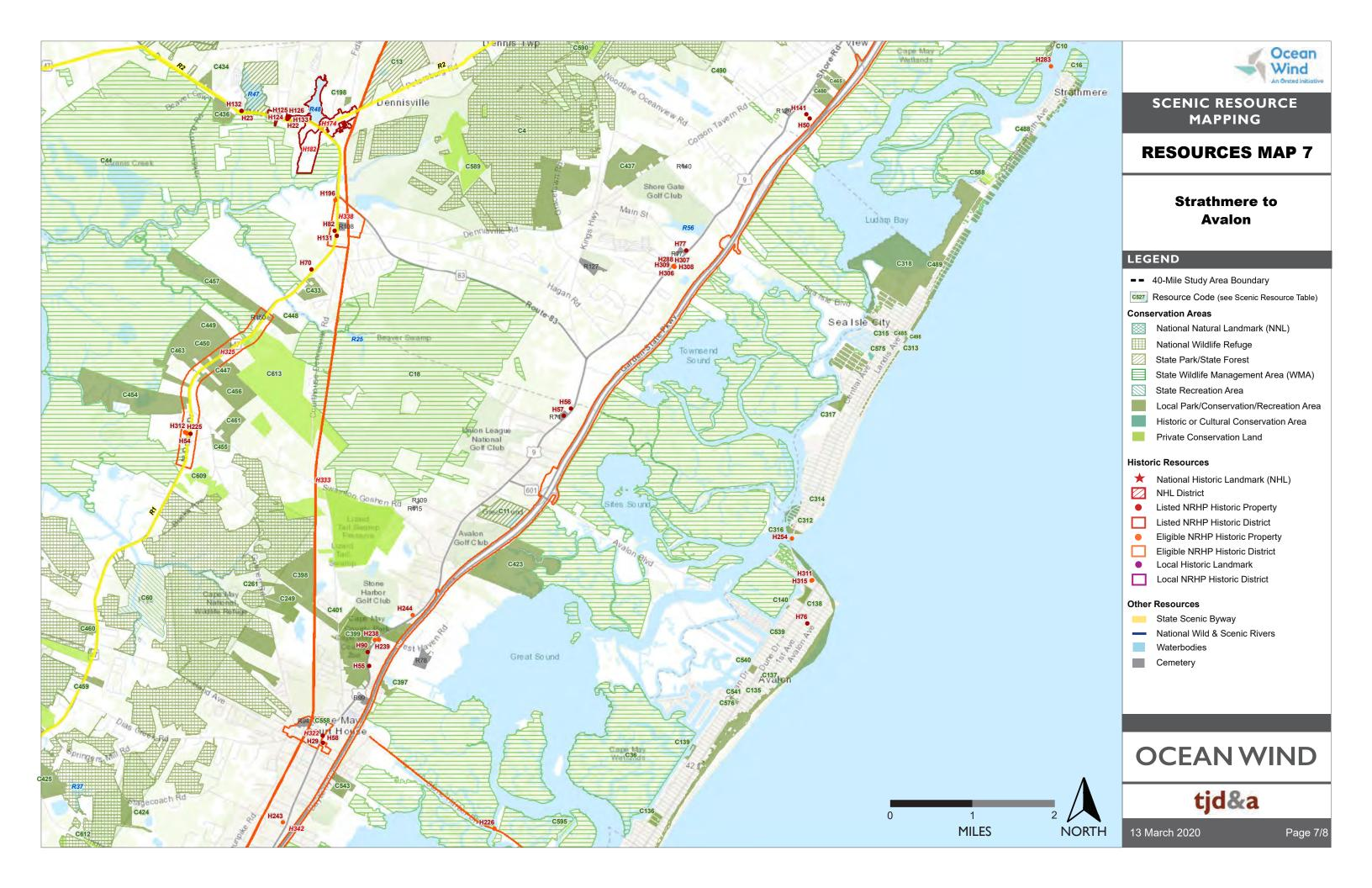
















Resource Code	Resource Name	Municipality	County	Distance to Closest Turbine (miles)	Visibility Hub Height (DSM + DTM)	Visibility Blade Height (DSM + DTM)
CONSERV	ATION AREAS					
National Nat	ural Monument					
C001	Stone Harbor Bird Sanctuary	Stone Harbor	Cape May	20.45	1	1
C002	Manahawkin Bottomland Hardwood Forest	Stafford	Ocean	32.13	1	1
National Wil	dlife Refuge					
C003	Edwin B. Forsythe National Wildlife Refuge	Barnegat, Eagleswood, Galloway, Little Egg Harbor, Long Beach, Ocean Township, Port Republic, Stafford	Atlantic, Burlington, Ocean	18.13	1	1
C004	Cape May National Wildlife Refuge	Dennis Township, Lower Township, Middle Township, Upper Township	Cape May	19.10	1	1
State Park / 3	State Forest					
C005	Bass River State Forest	Barnegat, Bass River Township, Eagleswood, Little Egg Harbor, Stafford Township, Woodland Township	Burlington, Ocean	27.40	1	1
C006	Penn State Forest	Bass River Township, Washington	Burlington	39.05	0	0
C007	Wharton State Forest	Bass River Township, Mullica Township, Washington	Atlantic, Burlington	32.57	0	0
C008	Barnegat Lighthouse State Park	Barnegat Light	Ocean	38.49	0	0
C009	Cape May Point State Park	Lower Township	Cape May	32.21	0	0
C010	Corsons Inlet State Park	Ocean City, Upper Township	Ocean	16.16	1	1
C011	Great Sound State Park	Middle Township	Cape May	21.71	0	0
C012	Island Beach State Park	Berkeley, Long Beach, Ocean Township	Ocean	38.13	1	1
C013	Belleplain State Forest	Dennis Township, Maurice River Township, Upper Township, Woodbine	Cape May, Cumberland	23.05	0	0
State Wildlife	e Management Area					
C014	Barnegat Bay Waterfront	Ocean Township	Ocean	38.55	0	1
C015	North Brigatine Natural Area	Brigantine	Atlantic	16.68	1	1
C016	Strathmere Natural Area	Upper Township	Cape May	16.17	1	1
C017	Mizpah Fire Tower	Hamilton	Atlantic	36.22	0	0
C018	Beaver Swamp Wildlife Management Area	Dennis Township, Middle Township	Cape May	19.55	0	0
C019	Cox Hall Creek Wildlife Management Area	Lower Township	Cape May	31.14	0	0
C020	Egg Island Wildlife Management Area	Commercial Township	Cumberland	35.47	0	0
C021	Great Bay Boulevard Wildlife Management Area	Little Egg Harbor	Ocean	21.65	0	0
C022	Greenwood Forest Wildlife Management Area	Barnegat	Ocean	39.67	0	0
C023	Higbee Beach Wildlife Management Area	Lower Township	Cape May	32.02	0	0
C024	Malibu Beach Wildlife Management Area	Egg Harbor	Atlantic	16.66	0	0
C025	Maple Lake Wildlife Management Area	Estell Manor	Atlantic	26.37	0	0
	·	Millville			0	0
C026	Menantico Ponds Wildlife Management Area		Cumberland	37.49	·	
C027	Millville Wildlife Management Area	Commercial Township, Millville Buena Vista, Estell Manor, Maurice River Township,	Cumberland	34.61	0	0
C028	Peaslee Wildlife Management Area	Millville, Upper Township, Vineland, Weymouth	Atlantic, Cumberland	26.10	0	0
C029	Pork Island Wildlife Management Area	Egg Harbor	Atlantic	16.60	1	1
C030	Port Republic Wildlife Management Area	Galloway, Port Republic	Atlantic	25.03	0	0
C031	Sedge Island Wildlife Management Area	Ocean Township	Ocean	0.00	0	0
C032	Stafford Forge Wildlife Management Area	Eagleswood, Little Egg Harbor, Stafford	Ocean	31.88	1	1



Resource Code	Resource Name	Municipality	County	Distance to Closest Turbine (miles)	Visibility Hub Height (DSM + DTM)	Visibility Blade Height (DSM + DTM)
C033	Swan Bay Wildlife Management Area	Bass River Township, Washington	Burlington	28.18	0	1
C034	Wading River Wildlife Management Area	Bass River Township	Burlington	31.47	0	0
C035	Wildlife Management Area	Northfield	Atlantic	20.85	0	0
C036	Cape May Coastal Wetlands Wildlife Management Area	Avalon, Dennis Township, Ocean City, Middle Township, Lower Township, Sea Isle City, Upper Township	Cape May	16.22	1	1
C037	Absecon Wildlife Management Area	Absecon, Atlantic City, Brigantine, Galloway, Pleasantville	Atlantic	16.76	1	1
C038	Tuckahoe Wildlife Management Area	Corbin City, Egg Harbor Township, Estell Manor, Somers Point, Upper Township	Atlantic, Cape May	18.60	1	1
C039	Cape Island Wildlife Management Area	Lower Township	Cape May	26.61	0	1
C040	Heislerville Wildlife Management Area	Commercial, Maurice River Township	Cumberland	29.43	1	1
C041	Hammonton Creek Wildlife Management Area	Egg Harbor, Galloway, Mullica Township	Atlantic	27.86	0	0
C042	Great Egg Harbor River Wildlife Management Area	Buena Vista, Folsom, Hamilton, Weymouth	Atlantic	28.03	0	0
C043	Makepeace Lake Wildlife Management Area	Hamilton, Mullica Township	Atlantic	29.37	0	0
C044	Dennis Creek Wildlife Management Area	Dennis Township, Middle Township	Cape May	24.60	1	1
State Recrea	ation or Conservation Area					
C045	County Open Space	Little Egg Harbor	Ocean	31.14	0	0
C046	Harbor Group Tpl Partnership	Little Egg Harbor	Ocean	30.08	0	0
C047	Barnegat Bay Watershed	Stafford Township	Ocean	37.27	0	0
C048	Absecon Creek Boat Ramp	Absecon	Atlantic	20.27	1	1
C049	McKeetown Fire Tower	Egg Harbor	Atlantic	25.85	0	0
C050	Strawberry Field Aviation Facility	Hamilton	Atlantic	31.82	0	0
C051	Senator Frank S. Farley State Marina	Atlantic City	Atlantic	16.30	0	1
C052	Forest Fire Div C Headquarters	Hamilton	Atlantic	29.75	0	0
C053	Allen's Woods Preserve	Hamilton	Atlantic	39.21	0	0
C054	Babcock Creek Preserve	Hamilton	Atlantic	29.59	0	0
C055	Bears Head Preserve	Buena Vista, Hamilton	Atlantic	31.62	0	0
C056	Bennet Bogs Preserve	Lower Township	Cape May	30.16	0	0
C057	Catawba Preserve	Estell Manor, Weymouth	Atlantic	26.92	0	0
C058	Danenhauer Preserve	Hamilton	Atlantic	29.97	0	0
C059	Dr. Charles Breedis Preserve	Hamilton	Atlantic	36.73	0	0
C060	Frye Preserve	Middle Township	Cape May	26.15	0	0
C061	Hamilton Preserve	Egg Harbor, Hamilton	Atlantic	25.55	0	0
C062	Heathercroft Preserve	Egg Harbor	Atlantic	21.17	0	0
C063	Hirst Ponds Preserve	Galloway	Atlantic	27.92	0	0
C064	John's Woods Preserve	Hamilton	Atlantic	35.38	0	0
C065	Kislow Preserve	Stafford	Ocean	31.44	0	1
C066	Lazarus Preserve	Stafford	Ocean	34.69	0	0
C067	Lin Lee Preserve	Barnegat	Ocean	37.77	0	0
C068	Little Mill Preserve	Mullica Township	Atlantic	37.87	0	0
C069	Makepeace Preserve	Mullica Township	Atlantic	35.90	0	0



Resource Code	Resource Name	Municipality	County	Distance to Closest Turbine (miles)	Visibility Hub Height (DSM + DTM)	Visibility Blade Height (DSM + DTM)
C070	Mankiller Preserve	Hamilton, Galloway	Atlantic	28.26	0	0
C071	Miller Creek Marsh Preserve	Upper Township	Cape May	17.41	0	1
C072	Mystic Island Preserve	Little Egg Harbor	Ocean	25.02	1	1
C073	Nacote Creek Preserve	Port Republic	Atlantic	25.59	0	0
C074	Pancoast Preserve	Buena Vista	Atlantic	39.24	0	0
C075	Panther Branch Preserve	Buena Vista, Vineland	Atlantic, Cumberland	39.91	0	0
C076	Pleasant Mills Preserve	Mullica Township	Atlantic	37.46	0	0
C077	Pomona Woods Preserve	Hamilton	Atlantic	26.94	0	0
C078	Risley Channel Preserve	Egg Harbor	Atlantic	16.43	0	1
C079	Sharps Branch Preserve	Vineland	Cumberland	37.95	0	0
C080	Shorebirds Environmental Concern Preserve	Maurice River Township	Cumberland	33.65	0	0
C081	Shorebirds Moores Beach Preserve	Maurice River Township	Cumberland	32.77	1	1
C082	Shorebirds Reeds Beach Douglas Preserve	Middle Township	Cape May	27.88	0	0
C083	Shorebirds Skills Beach Preserve	Lower Township	Cape May	31.23	0	0
C084	Shorebirds Tolz Beach Preserve	Lower Township	Cape May	32.04	0	0
C085	Stacherski Preserve	Ocean City	Cape May	16.22	0	0
C086	Thompsontown Preserve	Hamilton	Atlantic	27.19	0	0
C087	Three Rivers Preserve	Hamilton	Atlantic	33.06	0	0
C088	Warren Grove Bogs Preserve	Stafford	Ocean	38.37	0	0
C089	Watering Race Preserve	Hamilton	Atlantic	31.88	0	0
C090	Spicers Creek Boat Access	Lower Township	Cape May	30.67	0	0
C091	Cape May Beach	Cape May	Cape May	32.02	0	1
C092	New Jersey Department of Environmental Protection Easement 31 8	Ocean Township	Ocean	39.34	0	0
Local Park,	Conservation, and Recreation Area					
C093	Jonathan Pitney Recreation Complex	Absecon	Atlantic	22.22	0	0
C094	Pitney Recreation Park	Absecon	Atlantic	21.91	0	0
C095	Senior Citizens Park	Absecon	Atlantic	22.57	0	0
C096	Absecon Water Access	Absecon	Atlantic	20.97	1	1
C097	All Wars Memorial Playground	Atlantic City	Atlantic	16.02	0	0
C098	Altman Park	Atlantic City	Atlantic	15.54	1	1
C099	Arizona Avenue and Bay Memorial Park	Atlantic City	Atlantic	15.98	0	0
C100	Atlantic City Expressway Park	Atlantic City	Atlantic	15.78	0	0
C101	Boston Avenue Park	Atlantic City	Atlantic	15.76	0	0
C102	Brighton Park	Atlantic City	Atlantic	15.33	1	1
C103	Center City Park	Atlantic City	Atlantic	15.65	0	0
C104	Civil Rights Garden	Atlantic City	Atlantic	15.55	0	0
C105	Clock Tower Park	Atlantic City	Atlantic	16.01	0	0
C106	Delancy Park	Atlantic City	Atlantic	15.92	0	0
C107	Delaware Avenue Park	Egg Harbor	Atlantic	15.97	0	0
C108	Dover Avenue Park	Atlantic City	Atlantic	15.74	0	0



Resource Code	Resource Name	Municipality	County	Distance to Closest Turbine (miles)	Visibility Hub Height (DSM + DTM)	Visibility Blade Height (DSM + DTM)
C109	Dwayne E Harris Memorial Park	Atlantic City	Atlantic	16.27	0	0
C110	Fishermans Park	Atlantic City	Atlantic	15.97	0	0
C111	Garders Basin Park	Atlantic City	Atlantic	16.25	0	1
C112	Harold R Brown Memorial Park	Atlantic City	Atlantic	15.79	0	0
C113	Horace Bryant Playground	Atlantic City	Atlantic	16.24	0	0
C114	Light House Park	Stafford	Ocean	15.73	0	0
C115	North Carolina Avenue Park	Atlantic City	Atlantic	16.06	0	0
C116	ODonnell Park	Atlantic City	Atlantic	15.66	1	1
C117	Police and Firefighters Memorial - Alexander Park	Atlantic City	Atlantic	15.68	0	0
C118	Texas Avenue Park	Atlantic City	Atlantic	15.86	0	0
C119	Uptown Park	Atlantic City	Atlantic	15.87	0	0
C120	Weekes Westside Memorial Park	Atlantic City	Atlantic	16.26	0	0
C121	Winchester Avenue Park	Atlantic City	Atlantic	15.84	0	0
C122	Edith Donaldson Playground	Atlantic City	Atlantic	16.09	0	0
C123	Kingston Avenue Playground	Atlantic City	Atlantic	15.91	0	0
C124	Lagoon Playground	Atlantic City	Atlantic	16.94	0	0
C125	Maud Greene Playground	Atlantic City	Atlantic	16.95	0	0
C126	Annapolis Avenue Recreation Complex	Atlantic City	Atlantic	16.25	0	0
C127	Bader Field	Atlantic City	Atlantic	15.99	0	0
C128	Boys Club Recreation Complex	Atlantic City	Atlantic	15.97	0	0
C129	Pete Pallitto Field	Atlantic City	Atlantic	15.94	0	0
C130	Pop Llyd Stadium and Field	Atlantic City	Atlantic	16.52	0	0
C131	Royal Field - Venice Park	Atlantic City	Atlantic	16.97	0	0
C132	Main Avenue Promenade	Atlantic City	Atlantic	15.67	1	1
C133	South Boulevard Promenade	Atlantic City	Atlantic	15.99	0	0
C134	Sunset Avenue Promenade	Atlantic City	Atlantic	15.89	0	0
C135	Avalon & Stone Harbor Beaches	Avalon, Stone Harbor	Cape May	17.93	1	1
C136	Armacoast Park	Avalon	Cape May	20.23	0	0
C137	Avalon Borough Public Park	Avalon	Cape May	18.59	1	1
C138	Grace O'Brien Park	Avalon	Cape May	18.21	0	0
C139	Baypark Marina	Avalon	Cape May	19.72	0	0
C140	Avalon Sport Fishing Center	Avalon	Cape May	18.49	0	0
C141	Atlantic Ocean Beachfront	Barnegat Light	Ocean	37.25	1	1
C142	Borough Ballfield	Barnegat Light	Ocean	38.11	0	0
C143	Barnegat Boat Launch	Barnegat Light	Ocean	38.09	0	0
C144	Barnegat Light Borough 1	Barnegat Light	Ocean	36.85	1	1
C145	Conklin Island	Barnegat	Ocean	37.09	0	1
C146	Frederick A Watts Recreation Complex at Rose Hill	Barnegat	Ocean	38.63	0	0
C147	Barnegat Beach	Barnegat	Ocean	37.63	0	1



Resource Code	Resource Name	Municipality	County	Distance to Closest Turbine (miles)	Visibility Hub Height (DSM + DTM)	Visibility Blade Height (DSM + DTM)
C148	Beverly Drive Park	Barnegat	Ocean	38.67	0	0
C149	Bilge Avenue Park	Barnegat	Ocean	37.05	0	0
C150	Community Center Park	Barnegat	Ocean	38.04	0	0
C151	Eagle Park	Barnegat	Ocean	37.63	0	0
C152	First Street Park	Barnegat	Ocean	38.58	0	0
C153	Georgetown Boulevard Park	Barnegat	Ocean	36.56	0	0
C154	Lower Shore Road Park	Barnegat	Ocean	36.49	0	0
C155	Meadowedge Park	Barnegat	Ocean	37.27	0	0
C156	Village Drive Park	Barnegat	Ocean	36.98	0	0
C157	Volunteer and Veterans Park	Barnegat	Ocean	37.61	0	0
C158	Water Street Park	Barnegat	Ocean	37.41	0	0
C159	Koradigo Cove Pirate Park	Barnegat	Ocean	38.67	0	0
C160	Youth Sports Complex	Barnegat	Ocean	38.73	0	0
C161	Barnegat Municipal Dock	Barnegat	Ocean	37.24	0	1
C162	Beach Pavillion	Beach Haven	Ocean	24.31	1	1
C163	Beach Haven Public Beach	Beach Haven	Ocean	23.58	1	1
C164	Parker Island Bird Sanctuary	Beach Haven	Ocean	24.96	0	1
C165	Veterans Memorial Park	Egg Harbor, Ocean City	Atlantic, Cape May	15.90	0	0
C166	Borough Ball Field	Beach Haven	Ocean	23.66	0	0
C167	Taylor Avenue Waterfront	Beach Haven	Ocean	25.02	0	0
C168	Public Park Playground	Beach Haven	Ocean	24.38	0	0
C169	Brigantine Public Beach	Brigantine	Atlantic	15.82	1	1
C170	26Th Street Park And Lot	Brigantine	Atlantic	16.27	1	1
C171	42nd Street Recreation Area	Brigantine	Atlantic	16.43	0	0
C172	15th Street Basketball Court	Brigantine	Atlantic	16.54	0	0
C173	16th Street Park	Brigantine	Atlantic	16.30	1	1
C174	32nd Street Veterans Memorial Park	Brigantine	Atlantic	16.55	0	0
C175	35th Street Park	Brigantine	Atlantic	16.26	1	1
C176	Haneman Park	Brigantine	Atlantic	16.58	0	0
C177	East Shore Drive Tot Lots	Brigantine	Atlantic	17.47	0	0
C178	26th Street Recreation	Brigantine	Atlantic	16.35	1	1
C179	6th Street Boat Ramp	Brigantine	Atlantic	16.74	0	0
C180	City Dock	Brigantine	Atlantic	16.68	0	0
C181	Brigantine Golf Course	Brigantine	Atlantic	16.80	0	1
C182	Michael Debbi Park	Buena Vista	Atlantic	37.77	0	0
C183	Cape May Beachfront	Cape May	Cape May	30.00	1	1
C184	Colonial House Park	Cape May	Cape May	31.83	0	0
C185	Harry Lozour Park	Cape May	Cape May	31.44	0	0
C186	Mini Park	Cape May	Cape May	31.15	0	0
C187	Physick Estate Park	Cape May	Cape May	31.31	0	0
C188	Rotary Park	Cape May	Cape May	32.00	0	0



Resource Code	Resource Name	Municipality	County	Distance to Closest Turbine (miles)	Visibility Hub Height (DSM + DTM)	Visibility Blade Height (DSM + DTM)
C189	Lafayette Street Playground	Cape May	Cape May	31.75	0	0
C190	Cape May Ave Park	Cape May	Cape May	30.88	0	0
C191	Harborview Park	Cape May	Cape May	30.28	0	1
C192	Wm Moore Tennis Club	Cape May	Cape May	31.37	0	0
C193	Lafayette Street Park	Cape May	Cape May	31.62	0	0
C194	Cape May Point Beach	Cape May Point	Cape May	33.89	0	0
C195	S Garden Park	Commercial Township	Cumberland	38.18	0	0
C196	J Morie Field	Commercial Township	Cumberland	37.03	0	0
C197	Commercial Township Parcels	Commercial Township	Cumberland	36.10	0	0
C198	Dennis Township Little League	Dennis Township	Cape May	24.66	0	0
C199	Nature Trail	Eagleswood	Ocean	30.22	0	0
C200	Municipal Boat Slip	Eagleswood	Ocean	29.74	0	0
C201	Eagleswood Fishing Pier	Eagleswood	Ocean	28.22	1	1
C202	Franny R Playground	Egg Harbor	Atlantic	31.96	0	0
C203	Broadway Park	Egg Harbor	Atlantic	22.26	0	0
C204	Childs Kirk Park	Egg Harbor	Atlantic	22.19	0	0
C205	Delilah Oaks Park	Egg Harbor	Atlantic	24.25	0	0
C206	Egg Harbor Township Regional Park	Egg Harbor	Atlantic	22.65	0	0
C207	Elm Avenue Park	Egg Harbor	Atlantic	22.95	0	0
C208	English Creek Park	Egg Harbor	Atlantic	23.74	0	0
C209	Tony Canale Park	Egg Harbor	Atlantic	24.32	0	0
C210	Galloway Township Baseball Field	Galloway	Atlantic	26.69	0	0
C211	Galloway Park	Galloway	Atlantic	26.86	0	0
C212	Glenn Park	Galloway	Atlantic	20.93	1	1
C213	Pine Needle Park	Galloway	Atlantic	31.77	0	0
C214	Veterans Park	Galloway	Atlantic	27.08	0	0
C215	Galloway Sports Fields	Galloway	Atlantic	25.62	0	0
C216	Gabriel Memorial Field	Galloway	Atlantic	26.65	0	0
C217	Municipal Ballfields	Galloway	Atlantic	23.66	0	0
C218	Patriot Lake	Galloway	Atlantic	23.41	0	0
C219	Pinehurst West	Galloway	Atlantic	24.51	0	0
C220	War Memorial Park	Hamilton	Atlantic	30.35	0	0
C221	Underhill Park	Hamilton	Atlantic	29.95	0	0
C222	Clover Leaf Lakes	Hamilton	Atlantic	30.70	0	0
C223	Liepe Farm Fields	Hamilton	Atlantic	28.34	0	0
C224	Cobyre Field	Hamilton	Atlantic	28.55	0	0
C225	Hardings Lake Ballfields	Hamilton	Atlantic	31.43	0	0
C226	Hickory Street Recreation	Hamilton	Atlantic	30.38	0	0
C227	Boyer Ave Recreation Complex	Hammonton	Atlantic	0.00	0	0
C228	Ninth Street Park	Hammonton	Atlantic	0.00	0	0
C229	Public Bayside Beach	Harvey Cedars	Ocean	34.33	0	0



Resource Code	Resource Name	Municipality	County	Distance to Closest Turbine (miles)	Visibility Hub Height (DSM + DTM)	Visibility Blade Height (DSM + DTM)
C230	Harvey Cedars Recreation	Harvey Cedars	Ocean	33.52	0	0
C231	Linwood Conservation Parcels	Linwood	Atlantic	18.37	1	1
C232	All Wars Mem Park	Linwood	Atlantic	19.33	0	0
C233	Hartshorn Park	Linwood	Atlantic	19.13	0	0
C234	Linwood Bike Path	Linwood	Atlantic	19.63	0	0
C235	Meadowland	Linwood	Atlantic	17.86	1	1
C236	Mystic Beach	Little Egg Harbor	Ocean	25.10	1	1
C237	Mystic Island Park	Little Egg Harbor	Ocean	26.95	0	0
C238	Parkerstown Park	Little Egg Harbor	Ocean	28.15	1	1
C239	Parkertown Tot Lot	Little Egg Harbor	Ocean	30.92	0	0
C240	Little Egg Harbor Sports Complex	Little Egg Harbor	Ocean	29.62	0	0
C241	Municipal Beach and Tennis Court	Long Beach	Ocean	35.45	1	1
C242	Bayview Park	Long Beach	Ocean	28.06	1	1
C243	Beach Haven Heights Park	Long Beach	Ocean	22.57	1	1
C244	Tennis Court	Long Beach	Ocean	32.41	1	1
C245	N Old Whaling Lane Park	Long Beach	Ocean	26.46	0	0
C246	New Jersey And 8Th	Lower Township	Cape May	32.86	0	0
C247	The Meadows	Cape May Point, Lower Township	Cape May	31.49	0	0
C248	Millman Field	Lower Township	Cape May	30.32	0	0
C249	Clarence Davies Sports Complex	Middle Township	Cape May	24.49	0	0
C250	Bennetts Crossing	Lower Township	Cape May	29.80	0	0
C251	Mitnick Field	Lower Township	Cape May	31.95	0	0
C252	Atlantic Coast Public Beach	Margate City	Atlantic	15.82	1	1
C253	Long Port Public Beach	Margate City	Atlantic	15.80	1	1
C254	Minnie Creek Wetlands	Margate City	Atlantic	16.83	0	1
C255	Amherst Avenue Waterfront Park	Margate City	Atlantic	16.47	0	0
C256	Lucy Park	Margate City	Atlantic	15.97	1	1
C257	Senior Citizen Park	Margate City	Atlantic	15.87	1	1
C258	Jerome Avenue Recreation Complex	Margate City	Atlantic	16.42	0	0
C259	Delmont Rec Lot	Maurice River Township	Cumberland	31.74	0	0
C260	Maurice River Township Recreation Area	Maurice River Township	Cumberland	34.25	0	0
C261	Clarence Georgiana Davies Sports Complex	Middle Township	Cape May	24.84	0	0
C262	Reeds Beach Jetty	Middle Township	Cape May	27.90	0	0
C263	Cape May County Park South	Middle Township, Upper Township	Cape May	28.78	0	0
C264	Rio Grande Park	Middle Township	Cape May	28.00	0	0
C265	Shellbay Ave Park	Middle Township	Cape May	24.20	0	1
C266	Fort Apache Recreation	Middle Township	Cape May	28.81	0	0
C267	Martin Luther King Junior Center	Middle Township	Cape May	26.64	0	0
C268	Laurel Lake	Millville	Cumberland	38.38	0	0
C269	Mullica Recreation Park	Milddle Township	Cape May	36.49	0	0
C270	Wildwood Beaches	North Wildwood, Wildwood	Cape May	23.37	1	1



Resource Code	Resource Name	Municipality	County	Distance to Closest Turbine (miles)	Visibility Hub Height (DSM + DTM)	Visibility Blade Height (DSM + DTM)
C271	Margaret Mace Memorial Park	North Wildwood	Cape May	23.55	1	1
C272	Chester Athletic Field	North Wildwood	Cape May	24.05	0	0
C273	North Wildwood Public Boat Ramp	North Wildwood	Cape May	23.91	0	0
C274	Hereford Inlet Fishing Pier	North Wildwood	Cape May	23.49	1	1
C275	Doggie Island Sanctuary	North Wildwood	Cape May	24.63	0	0
C276	North Wildwood 1	North Wildwood	Cape May	23.55	1	1
C277	Northfield Veterans Park	Northfield	Atlantic	19.21	1	1
C278	Bay Avenue Park	Northfield	Atlantic	19.14	1	1
C279	Birch Grove Park	Northfield	Atlantic	20.51	0	0
C280	Glencove Park	Northfield	Atlantic	19.11	1	1
C281	Bike Path	Northfield, Pleasantville	Atlantic	19.79	0	0
C282	4700 Haven Ave	Ocean City	Cape May	16.27	0	0
C283	4800 Bay Ave	Ocean City	Cape May	16.31	0	0
C284	5800 Haven Avenue	Ocean City	Cape May	16.34	0	0
C285	Stainton Wildlife Refuge	Ocean City	Cape May	16.26	0	0
C286	35Th Street Little League	Ocean City	Cape May	16.28	0	0
C287	52nd Street Playground	Ocean City	Cape May	16.30	0	0
C288	Bayside Center	Ocean City	Cape May	16.31	0	0
C289	Emil Palmer Park	Ocean City	Cape May	16.18	0	0
C290	Memorial Park	Ocean City	Atlantic	16.18	0	0
C291	Sandcastle Park	Ocean City	Cape May	16.16	0	0
C292	Boat, Ramp, Dock or Marina	Ocean City	Cape May	16.34	0	1
C293	Waretown Lake	Ocean Township	Ocean	0.00	0	0
C294	Small Bay Beach - Crystal Bay Peninsula	Ocean Township	Ocean	38.37	0	0
C295	Faust Park	Ocean Township	Ocean	0.00	0	0
C296	W.A.A. Ballfield	Ocean Township	Ocean	39.96	0	0
C297	Community Center Soccer	Ocean Township	Ocean	38.55	0	0
C298	Clematis Avenue Park	Pleasantville	Atlantic	19.05	1	1
C299	Green Park	Pleasantville	Atlantic	20.62	0	0
C300	Leeds Avenue Park	Pleasantville	Atlantic	19.92	1	1
C301	Tilton Avenue Park	Pleasantville	Atlantic	20.08	0	0
C302	North Main Street School Playground	Pleasantville	Atlantic	20.23	0	0
C303	Max Manning Complex	Pleasantville	Atlantic	20.49	0	0
C304	North Pleaseantville Little League	Pleasantville	Atlantic	20.07	1	1
C305	Bright Avenue Recreation Center	Pleasantville	Atlantic	20.60	0	0
C306	Edgemoor Conservation	Pleasantville	Atlantic	20.17	0	1
C307	J B Smith Playground	Pleasantville	Atlantic	19.91	0	0
C308	South Pleasantville Little League	Pleasantville	Atlantic	20.04	0	0
C309	Ty Hellrich Field	Pleasantville	Atlantic	19.57	1	1
C310	Woodland Avenue Playground	Pleasantville	Atlantic	20.64	0	0
C311	Clarks Mill Pond	Galloway, Port Republic	Atlantic	26.56	0	0



Resource Code	Resource Name	Municipality	County	Distance to Closest Turbine (miles)	Visibility Hub Height (DSM + DTM)	Visibility Blade Height (DSM + DTM)
C312	Water Body	Sea Isle City	Cape May	18.38	0	0
C313	59Th Street Boat Ramp	Sea Isle City	Cape May	17.35	1	1
C314	85Th Street Playground	Sea Isle City	Cape May	18.10	1	1
C315	JFK Memorial Park	Sea Isle City	Cape May	17.45	0	0
C316	Townsends Inlet Park	Sea Isle City	Cape May	17.18	1	1
C317	Dealy Recreation Area	Sea Isle City	Cape May	17.40	1	1
C318	Sea Isle City 1	Sea Isle City	Cape May	16.72	1	1
C319	Bayfront Bathing Beach	Ship Bottom	Ocean	30.34	0	0
C320	3rd Street Park	Ship Bottom	Ocean	30.89	0	0
C321	4th Street Park	Ship Bottom	Ocean	30.86	0	0
C322	25th Street Pavillion	Ship Bottom	Ocean	29.75	0	0
C323	Bayfront Boat Ramp	Ship Bottom	Ocean	30.56	0	0
C324	Bayfront Park	Ship Bottom	Ocean	30.84	0	0
C325	Tennis Courts	Ship Bottom	Ocean	30.68	0	0
C326	J F Kennedy Park	Somers Point	Atlantic	18.48	1	1
C327	Municipal Beach Park	Somers Point	Atlantic	18.24	1	1
C328	Lawrence Bud Kern Field	Somers Point	Atlantic	18.92	0	0
C329	Fehrle Field	Somers Point	Atlantic	18.73	0	0
C330	Somers Point Tennis Courts	Somers Point	Atlantic	19.68	0	0
C331	Jennifer Lane Beach	Stafford	Ocean	31.41	0	0
C332	Beach Avenue Park	Stafford Township	Ocean	33.81	0	0
C333	Canal Park	Stafford Township	Ocean	36.23	0	0
C334	Doc Cramer Park	Stafford Township	Ocean	33.74	0	1
C335	Manahawkin Lake Park	Stafford	Ocean	33.81	0	0
C336	Mill Creek Park	Stafford	Ocean	31.54	0	1
C337	Nautilus Park	Stafford	Ocean	36.90	0	0
C338	Ocean Acres Park	Stafford	Ocean	36.65	0	0
C339	Stone Harbor Tennis Courts	Stone Harbor	Cape May	20.48	1	1
C340	Surf City Bay Beach	Surf City	Ocean	31.63	0	0
C341	Richard A. Zachariae Recreation Center	Surf City	Ocean	30.93	0	0
C342	Tuckerton Green Street Beach	Little Egg Harbor, Tuckerton	Ocean	26.45	1	1
C343	Baseball Park	Tuckerton	Ocean	27.97	0	0
C344	Lake Pohatcong	Tuckerton	Ocean	28.31	0	0
C345	Willow Landing	Tuckerton	Ocean	28.20	0	0
C346	Tuckahoe Beach Boat Launch	Upper Township	Cape May	23.69	0	0
C347	Caldwell Park	Upper Township	Cape May	18.94	0	0
C348	Hilltop Swale	Upper Township	Cape May	18.68	0	0
C349	Seaville Recreation Area	Upper Township	Cape May	18.73	0	0
C350	Tuckahoe Recreation Area	Upper Township	Cape May	23.84	0	0
C351	Petersburg Recreation Area	Upper Township	Cape May	22.33	0	0
C352	Golden Oak Recreation Area	Upper Township	Cape May	18.07	0	0



Resource Code	Resource Name	Municipality	County	Distance to Closest Turbine (miles)	Visibility Hub Height (DSM + DTM)	Visibility Blade Height (DSM + DTM)
C353	Upper Township 1 BL England	Upper Township	Cape May	18.30	0	1
C354	Ventor City Beach / Boardwalk / Fishing Pier	Ventnor City	Atlantic	15.52	1	1
C355	Lafayette Avenue Park	Ventnor City	Atlantic	16.54	0	0
C356	Lilly Park	Ventnor City	Atlantic	15.90	0	0
C357	New Haven Avenue Park	Ventnor City	Atlantic	15.72	1	1
C358	Ski Beach Park - Plaza Boat Ramp	Ventnor City	Atlantic	16.82	0	0
C359	Suffolk Avenue Park	Ventnor City	Atlantic	15.64	1	1
C360	Firemans Playground	Ventnor City	Atlantic	16.52	0	0
C361	Titus Field	Ventnor City	Atlantic	16.11	0	0
C362	Cultural Recreation Center	Vineland	Cumberland	38.15	0	0
C363	Wildwood Beach Hospital	Wildwood	Cape May	25.10	0	0
C364	Cedar Park	Wildwood	Cape May	25.16	0	0
C365	Columbus Park	Wildwood	Cape May	25.49	0	0
C366	Fountain Park	Wildwood	Cape May	24.94	0	0
C367	Fox Park	Wildwood	Cape May	25.45	0	0
C368	Maple Avenue Park	Wildwood	Cape May	25.20	0	0
C369	Old Fashion Garden	Wildwood	Cape May	24.79	0	0
C370	Holly BeachPark	Wildwood	Cape May	25.12	0	0
C371	Poplar Park	Wildwood	Cape May	24.91	0	0
C372	Maxwell Field	Wildwood	Cape May	25.43	0	0
C373	Wildwood Beach 2	Wildwood	Cape May	25.21	1	1
C374	J Vonsavage Memorial Park	Wildwood Crest	Cape May	27.49	0	0
C375	Sunrise Lake Park	Wildwood Crest	Cape May	26.84	0	0
C376	Wildwood Crest Beach	Wildwood Crest	Cape May	25.82	1	1
C377	Lincoln Park	Woodbine	Cape May	25.02	0	0
C378	Babcock Road	Hamilton	Atlantic	28.01	0	0
C379	Leeds Point	Galloway	Atlantic	23.07	0	0
C380	Natural Area	Egg Harbor	Atlantic	27.37	0	0
C381	Powell Creek Natural Area	Egg Harbor	Atlantic	24.58	0	0
C382	Atlantic Co Open Space Nursery	Linwood	Atlantic	20.03	0	0
C383	Cologne Avenue Park	Hamilton	Atlantic	28.51	0	0
C384	Estell Manor Park	Egg Harbor, Estell Manor	Atlantic	25.78	0	0
C385	Gaskill Park	Hamilton	Atlantic	30.08	0	0
C386	Lake Lenape Park	Hamilton	Atlantic	30.64	0	0
C387	Oscar E McClinton Waterfront Park	Atlantic City	Atlantic	15.88	1	1
C388	Penny Pot Park	Folsom	Atlantic	39.91	0	0
C389	Riverbend Park	Egg Harbor	Atlantic	25.03	0	0
C390	Stillwater Park	Egg Harbor, Northfield	Atlantic	18.80	1	1
C391	Weymouth Furnace Park	Hamilton	Atlantic	35.40	0	0
C392	Whirlpool Island Park	Egg Harbor	Atlantic	17.54	0	1
C393	J Edward Klingener Fishing Pier	Egg Harbor	Atlantic	17.27	1	1



Resource Code	Resource Name	Municipality	County	Distance to Closest Turbine (miles)	Visibility Hub Height (DSM + DTM)	Visibility Blade Height (DSM + DTM)
C394	Greentree Golf Course	Egg Harbor	Atlantic	26.53	0	0
C395	Bikeway East	Egg Harbor, Hamilton	Atlantic	21.89	0	0
C396	Bikeway West	Hamilton	Atlantic	30.30	0	0
C397	Autumn Lakes	Middle Township	Cape May	23.35	0	0
C398	Cape May County Parcels	Middle Township	Cape May	19.96	0	0
C399	Cape May County Park and Zoo	Middle Township	Cape May	23.12	0	0
C400	Cape May County Park North	Upper Township	Cape May	17.63	1	1
C401	Central County Park	Middle Township	Cape May	23.98	0	0
C402	Tuckerton Lake	Little Egg Harbor, Tuckerton	Ocean	28.52	0	0
C403	The Sanctuary	Little Egg Harbor	Ocean	25.42	1	1
C404	Osborne Island	Little Egg Harbor	Ocean	25.31	0	0
C405	Cloverdale Farm County Park	Barnegat	Ocean	37.90	0	0
C406	Knots Landing	Ocean Township	Ocean	0.00	0	0
C407	Nugentown Site	Little Egg Harbor	Ocean	28.79	0	0
C408	Rose Hill	Barnegat	Ocean	38.75	0	0
C409	Westecunk Creek	Eagleswood	Ocean	29.29	1	1
C410	A Paul King Park	Stafford Township	Ocean	33.84	0	0
C411	Freedom Fields Park	Little Egg Harbor	Ocean	28.86	0	0
C412	Little Egg Harbor Park	Little Egg Harbor	Ocean	28.94	0	0
C413	Stanley H Tip Seaman Park	Little Egg Harbor, Tuckerton	Ocean	28.31	0	0
C414	Wells Mills Park	Ocean Township	Ocean	39.19	0	0
C415	Atlantis Golf Course	Little Egg Harbor	Ocean	26.64	0	0
C416	Barnegat Branch Trail	Barnegat	Ocean	37.75	0	0
C417	Rail To Trail	Ocean Township	Ocean	0.00	0	0
C418	Cape May Peninsula	Lower Township	Cape May	31.11	0	0
C419	Lower Township Farmland 8	Lower Township	Cape May	32.34	0	0
C420	Lower Township Farmland 9	Lower Township	Cape May	31.43	0	0
C421	Lower Township Farmland 11	Lower Township	Cape May	31.72	0	0
C422	Lower Township Farmland 12	Lower Township	Cape May	32.73	0	0
C423	Middle Township Farmland 18	Milddle Township	Cape May	21.31	1	1
C424	Middle Township Farmland 19	Milddle Township	Cape May	26.70	0	0
C425	Middle Township Farmland 20	Milddle Township	Cape May	27.46	0	0
C426	Upper Township Farmland 5	Upper Township	Cape May	21.42	0	0
C427	Upper Township Farmland 6	Upper Township	Cape May	21.48	0	0
C428	Upper Township Farmland 7	Upper Township	Cape May	21.54	0	0
C429	Upper Township Farmland 8	Upper Township	Cape May	22.75	0	0
C430	Upper Township Farmland 9	Upper Township	Cape May	22.81	0	0
C431	Upper Township Farmland 10	Upper Township	Cape May	25.72	0	0
C432	Dennis Farmland Open Space 1	Dennis Township	Cape May	28.18	0	0
C433	Dennis Farmland 3	Dennis Township	Cape May	24.46	0	0
C434	Dennis Farmland 4	Dennis Township	Cape May	26.34	0	0



Resource Code	Resource Name	Municipality	County	Distance to Closest Turbine (miles)	Visibility Hub Height (DSM + DTM)	Visibility Blade Height (DSM + DTM)
C435	Dennis Farmland 5	Dennis Township	Cape May	28.92	0	0
C436	Dennis Farmland 6	Dennis Township	Cape May	26.00	0	0
C437	Dennis Farmland 7	Dennis Township	Cape May	20.70	0	0
C438	Dennis Farmland 8	Dennis Township	Cape May	29.48	0	0
C439	Dennis Farmland 9	Dennis Township	Cape May	29.80	0	0
C440	Dennis Farmland 10	Dennis Township	Cape May	24.72	0	0
C441	Lower Township Farmland 1	Lower Township	Cape May	31.53	0	0
C442	Lower Township Farmland 2	Lower Township	Cape May	30.95	0	0
C443	Lower Township Farmland 3	Lower Township	Cape May	31.06	0	0
C444	Lower Township Farmland 4	Lower Township	Cape May	32.20	0	0
C445	Lower Township Farmland 5	Lower Township	Cape May	28.72	0	0
C446	Lower Township Farmland 6	Lower Township	Cape May	32.81	0	0
C447	Middle Township Farmland 1	Milddle Township	Cape May	25.40	0	0
C448	Middle Township Farmland 2	Milddle Township	Cape May	24.71	0	0
C449	Middle Township Farmland 3	Milddle Township	Cape May	25.52	0	0
C450	Middle Township Farmland 4	Milddle Township	Cape May	25.62	0	0
C451	Middle Township Farmland 5	Milddle Township	Cape May	27.89	0	0
C452	Middle Township Farmland 6	Milddle Township	Cape May	28.46	0	0
C453	Middle Township Farmland 7	Milddle Township	Cape May	28.16	0	0
C454	Middle Township Farmland 8	Milddle Township	Cape May	25.98	0	0
C455	Middle Township Farmland 9	Milddle Township	Cape May	25.43	0	0
C456	Middle Township Farmland 10	Milddle Township	Cape May	25.16	0	0
C457	Middle Township Farmland 11	Milddle Township	Cape May	25.16	0	0
C458	Middle Township Farmland 12	Milddle Township	Cape May	28.05	0	0
C459	Middle Township Farmland 13	Milddle Township	Cape May	26.93	0	0
C460	Middle Township Farmland 14	Milddle Township	Cape May	27.01	0	0
C461	Middle Township Farmland 15	Milddle Township	Cape May	25.27	0	0
C462	Middle Township Farmland 16	Milddle Township	Cape May	25.62	0	0
C463	Middle Township Farmland 17	Milddle Township	Cape May	25.91	0	0
C464	Upper Township Farmland 1	Upper Township	Cape May	26.50	0	0
C465	Upper Township Farmland 2	Upper Township	Cape May	18.90	0	0
C466	Upper Township Farmland 3	Upper Township	Cape May	26.39	0	0
C467	Upper Township Farmland 4	Upper Township	Cape May	18.09	0	0
C468	West Cape May Farmlands	West Cape May	Cape May	32.37	0	0
C469	Woodbine Farmland 1	Woodbine	Cape May	24.50	0	0
C470	Easement #7	Ocean Township	Ocean	39.86	0	0
C471	Easement #576	Washington Township	Burlington	37.99	0	0
C472	Easement #107	Mullica Township	Atlantic	38.90	0	0
C473	Easement #407	Mullica Township	Atlantic	38.48	0	0
C474	Easement #65	Mullica Township	Atlantic	39.93	0	0
C475	Easement #190	Mullica Township	Atlantic	38.83	0	0



Resource Code	Resource Name	Municipality	County	Distance to Closest Turbine (miles)	Visibility Hub Height (DSM + DTM)	Visibility Blade Height (DSM + DTM)
C476	Easement #63	Mullica Township	Atlantic	34.26	0	0
C477	Easement #73	Hammonton	Atlantic	0.00	0	0
C478	Easement #1450	Hamilton	Atlantic	36.57	0	0
C479	Easement #153	Dennis Township	Cape May	29.69	0	0
C480	Easement #30	Upper Township	Cape May	18.98	1	1
C481	Ocean City Beachfront	Ocean City	Cape May	15.52	1	1
C482	Wood Lot - Maurice River Township	Maurice River Township	Cumberland	33.69	0	0
C483	Woodland Ave Park	Pleasantville	Atlantic	20.55	0	0
C484	Tacht Basin	Pleasantville	Atlantic	19.46	1	1
C485	Sea Isle City Promenade	Sea Isle City	Cape May	17.33	1	1
C486	Pleasantville Memorial Park	Pleasantville	Atlantic	19.85	1	1
C487	Bayview Waterfront Park	Pleasantville	Atlantic	19.54	1	1
C488	Strathmere Beach	Upper Township	Cape May	16.18	1	1
C489	Sea Isle City Municipal Beach	Sea Isle City	Cape May	17.00	1	1
C490	Upper Township Municipal Open Space	Upper Township	Cape May	18.57	0	0
C491	Mizpah Ballfield	Hamilton	Atlantic	36.30	0	0
C492	Rosa Quarterman Park	Hamilton	Atlantic	35.91	0	0
C493	Mattie Hall Park	Hamilton	Atlantic	36.50	0	0
C494	The Cove	Hamilton	Atlantic	30.78	0	0
C495	Sears Avenue Park	Hamilton	Atlantic	31.06	0	0
C496	Kaplan Preserve	Hamilton	Atlantic	30.69	0	0
C497	County Bike Trail	Buena Vista	Atlantic	37.28	0	0
C498	Excursion Park	Sea Isle City	Cape May	17.33	1	1
C499	Eagleswood Amusement	Eagleswood	Ocean	31.64	0	0
C500	Long Beach Island Grade School, Ballfield, Playground	Ship Bottom	Ocean	30.01	0	0
C501	Wilbraham Park	West Cape May	Cape May	32.25	0	0
C502	Sands Points Park / Boat Ramp	Ocean Township	Ocean	0.00	0	0
C503	Watertown Municipal Dock	Ocean Township	Ocean	0.00	0	0
C504	Egg Harbor City Lake (and Campground)	Egg Harbor City	Atlantic	32.05	0	0
C505	Peace Pilgram Park	Egg Harbor City	Atlantic	31.90	0	0
C506	Ethel Jacobson Elementary School	Ship Bottom, Surf City	Ocean	30.74	0	0
C507	Sunset Point	Ship Bottom	Ocean	30.50	0	0
C508	Eaglewood Township Elementary	Eagleswood	Ocean	31.34	0	0
C509	Brant Beach Yacht Club	Long Beach	Ocean	28.33	0	0
C510	Long Beach Tennis Courts	Long Beach	Ocean	27.32	0	0
C511	Escape Harbor Marina	Long Beach	Ocean	25.96	0	0
C512	Sportsmans Marina	Long Beach	Ocean	25.51	0	0
C513	Parking & Public Pier	Long Beach	Ocean	25.29	0	0
C514	Fantasy Island Amusement Park	Beach Haven	Ocean	24.91	0	0
C515	Beach Haven Elementary School	Beach Haven	Ocean	24.86	0	0



Resource Code	Resource Name	Municipality	County	Distance to Closest Turbine (miles)	Visibility Hub Height (DSM + DTM)	Visibility Blade Height (DSM + DTM)
C516	Waters Gate Marina	Long Beach	Ocean	23.66	0	0
C517	Skinners Marina	Tuckerton	Ocean	27.91	0	0
C518	Pinelands High School	Little Egg Harbor	Ocean	29.06	0	0
C519	Bayside Marina	Brigantine	Atlantic	17.08	0	0
C520	Brigantine Public Schools	Brigantine	Atlantic	16.70	0	0
C521	Great Bay Marina	Little Egg Harbor	Ocean	25.11	1	1
C522	Emma C. Attales Middle School/ H. Ashton Marsh Elem. School	Absecon	Atlantic	21.82	0	0
C523	Brigantine Community Center/ St. Phillips School	Brigantine	Atlantic	16.44	0	0
C524	Holy Spirit High School	Absecon	Atlantic	20.94	0	0
C525	Atlantic City Rec Division	Atlantic City	Atlantic	15.92	0	0
C526	South Main Street Elementary School	Pleasantville	Atlantic	19.97	0	0
C527	Waterfront Sculpture Walk	Atlantic City	Atlantic	16.84	0	1
C528	Mainland Recreation Association	Linwood	Atlantic	20.25	0	0
C529	Linwood Municipal Offices & Fields	Linwood	Atlantic	19.82	0	0
C530	Mainland Regional High School	Linwood	Atlantic	19.45	0	0
C531	Linwood Arboretum	Linwood	Atlantic	19.36	0	0
C532	Seaview Avenue Boat Ramp	Linwood	Atlantic	18.53	1	1
C533	Seaview Elementary School	Linwood	Atlantic	19.19	0	0
C534	Submarine Veterans Memorial	Somers Point	Atlantic	18.74	0	0
C535	Patriot Park	Somers Point	Atlantic	18.69	0	0
C536	Route 52 Causeway Walkway & Fishing Piers	Ocean City	Cape May	17.16	0	0
C537	29th & West Ave Playground	Ocean City	Cape May	16.17	0	0
C538	Ocean City Dog Park	Ocean City	Cape May	16.32	1	1
C539	Veteran's Plaza	Avalon	Cape May	18.57	0	0
C540	Avalon Free Public Library & Track + Tennis Court	Avalon	Cape May	18.90	0	0
C541	39th Street Park	Avalon	Cape May	19.15	0	0
C542	Stone Harbor Elementary School Fields	Stone Harbor	Cape May	21.04	0	0
C543	Middle Township Middle School & High School	Milddle Township	Cape May	23.93	0	1
C544	Chelsea Place Park	Stone Harbor	Cape May	21.49	0	0
C545	Coleman-Callahan Memorial Park	Wildwood Crest	Cape May	26.56	0	0
C546	Centennial Park	Wildwood Crest	Cape May	26.42	1	1
C547	The Shore Club Golf Course	Middle Township	Cape May	24.81	1	1
C548	Bill Henfey Park	North Wildwood	Cape May	23.88	0	0
C549	Washington Avenue Park	Wildwood Crest	Cape May	27.71	0	0
C550	Wildwood Crest Memorial School Playing Fields	Wildwood Crest	Cape May	27.55	0	0
C551	Scoop Taylor Park	Wildwood Crest	Cape May	26.06	1	1
C552	Sunrise at Rambler Road Park	Wildwood Crest	Cape May	26.56	1	1
C644	Boat Ramp	Commercial Township	Cumberland	39.75	0	0



Resource Code	Resource Name	Municipality	County	Distance to Closest Turbine (miles)	Visibility Hub Height (DSM + DTM)	Visibility Blade Height (DSM + DTM)
Historic or C	ultural Conservation Area					
C553	Barnegat Light Museum	Barnegat Light	Ocean	38.33	0	0
C554	Cox House	Barnegat	Ocean	37.64	0	0
C555	John Couchoud Community Center	Egg Harbor	Atlantic	24.86	0	0
C556	Garden or Arboretum	Egg Harbor	Atlantic	23.13	0	0
C557	Mizpah Community Center	Hamilton	Atlantic	35.79	0	0
C558	Educational or Interpretive Center	Middle Township	Cape May	24.39	0	0
C559	Community Center	North Wildwood	Cape May	24.02	0	0
C560	8th Street Community Center	Ocean City	Cape May	16.14	0	0
C561	4 Street Life Saving Station	Ocean City	Cape May	15.81	0	0
C562	Historic Cold Spring Village	Wildwood	Cape May	30.34	0	0
C563	Absecon Lighthouse Historic Site	Atlantic City	Atlantic	15.53	0	1
C564	Somers Point Mansion Historic Site	Somers Point	Atlantic	18.40	1	1
C565	Tuckerton Historical Society	Little Egg Harbor	Ocean	28.50	0	0
C566	Long Beach Island Library	Ship Bottom, Surf City	Ocean	30.71	0	0
C567	Long Beach Island Historical Museum	Beach Haven	Ocean	24.53	0	0
C568	Brigantine Beach Historical Society & Museum	Brigantine	Atlantic	16.65	0	0
C569	Brigantine Library	Brigantine	Atlantic	16.56	0	0
C570	Pleasantville Library	Pleasantville	Atlantic	20.21	0	0
C571	Northfield City Hall	Northfield	Atlantic	19.69	0	0
C572	Otto Bruyns Public Library	Northfield	Atlantic	19.97	0	0
C573	Somers Point Historic Museum	Somers Point	Atlantic	18.52	0	0
C574	Ocean City Community Center	Ocean City	Cape May	16.19	0	0
C575	Sea Isle City Historical Museum	Sea Isle City	Cape May	17.70	0	0
C576	Avalon History Center	Avalon	Cape May	19.16	0	0
C577	Wildwood Convention Center	Wildwood	Cape May	25.38	1	1
C655	Avalon Borough Community Center	Avalon	Cape May	18.63	1	1
Private Cons	servation Land					
C578	Delaware Estuaries	Commercial Township	Cumberland	35.65	0	0
C579	Porch Preserve	Commercial Township	Cumberland	35.45	0	0
C580	Manumuskin River Preserve	Maurice River Township	Cumberland	35.07	0	0
C581	Bear Swamp	Commercial Township, Millville	Cumberland	37.46	0	0
C582	Maurice River Refuge	Commercial Township	Cumberland	35.95	0	0
C583	Peek Preserve	Millville	Cumberland	38.91	0	0
C584	Natural Lands Trust 1	Commercial Township	Cumberland	35.32	0	0
C585	Camp Preserve	Maurice River Township	Cumberland	34.73	0	0
C586	Nature Preservation Council 1	Egg Harbor	Atlantic	21.59	0	0
C587	Bartletts Branch	Bass River Township	Burlington	33.32	0	0
C588	Redwish Preserve	Upper Township	Cape May	16.79	1	1
C589	Stilmar Sanctuaries	Dennis Township	Cape May	22.82	0	0
C590	DeCinque Sanctuaries	Dennis Township	Cape May	21.83	0	0



Resource Code	Resource Name	Municipality	County	Distance to Closest Turbine (miles)	Visibility Hub Height (DSM + DTM)	Visibility Blade Height (DSM + DTM)
C591	Fulling Mill Sanctuary	Lower Township	Cape May	30.27	0	0
C592	Northwood Center	Cape May Point	Cape May	33.76	0	0
C593	Maurice River Bluffs	Commercial Township, Millville	Cumberland	37.00	0	0
C594	Meadow View Marsh	Linwood	Atlantic	18.41	1	1
C595	Muddy Hole Sanctuary	Milddle Township	Cape May	21.31	0	1
C596	Oswego Gun Club	Bass River Township	Burlington	37.07	0	0
C597	Bear Creek Preserve	Egg Harbor City	Atlantic	32.74	0	0
C598	Clarks Landing Preserve	Egg Harbor City, Galloway	Atlantic	28.47	0	0
C599	Eldora Nature Preserve	Dennis Township, Maurice River Township	Cape May, Cumberland	29.67	1	1
C600	Elwood Corridor	Mullica Township	Atlantic	36.20	0	0
C601	Lakes Bay Preserve	Egg Harbor	Atlantic	17.85	1	1
C602	Turtle Creek Preserve	Washington	Burlington	31.09	0	1
C603	Heart fo the Pine Barrens	Little Egg Harbor	Ocean	30.78	0	0
C604	Delaware Bay	Maurice River Township	Cumberland	34.43	0	1
C605	Dorothy Preserve	Weymouth	Atlantic	31.06	0	0
C606	Cape Island Creek Preserve	Lower Township	Cape May	31.01	0	0
C607	Cape May Migratory Bird Refuge	Cape May, Lower Township	Cape May	32.23	0	0
C608	East Plains Fireshed Preserve	Bass River Township	Burlington	33.00	0	0
C609	Goshen Ponds Preserve	Middle Township	Cape May	25.41	0	0
C610	Hands Landing Preserve	Middle Township	Cape May	27.05	0	0
C611	Head of River Preserve	Estell Manor	Atlantic	28.59	0	0
C612	Indian Trail Swamp Preserve	Middle Township	Cape May	26.92	0	0
C613	Lizard Tail Swamp Preserve	Middle Township	Cape May	23.23	0	0
C614	Menantico Creek Preserve	Millville	Cumberland	37.22	0	0
C615	Oswego River Lowlands Preserve	Bass River Township, Woodland	Burlington	39.67	0	0
C616	Reeds Beach Preserve	Middle Township	Cape May	27.67	0	0
C617	Sunray Beach Preserve	Middle Township	Cape May	29.19	0	0
C618	Upper Manumuskin River Preserve	Vineland	Cumberland	36.58	0	0
C619	The Nature Conservancy 1	Maurice River Township, Millville	Cumberland	37.43	0	0
C620	Walter'S Tract	Barnegat	Ocean	38.77	0	0
C621	Wetlands Institute	Middle Township	Cape May	21.63	0	0
C622	The Beach	Ocean Township	Ocean	39.08	0	1
C623	Tuckerton Seaport	Tuckerton	Ocean	27.93	0	0
C624	Atlantic Goose Ponds	Hamilton	Atlantic	31.66	0	0
C625	Philadelphia Avenue & Antwerp Avenue	Egg Harbor City	Atlantic	31.00	0	0
C626	Franklin Parker Preserve	Bass River Township	Burlington	32.00	0	0
C627	Non-Governmental Organization 1	Woodbine	Cape May	22.75	0	0
C628	Easement #101	Mullica Township	Atlantic	39.37	0	0
C629	Easement #62	Egg Harbor, Mullica Township	Atlantic	23.78	1	1
C630	Easement #12	Mullica Township	Atlantic	39.61	0	0



Resource Code	Resource Name	Municipality	County	Distance to Closest Turbine (miles)	Visibility Hub Height (DSM + DTM)	Visibility Blade Height (DSM + DTM)
C631	Easement #144	Hamilton, Mullica Township	Atlantic	38.67	0	0
C632	Easement #50	Galloway Township, Hamilton	Atlantic	29.74	0	0
C633	Easement #58	Galloway Township	Atlantic	27.41	0	0
C634	Easement #40	Hamilton	Atlantic	29.23	0	0
C635	Easement #142	Hamilton	Atlantic	28.26	0	0
C636	Easement #79	Hamilton	Atlantic	28.28	0	0
C637	Easement #59	Vineland	Cumberland	38.02	0	0
C638	Easement #132	Egg Harbor	Atlantic	23.04	1	1
C639	Easement #1083	Maurice River Township	Cumberland	31.38	0	0
C640	Easement #82	Lower Township	Cape May	28.24	0	0
C641	New Jersey Maritime Museum	Beach Haven	Ocean	24.81	0	0
C642	Glades Wildlife Refuge	2000.1.1.0.101.	Cumberland	39.09	0	0
C643	Peek Preserve	Commercial Township	Cumberland	39.76	0	0
	RESOURCES	Commercial Township	Guinberland	33.70	Ü	Ü
National Nat	ural Landmarks (Points & Structures)					
H1	Atlantic City Convention Hall	Atlantic City	Atlantic	15.49	0	0
H2	Lucy, The Margate Elephant	Margate City	Atlantic	16.01	1	1
	ural Landmarks (Districts)					
H3	Cape May Historic District (NHL) nal Register Resources (Points & Structures)	West Cape May	Cape May	30.17	1	1
H4	Dr. Smith's Sanitarium Site	Egg Harbor City	Atlantic	31.95	0	0
H5	Absecon Lighthouse	Atlantic City	Atlantic	15.56	0	0
H6	Barclay Court	Atlantic City	Atlantic	15.60	0	0
H7	Church of the Ascension	Atlantic City	Atlantic	15.53	0	0
H8	Madison Hotel	Atlantic City Atlantic City	Atlantic	15.46	0	0
H9	St. Nicholas of Tolentine Church	Atlantic City Atlantic City	Atlantic	15.54	0	0
H10	Santa Rita Apartments [demolished]	Atlantic City Atlantic City	Atlantic	23.92	0	0
H11	Ocean City NJ Life-Saving Station	Ocean City	Cape May		0	0
H12	, ,	North Wildwood	<u>'</u>	16.09 31.71	0	0
	Hereford Lighthouse		Cape May		0	0
H13	Belcoville Post Office Fire Control Tower No. 23	Weymouth Township	Atlantic	33.67	0	
H14		Lower Township	Cape May	25.36	_	0
H15	Whilldin-Miller House	West Cape May	Cape May	25.93	0	0
H16	TBM-3E Avenger Torpedo Bomber	Lower Township	Cape May	30.45	0	0
H17	Hangar No. 1	Lower Township	Cape May	30.42	0	0
H18	Chateau Bleu Motel	North Wildwood	Cape May	36.51	0	0
H19	Great Egg Coast Guard Station Building	Longport	Atlantic	36.47	0	0
H20	Egg Harbor Commercial Bank	Egg Harbor City	Atlantic	35.68	0	0
H21	Battery 223			24.29	0	0
H22	William S. Townsend House	Dennis Township	Cape May	21.25	0	0
H23	Henry Ludlam House	Dennis Township	Cape May	15.41	0	0
H24	Cape May Point Jail	Lower Township	Cape May	15.54	0	0



Resource Code	Resource Name	Municipality	County	Distance to Closest Turbine (miles)	Visibility Hub Height (DSM + DTM)	Visibility Blade Height (DSM + DTM)
H25	Octagonal Poultry House	Lower Township	Cape May	15.35	0	0
H26	Bivalve Oyster Packing Houses and Docks	Commercial Township	Cumberland	15.74	0	0
H27	"A.J. Meerwald" Schooner	Commercial Township	Cumberland	31.32	0	0
H28	Maurice River Lighthouse	Maurice River Township	Cumberland	22.68	0	0
H29	Dr. John Wiley House	Middle Township	Cape May	27.82	0	0
H30	John Doughty House	Absecon	Atlantic	24.44	0	0
H31	Shelburne Hotel	Atlantic City	Atlantic	19.02	0	0
H32	Beth Israel Synagogue	Atlantic City	Atlantic	30.41	0	0
H33	Traymore Hotel	Atlantic City	Atlantic	35.67	1	1
H34	World War I Memorial (Soldiers and Sailors Monument)	Atlantic City	Atlantic	30.27	1	1
H35	L.N. Renault and Sons Winery	Galloway	Atlantic	16.06	0	0
H36	Captain John Jeffries Burial Marker	Egg Harbor	Atlantic	38.28	0	0
H37	Head of the River Church	Estell Manor	Atlantic	19.88	0	0
H38	Smithville Apothecary	Galloway	Atlantic	18.42	0	0
H39	Old US Coast Guard Station			15.80	1	1
H40	Mays Landing Presbyterian Church	Hamilton	Atlantic	20.99	0	0
H41	Weymouth Road Bridge (SI&A #01HML22)	Hamilton	Atlantic	21.30	0	0
H42	Samuel Richards Hotel	Hamilton	Atlantic	19.17	0	0
H43	Church of the Redeemer	Longport	Atlantic	24.30	1	1
H44	Pleasant Mills	Mullica Township	Atlantic	24.29	0	0
H45	Risley Homestead	Northfield	Atlantic	23.98	0	0
H46	Somers Mansion	Somers Point	Atlantic	25.93	0	0
H47	Ventnor City Hall	Ventnor City	Atlantic	23.67	1	1
H48	Captain Francis Babcock House	Absecon	Atlantic	21.31	0	0
H49	Dr. Jonathan Pitney House	Absecon	Atlantic	21.38	0	0
H50	Reeves-Iszard-Godfrey House	Upper Township	Cape May	24.29	0	0
H51	Converse Cottage	Beach Haven	Ocean	16.04	0	0
H52	Dr. Edward H. Williams House	Beach Haven	Ocean	16.15	0	0
H53	Sherbourne Farm	Beach Haven	Ocean	16.22	0	0
H54	Goshen Public School	Middle Township	Cape May	18.17	0	0
H55	John Holmes House	Middle Township	Cape May	18.79	0	0
H56	Thomas Leaming House	Middle Township	Cape May	19.91	0	0
H57	New Asbury Methodist Episcopal Meetinghouse	Middle Township	Cape May	37.66	0	0
H58	Old Cape May County Court House Building	Middle Township	Cape May	24.36	0	0
H59	City Hall	Ocean City	Cape May	24.90	0	0
H60	Ocean City - 10th Street Station	Ocean City	Cape May	25.58	0	0
H61	Ocean City - 34th Street Station	Ocean City	Cape May	30.37	0	0
H62	Thomas Beesley, Sr. House	Upper Township	Cape May	24.70	0	0
H63	John Corson, Jr. House	Upper Township	Cape May	31.66	0	0



Resource Code	Resource Name	Municipality	County	Distance to Closest Turbine (miles)	Visibility Hub Height (DSM + DTM)	Visibility Blade Height (DSM + DTM)
H64	John Wesley Gandy House	Upper Township	Cape May	25.06	0	0
H65	Mary Etta Cox House	Barnegat	Ocean	34.14	0	0
H66	Tuckahoe Railroad Station	Upper Township	Cape May	21.85	0	0
H67	J. Thompson Baker House	Wildwood	Cape May	26.01	0	0
H68	Woodbine Brotherhood Synagogue	Woodbine	Cape May	18.27	0	0
H69	Rio Grande Station	Lower Township	Cape May	20.22	0	0
H70	Thomas Ludlam, Jr. House	Dennis Township	Cape May	33.76	0	0
H71	Owen Coachman House	Lower Township	Cape May	28.40	0	0
H72	Marine National Bank Building	Wildwood	Cape May	38.35	0	0
H73	St. Peter's-by-the-Sea Episcopal Church	Cape May Point	Cape May	38.64	0	0
H74	U.S. Lifesaving Station #35	Stone Harbor	Cape May	24.50	0	0
H75	Caribbean Motel	Wildwood Crest	Cape May	33.88	0	0
H76	Avalon Lifesaving Station	Avalon	Cape May	30.35	0	0
H77	Calvary Baptist Church	Dennis Township	Cape May	30.46	0	0
H78	Cavalry Cottage	Stafford Township	Ocean	30.63	0	0
H79	Little Egg Harbor Friends Meeting House	Tuckerton	Ocean	31.14	0	0
H80	Barnegat City Public School	Barnegat Light Borough	Ocean	30.87	0	0
H81	Barnegat Lighthouse	Barnegat Light Borough	Ocean	33.68	0	0
H82	Joseph Falkenburge House	Dennis Township	Cape May	23.69	0	0
H83	Cape May Lighthouse	Lower Township	Cape May	26.86	0	0
H84	George Hildreth House	Lower Township	Cape May	39.72	0	0
H85	Cold Spring Grange Hall	Lower Township	Cape May	34.00	0	0
H86	Cold Spring Presbyterian Church	Lower Township	Cape May	35.52	0	0
H87	Fishing Creek Schoolhouse	Lower Township	Cape May	26.74	0	0
H88	Judge Nathaniel Foster House	Lower Township	Cape May	28.22	0	0
H89	Jonathan Pyne House	Lower Township	Cape May	21.22	0	0
H90	Thomas Beesley [Jr.] House	Middle Township	Cape May	20.97	0	0
H91	Pulaski Monument	Little Egg Harbor	Ocean	15.49	0	0
H92	Falkinburg Farmstead	Ocean Township	Ocean	15.53	0	0
H93	Manahawkin Baptist Church	Stafford Township	Ocean	15.82	0	0
H94	Caesar Hoskins Log Cabin	Commercial Township	Cumberland	23.61	0	0
H95	Amanda Blake Store	Port Republic	Atlantic	29.80	0	0
H96	Bartlett-Rockhill-Bartlett House	Tuckerton	Ocean	33.96	0	0
H97	John Doughty House	Absecon	Atlantic	32.37	0	0
H98	Captain Francis Babcock House	Absecon	Atlantic	29.77	0	0
H99	Atlantic City Convention Hall	Atlantic City	Atlantic	29.76	0	0
H100	St. Nicholas of Tolentine Church	Atlantic City	Atlantic	15.54	0	0
H101	St. Nicholas of Tolentine Church	Atlantic City	Atlantic	15.54	0	0
H102	St. Nicholas of Tolentine Church	Atlantic City	Atlantic	15.53	0	0
H103	Bivalve Oyster Packing Houses and Docks	Commercial Township	Cumberland	36.50	0	0
H104	Bivalve Oyster Packing Houses and Docks	Commercial Township	Cumberland	36.49	0	0



Resource Code	Resource Name	Municipality	County	Distance to Closest Turbine (miles)	Visibility Hub Height (DSM + DTM)	Visibility Blade Height (DSM + DTM)
H105	Bivalve Oyster Packing Houses and Docks	Commercial Township	Cumberland	36.48	0	0
H106	Bivalve Oyster Packing Houses and Docks	Commercial Township	Cumberland	36.47	0	0
H107	Bivalve Oyster Packing Houses and Docks	Commercial Township	Cumberland	36.53	0	0
H108	Bivalve Oyster Packing Houses and Docks	Commercial Township	Cumberland	36.47	0	0
H109	Bivalve Oyster Packing Houses and Docks	Commercial Township	Cumberland	36.45	0	0
H110	Bivalve Oyster Packing Houses and Docks	Commercial Township	Cumberland	36.46	0	0
H111	Bivalve Oyster Packing Houses and Docks	Commercial Township	Cumberland	36.49	0	0
H112	Bivalve Oyster Packing Houses and Docks	Commercial Township	Cumberland	36.52	0	0
H113	Linwood Borough School No. 1 (Linwood Public Library)	Linwood	Atlantic	19.53	0	0
H114	The Flanders Hotel	Ocean City	Cape May	15.84	0	0
H115	Bartlett-Rockhill-Bartlett House	Tuckerton	Ocean	28.21	0	0
H116	Cedar Bridge Tavern	Barnegat	Ocean	40.00	0	0
H117	RufWud Cottage	Stone Harbor	Cape May	21.20	0	0
H118	Tofani DiMuzio House	Ventnor City	Atlantic	15.83	0	0
H119	Maurice River Lighthouse	Maurice River Township	Cumberland	35.68	0	0
H120	U.S Coast Guard Motor Lifeboat CG-36538	Lower Township	Cape May	29.88	0	0
H121	Maurice River Lighthouse	Maurice River Township	Cumberland	35.67	0	0
H122	Maurice River Lighthouse	Maurice River Township	Cumberland	35.72	0	0
H123	Maurice River Lighthouse	Maurice River Township	Cumberland	35.74	0	0
H124	William S. Townsend House	Dennis Township	Cape May	25.36	0	0
H125	William S. Townsend House	Dennis Township	Cape May	25.36	0	0
H126	William S. Townsend House	Dennis Township	Cape May	25.34	0	0
H127	Neutral Water Health Resort Sanitarium	Egg Harbor City	Atlantic	31.98	0	0
H128	Blenhiem Hotel [Demolished]	Atlantic City	Atlantic	15.41	0	0
H129	Little Egg Harbor Friends Meeting House	Tuckerton	Ocean	28.41	0	0
H130	Morton Hotel [Demolished]	Atlantic City	Atlantic	15.37	0	0
H131	Joseph Falkinburge House	Dennis Township	Cape May	24.47	0	0
H132	Henry Ludlam House	Dennis Township	Cape May	25.93	0	0
H133	William S. Townsend House	Dennis Township	Cape May	25.34	0	0
H134	William S. Townsend House	Dennis Township	Cape May	25.34	0	0
H135	Absecon Lighthouse	Atlantic City	Atlantic	15.56	0	0
H136	Caesar Hoskins Log Cabin	Commercial Township	Cumberland	35.51	0	0
H137	Ocean City NJ Life-Saving Station	Ocean City	Cape May	15.83	0	0
H138	U.S. Lifesaving Station #35	Stone Harbor	Cape May	21.87	0	0
H139	Caesar Hoskins Log Cabin	Commercial Township	Cumberland	35.51	0	0
H140	U.S. Lifesaving Station #35	Stone Harbor	Cape May	21.87	0	0
H141	Reeves-Iszard-Godfrey House	Upper Township	Cape May	19.23	0	0
H142	U.S. Lifesaving Station #35	Stone Harbor	Cape May	21.87	0	0
H143	Abbott's Modern Cabins	Hamilton	Atlantic	32.98	0	0
H144	Abbott's Modern Cabins	Hamilton	Atlantic	32.99	0	0



Resource Code	Resource Name	Municipality	County	Distance to Closest Turbine (miles)	Visibility Hub Height (DSM + DTM)	Visibility Blade Height (DSM + DTM)
H145	Risley School	Estell Manor	Atlantic	30.50	0	0
H146	Abbott's Modern Cabins	Hamilton	Atlantic	32.98	0	0
H147	Abbott's Modern Cabins	Hamilton	Atlantic	32.99	0	0
H148	Head of the River Church	Estell Manor	Atlantic	27.82	0	0
H149	Head of the River Church	Estell Manor	Atlantic	27.87	0	0
H150	Head of the River Church	Estell Manor	Atlantic	27.84	0	0
H151	Head of the River Church	Estell Manor	Atlantic	27.83	0	0
H152	Head of the River Church	Estell Manor	Atlantic	27.87	0	0
H153	Abbott's Modern Cabins	Hamilton	Atlantic	32.98	0	0
H154	Abbott's Modern Cabins	Hamilton	Atlantic	32.97	0	0
H155	Abbott's Modern Cabins	Hamilton	Atlantic	32.98	0	0
H156	Abbott's Modern Cabins	Hamilton	Atlantic	32.99	0	0
H157	Risley School	Estell Manor	Atlantic	30.51	0	0
H158	Abbott's Modern Cabins	Hamilton	Atlantic	32.98	0	0
H159	Abbott's Modern Cabins	Hamilton	Atlantic	32.97	0	0
H160	Abbott's Modern Cabins	Hamilton	Atlantic	33.00	0	0
H161	Abbott's Modern Cabins Abbott's Modern Cabins	Hamilton	Atlantic	32.97	0	0
H162	Head of the River Church	Estell Manor	Atlantic	27.80	0	0
H163	Abbott's Modern Cabins	Hamilton	Atlantic	32.97	0	0
H164	Abbott's Modern Cabins Abbott's Modern Cabins	Hamilton	Atlantic	32.99	0	0
H269	Cashier'	Commercial Township	Cumberland	32.99	0	0
H385	Holmhurst Hotel (demolished)	Atlantic City	Atlantic	15.16	0	0
H386	Segal Building	Atlantic City	Atlantic	15.56	0	0
	nal Register Resources (Districts)					
H165	Ocean City Residential Historic District	Ocean City	Cape May	15.85	0	1
H166	Mays Landing Historic District	Hamilton	Atlantic	29.89	0	0
H167	Port Republic Historic District	Port Republic City	Atlantic	26.32	0	0
H168	Bay Front Historic District	Somers Point City	Atlantic	18.21	1	1
H169	John Stafford Historic District	Ventnor City	Atlantic	15.60	1	1
H170	Linwood Historic District	Linwood City	Atlantic	18.93	0	0
H171	Beach Haven Historic District	Beach Haven	Ocean	24.37	0	0
H172	Batsto Village	Washington Township	Burlington	37.09	0	0
H173	Cape May Historic District (NR/SR)	West Cape May	Cape May	30.17	1	1
H174	Dennisville Historic District	Dennis Township	Cape May	24.54	1	1
H175	Marshallville Historic District	Upper Township	Cape May	25.06	0	0
H176	South Tuckahoe Historic District	Upper Township	Cape May	23.67	0	0
H177	Beach Haven Historic District (Boundary Increase and Additional Documentation)	Beach Haven	Ocean	24.09	0	0
H178	Naval Air Station Wildwood Historic District	Lower Township	Cape May	29.64	0	0
H179	Estellville Glassworks Industrial Historic District	Estell Manor City	Atlantic	27.73	0	0



Resource Code	Resource Name	Municipality	County	Distance to Closest Turbine (miles)	Visibility Hub Height (DSM + DTM)	Visibility Blade Height (DSM + DTM)
H180	Marven Gardens Historic District	Margate City	Atlantic	16.02	0	0
H181	Historic Cold Spring Village Historic District	Lower Township	Cape May	30.26	0	0
H182	Dennisville Historic District (Boundary Increase and Additional Documentation)	Dennis Township	Cape May	24.64	1	1
H183	Mauricetown Historic District	Commercial Township	Cumberland	35.39	0	0
H384	Northside Institutional Historic District	Atlantic City	Atlantic	15.67	0	0
	onal Register Resources (Points & Structures)					
H184	Warner Theatre (façade)	Atlantic City	Atlantic	15.40	0	0
H185	Atlantic City Post Office [demolished]	Atlantic City	Atlantic	15.55	0	0
H186	Beth Kehillah Synagogue Building (H.G. Rosin Senior Center)	Atlantic City	Atlantic	15.54	0	0
H187	Equitable Trust Bank Building	Atlantic City	Atlantic	15.64	0	0
H188	Federal Building and Post Office [demolished]	Atlantic City	Atlantic	15.51	0	0
H189	Truck Co. 3, Engine Co. 5 [now Fire Station #8]	Atlantic City	Atlantic	15.85	0	0
H190	Fire Station #9	Atlantic City	Atlantic	16.30	0	0
H191	Friends Meeting House [demolished]	Atlantic City	Atlantic	15.50	0	0
H192	2-6 South Virginia Avenue	Atlantic City	Atlantic	15.62	0	0
H193	Raphael-Gordon House	Atlantic City	Atlantic	15.65	1	1
H194	Union Railroad Station (Bus Station) [demolished]	Atlantic City	Atlantic	15.79	0	0
H195	1315 Pacific Avenue	Atlantic City	Atlantic	15.51	0	0
H196	James J. Ludlam House	Dennis Township	Cape May	24.57	0	0
H197	North Wildwood Life Saving Station	North Wildwood	Cape May	23.59	1	1
H198	Atlantic City Armory	Atlantic City	Atlantic	16.48	0	0
H199	Roadside Cabins	Galloway	Atlantic	23.41	0	0
H200	The Country Motel Roadside Cabins	Galloway	Atlantic	23.82	0	0
H201	Chestnut Neck Battle Monument	Port Republic	Atlantic	27.28	0	0
H202	Anonymous Roadside Cabins	Galloway	Atlantic	24.17	0	0
H203	Cannon Court Roadside Cabins	Egg Harbor	Atlantic	25.00	0	0
H204	Gulf Service Station	Port Republic	Atlantic	27.46	0	0
H205	Ocean City Music Pier	Ocean City	Cape May	15.64	1	1
H206	R. W. Bennett	Dennis Township	Cape May	30.43	0	0
H207	Ocean Highway Bridge (SI&A # 0500028)	Middle Township	Cape May	22.36	0	0
H208	Egg Harbor City Fire Station	Egg Harbor City	Atlantic	31.71	0	0
H209	Lower Bank Road Bridge (Route 542) over Mullica River	Egg Harbor City	Atlantic	32.76	0	0
H210	Studebaker Showroom	Egg Harbor	Atlantic	19.72	0	0
H211	Modern Boat Works	Galloway	Atlantic	26.61	0	0
H212	US Route 322 and NJ Route 50 Cloverleaf	Hamilton	Atlantic	31.09	0	0
H213	Ocean City-Longport Bridge (SI&A #3100001)	Egg Harbor	Atlantic	16.63	1	1
H214	1715 Tilton Road	Northfield	Atlantic	19.76	0	0
H215	USCG Station Atlantic City	Atlantic City	Atlantic	16.52	0	1



Resource Code	Resource Name	Municipality	County	Distance to Closest Turbine (miles)	Visibility Hub Height (DSM + DTM)	Visibility Blade Height (DSM + DTM)
H216	Richland Hotel	Buena Vista Township	Atlantic	37.55	0	0
H217	Renault Winery Champagne Bottle Advertising Sign	Bass River Township	Burlington	29.99	0	0
H218	Green Bank School	Washington Township	Burlington	34.90	0	0
H219	Bass River Bridge (SI&A #0302150)	Bass River Township	Burlington	29.74	0	0
H220	"Old Church" Meetinghouse	Washington Township	Burlington	33.74	0	0
H221	Crowley General Store	Washington Township	Burlington	34.92	0	0
H222	Crowley House	Washington Township	Burlington	34.92	0	0
H223	Green Bank Road Bridge over Mullica River (SI&A # 01M0001)	Mullica Township	Atlantic	34.89	0	0
H224	Lower Bank Road Bridge (SI&A #03G8045)	Egg Harbor City	Atlantic	32.77	0	0
H225	Goshen United Methodist Church	Middle Township	Cape May	25.98	0	0
H226	Railroad Bridge (inactive)	Middle Township	Cape May	22.30	0	0
H227	Bayside Center	Ocean City	Cape May	16.37	0	0
H228	World War [One] Memorial Bridge (SI&A# 0511153)	Ocean City	Cape May	18.18	0	1
H229	Whitesboro School	Middle Township	Cape May	26.38	0	0
H230	North Wildwood City Hall	North Wildwood	Cape May	23.97	0	0
H231	Hornbeam (WLB 394)	Cape May	Cape May	29.92	0	0
H233	Tabernacle Baptist Church	Ocean City	Cape May	16.13	0	0
H234	Presbyterian Orphanage of Philadelphia	Cape May Point	Cape May	34.17	0	0
H235	St. Agnes Catholic Church	Cape May Point	Cape May	34.03	0	0
H236	Buccaneer Motel	North Wildwood	Cape May	24.27	0	0
H237	US Coast Guard Station	Barnegat Light Borough	Ocean	38.24	0	0
H238	Hand-Labrum Property	Middle Township	Cape May	23.54	0	0
H239	John H. Hand / Oliver Property	Middle Township	Cape May	23.59	0	0
H240	189 Head of the River Road	Dennis Township	Cape May	28.62	0	0
H241	2710 Bayshore Road	Lower Township	Cape May	31.21	0	0
H242	Douglas House	Lower Township	Cape May	31.53	0	0
H243	Cape May Court House Motor Vehicle Inspection Station	Middle Township	Cape May	24.87	0	0
H244	Eldridge House	Middle Township	Cape May	23.12	0	0
H245	Harvey Cedars Hotel	Harvey Cedars	Ocean	33.82	0	0
H246	Life Saving Station #19	Harvey Cedars	Ocean	33.37	0	0
H247	Jarvus Pharo House	Eagleswood	Ocean	30.30	0	0
H248	Atlantic City High School [demolished]	Atlantic City	Atlantic	15.55	0	0
H249	Administration Building for the Board of Education	Atlantic City	Atlantic	15.54	0	0
H250	The Knife and Fork Restaurant	Atlantic City	Atlantic	15.63	1	1
H251	Milestone	Lower Township	Cape May	33.30	0	0
H252	Ocean Crest Hotel [Demolished]	Wildwood Crest	Cape May	26.05	0	0
H253	Frankfurt Avenue Bridge [Demolished?]	Galloway	Atlantic	29.91	0	0
H254	Townsend Inlet Bridge (SI&A # 3100003)	Sea Isle City	Cape May	18.47	1	1



Resource Code	Resource Name	Municipality	County	Distance to Closest Turbine (miles)	Visibility Hub Height (DSM + DTM)	Visibility Blade Height (DSM + DTM)
H255	Thomas & Mary Ingersall Naylor House	Linwood	Atlantic	19.20	0	0
H256	Ritz Carlton Hotel	Atlantic City	Atlantic	15.50	0	0
H257	Atlantic City Fire Station #4	Atlantic City	Atlantic	15.67	0	1
H258	Neptune Hose Company	Atlantic City	Atlantic	15.66	0	0
H259	United States Coast Guard LORAN-C Support Unit (LSU) Wildwood	Lower Township	Cape May	28.78	0	0
H260	United States Coast Guard LORAN-C Support Unit (LSU) Wildwood	Lower Township	Cape May	28.77	0	0
H261	United States Coast Guard LORAN-C Support Unit (LSU) Wildwood	Lower Township	Cape May	28.78	0	0
H262	United States Coast Guard LORAN-C Support Unit (LSU) Wildwood	Lower Township	Cape May	28.79	0	0
H263	United States Coast Guard LORAN-C Support Unit (LSU) Wildwood	Lower Township	Cape May	28.78	0	0
H264	United States Coast Guard LORAN-C Support Unit (LSU) Wildwood	Lower Township	Cape May	28.66	0	0
H265	United States Coast Guard LORAN-C Support Unit (LSU) Wildwood	Lower Township	Cape May	28.62	0	0
H266	United States Coast Guard LORAN-C Support Unit (LSU) Wildwood	Lower Township	Cape May	28.60	0	0
H267	United States Coast Guard LORAN-C Support Unit (LSU) Wildwood	Lower Township	Cape May	28.62	0	0
H268	United States Coast Guard LORAN-C Support Unit (LSU) Wildwood	Lower Township	Cape May	28.63	0	0
H270	Little Egg Harbor Yacht Club	Beach Haven	Ocean	24.42	0	0
H271	Liepe Farm Schoolhouse	Hamilton	Atlantic	28.80	0	0
H272	New Haven Firehouse	Ventnor City	Atlantic	16.02	0	0
H273	Liepe Farm Schoolhouse	Hamilton	Atlantic	28.81	0	0
H274	Eighth Street Bridge	Folsom Borough	Atlantic	40.00	0	0
H275	Little Egg Harbor US Life Saving Station #23	Little Egg Harbor	Ocean	21.91	0	0
H276	Little Egg Harbor US Life Saving Station #23	Little Egg Harbor	Ocean	21.90	1	1
H277	Ventnor Motor Boat Club	Ventnor City	Atlantic	15.94	0	0
H278	White Cap	Tuckerton	Ocean	28.29	0	0
H279	419 CARSON AVE	Atlantic City	Atlantic	16.40	0	0
H280	Tuckerton Railroad Manahawkin Station	Stafford Township	Ocean	33.82	0	0
H281	Atlantic City Armory	Atlantic City	Atlantic	16.42	0	0
H282	Grassy Sound Bridge (SI&A# 3100005)	Middle Township	Cape May	23.65	1	1
H283	Corson's Inlet Bridge (SI&A # 3100002)	Upper Township	Cape May	16.61	1	1
H284	Atlantic City Fire Station # 6	Atlantic City	Atlantic	15.68	0	0
H285	Great Channel Bridge (SI&A # 0500006)	Middle Township	Cape May	21.43	0	0
H286	Atlantic City Armory	Atlantic City	Atlantic	16.43	0	0
H287	The Strand and Marine Apartments	Atlantic City	Atlantic	15.57	1	1
H288	Stillwell Smith Dwelling	Dennis Township	Cape May	20.33	0	0
H289	Middle Thorofare Bridge (SI&A 3100006)	Lower Township	Cape May	28.97	0	0
H290	Andrew B. Scull House	Egg Harbor	Atlantic	21.50	0	0



Resource Code	Resource Name	Municipality	County	Distance to Closest Turbine (miles)	Visibility Hub Height (DSM + DTM)	Visibility Blade Height (DSM + DTM)
H291	Andrew B. Scull House	Egg Harbor	Atlantic	21.51	0	0
H292	Andrew B. Scull House	Egg Harbor	Atlantic	21.54	0	0
H293	The Strand and Marine Apartments	Atlantic City	Atlantic	15.57	0	0
H294	Andrews House	Tuckerton	Ocean	28.20	0	0
H295	Dorset Avenue Bridge (SI&A# 01V0001)	Ventnor City	Atlantic	15.96	0	0
H296	USCG Station Atlantic City	Atlantic City	Atlantic	16.50	0	0
H297	USCG Station Atlantic City	Atlantic City	Atlantic	16.55	0	0
H298	USCG Station Atlantic City	Atlantic City	Atlantic	16.54	0	0
H299	USCG Station Atlantic City	Atlantic City	Atlantic	16.55	0	0
H300	Life Saving Station #19	Harvey Cedars	Ocean	33.37	0	0
H301	USCG Station Atlantic City	Atlantic City	Atlantic	16.51	0	0
H302	USCG Station Atlantic City	Atlantic City	Atlantic	16.58	0	0
H303	Little Egg Harbor US Life Saving Station #23	Little Egg Harbor	Ocean	21.89	1	1
H304	Life Saving Station #19	Harvey Cedars	Ocean	33.36	0	0
H305	USCG Station Atlantic City	Atlantic City	Atlantic	16.54	0	0
H306	Stillwell Smith Dwelling	Dennis Township	Cape May	20.32	0	0
H307	Stillwell Smith Dwelling	Dennis Township	Cape May	20.32	0	0
H308	Stillwell Smith Dwelling	Dennis Township	Cape May	20.32	0	0
H309	Stillwell Smith Dwelling	Dennis Township	Cape May	20.32	0	0
H310	Wildwood Municipal Building	Wildwood	Cape May	25.61	0	0
H311	Residence [original location]	Avalon	Cape May	18.21	1	1
H312	Goshen United Methodist Church	Middle Township	Cape May	26.00	0	0
H313	George A. Redding Bridge (SI&A # 0506150)	Wildwood	Cape May	26.09	0	0
H314	Little Egg Harbor Yacht Club	Beach Haven	Ocean	24.42	0	0
H315	Residence [original location]	Avalon	Cape May	18.22	0	0
H387	Berry-Gibson Salt Hay Farm	Commercial Township	Cumberland	38.41	0	0
H388	Liberty Apartment Hotel	Atlantic City	Atlantic	15.79	0	0
H389	Pavilion Motor Lodge	Ocean City	Cape May	15.75	0	0
H390	Fountain View Motel	Ocean City	Cape May	15.75	0	0
Eligible Nati	onal Register Resources (Districts)		, ,	20110		
H316	Conovertown Historic District	Galloway	Atlantic	21.52	0	0
H317	Oceanville / Leeds Point / Moss Mill Historic District	Galloway	Atlantic	22.67	0	0
H318	Green Bank Historic District	Washington Township	Burlington	34.77	0	0
H319	West Cape May Historic District	West Cape May	Cape May	32.06	0	0
H320	Wildwoods Shore Resort Historic District	Wildwood Crest Borough	Cape May	25.58	1	1
H321	Eldora Historic District	Dennis Township	Cape May	28.96	0	0
H322	Cape May Courthouse Historic District	Middle Township	Cape May	24.16	0	0
H323	North and South Tuckahoe Historic District	Upper Township	Cape May	23.67	0	0
H324	Cold Spring Historic District	Lower Township	Cape May	30.13	0	0
H325	Goshen Historic District	Middle Township	Cape May	25.08	0	0



Resource Code	Resource Name	Municipality	County	Distance to Closest Turbine (miles)	Visibility Hub Height (DSM + DTM)	Visibility Blade Height (DSM + DTM)
H326	Bass River State Forest Historic District	Bass River Township	Burlington	27.40	1	1
H327	Barnegat Historic District	Barnegat	Ocean	37.40	0	0
H328	Manahawkin Village Historic District	Stafford Township	Ocean	33.47	0	0
H329	Tuckerton Historic District	Tuckerton	Ocean	27.25	0	1
H330	Naval Air Station Wildwood Historic District [Eligible]	Lower Township	Cape May	29.27	0	0
H331	Saint Leonard's Tract Historic District	Ventnor City	Atlantic	15.74	1	1
H332	Camden and Atlantic Railroad Historic District	Atlantic City	Atlantic	16.26	1	1
H333	Atlantic City Railroad Cape May Division Historic District	West Cape May	Cape May	16.27	1	1
H334	South Shore Road Historic District	Absecon City	Atlantic	20.73	0	0
H335	North Shore Road Historic District	Absecon City	Atlantic	21.21	0	0
H336	South Maine Avenue Streetscape	Atlantic City	Atlantic	15.66	1	1
H337	West Jersey and Atlantic Railroad Historic District	Atlantic City	Atlantic	17.92	1	1
H338	South Dennisville Historic District	Dennis Township	Cape May	24.17	0	0
H339	Garden State Parkway Historic District (Burlington)	Port Republic City	Atlantic	27.96	1	1
H340	Garden State Parkway Historic District (Ocean)	Eagleswood	Ocean	30.73	0	0
H341	Garden State Parkway Historic District (Atlantic)	Somers Point City	Atlantic	18.46	1	1
H342	Garden State Parkway Historic District (Cape May)	Lower Township	Cape May	17.86	1	1
H343	Atlantic City Beautiful Historic District	Atlantic City	Atlantic	16.07	0	0
H344	Ann Dover Gardens	Atlantic City	Atlantic	15.80	0	0
H345	Ventnor Avenue Residential Historic District	Ventnor City	Atlantic	15.75	0	0
H346	Grassy Sound Historic District	Middle Township	Cape May	23.80	1	1
H347	West Creek Historic District	Eagleswood	Ocean	29.89	0	0
H348	Bay Front Historic District (Boundary Increase)	Somers Point City	Atlantic	18.45	0	0
H349	Morris Beach Historic District	Egg Harbor Township	Atlantic	19.67	1	1
H350	Bay Front Historic District Extension (745-820 Shore Road)	Somers Point City	Atlantic	18.46	0	0
Locally Design	gnated Historic Resources (Points & Structures)					
H351	Sunny Brae	Tuckerton	Ocean	28.27	0	0
H352	Dr. Mason's	Tuckerton	Ocean	28.35	0	0
H353	Eliza C. Tucker Page House	Tuckerton	Ocean	28.34	0	0
H354	J.D. Thompson House	Tuckerton	Ocean	28.36	0	0
H355	Effie Allen House	Tuckerton	Ocean	28.37	0	0
H356	Captain Napoleon Bonaparte Horner House	Tuckerton	Ocean	28.33	0	0
H357	First Presbyterian Church of Tuckerton	Tuckerton	Ocean	28.33	0	0
H358	Whitley's "Party Boat Captain House"	Tuckerton	Ocean	28.49	0	0
H359	Old Grist Mill (Tuckerton M.U.A. Building)	Tuckerton	Ocean	28.35	0	0
H360	Tuckerton Methodist Cemetery	Tuckerton	Ocean	28.49	0	0



Resource Code	Resource Name	Municipality	County	Distance to Closest Turbine (miles)	Visibility Hub Height (DSM + DTM)	Visibility Blade Height (DSM + DTM)
H361	Child's Store	Tuckerton	Ocean	28.37	0	0
H362	Parson's (John Hanson House)	Tuckerton	Ocean	28.27	0	0
H363	Tuckerton Borough Hall	Tuckerton	Ocean	28.21	0	0
H364	313 South Green Street	Tuckerton	Ocean	28.08	0	0
H365	Joseph Sapp Farmhouse	Tuckerton	Ocean	28.21	0	0
H366	Attorney Quinlan's Office	Tuckerton	Ocean	28.35	0	0
H367	Mouse Factory	Tuckerton	Ocean	28.32	0	0
H368	Attorney Quinlan's Office	Tuckerton	Ocean	28.35	0	0
H369	Leah Blackman House	Tuckerton	Ocean	28.13	0	0
H370	Attorney Quinlan's Office	Tuckerton	Ocean	28.37	0	0
H371	Tuckerton Library	Tuckerton	Ocean	27.83	0	0
H372	Austin House	Tuckerton	Ocean	28.37	0	0
H373	Masonic Hall (Tuckerton Lodge #4)	Tuckerton	Ocean		0	0
H374	, , ,			28.47	0	0
	Captain Samuel Lippincott House	Tuckerton	Ocean	28.70		_
H375	William Graham House	Tuckerton	Ocean	27.97	0	0
H376	Tuckerton Library	Tuckerton	Ocean	27.83	0	0
H377	Attorney Quinlan's Office	Tuckerton	Ocean	28.37	0	0
H378	First Presbyterian Church of Tuckerton	Tuckerton	Ocean	28.34	0	0
	gnated Historic Resources (Districts)			04.00		
H379 H380	Greater Beach Haven Historic District Bed and Breakfast Overlay Zone	Beach Haven Beach Haven	Ocean	24.09 24.36	0	0
H381	Cape May Local Historic District	West Cape May	Ocean Cape May	30.49	1	1
H382	Ocean City Historic District (Local)	Ocean City	Cape May	15.81	0	1
H383	Tuckerton Historic District [locally-designated boundaries]	Tuckerton	Ocean	27.79	0	0
OTHER RI	ESOURCES					
State Scenic	Byways					
R1	Bayshore Heritage Byway	Cape May Point, Commercial Township, Dennis Township, Lower Township, Maurice River Township, Middle Township, West Cape May	Cape May, Cumberland	24.48	1	1
R2	Pine Barrens Byway	Bass River Township, Corbin City, Dennis Township, Egg Harbor, Estell Manor, Galloway, Hamilton, Little Egg Harbor, Maurice River Township, Mullica Township, Port Republic, Tuckerton, Upper Township, Washington Township, Weymouth, Woodbine	Atlantic, Burlington, Cape May, Cumberland, Ocean	23.11	1	1
National Wil	d and Scenic Rivers					
R3	Great Egg Harbor Wild and Scenic River	Buena Vista, Corbin City, Egg Harbor, Estell Manor, Folsom, Galloway, Hamilton, Somers Point, Upper Township, Weymouth	Atlantic, Cape May	26.68	1	1
R4	Maurice Wild and Scenic River	Commercial Township, Maurice River Township, Millville, Vineland	Atlantic, Cumberland	33.99	0	0
Waterbodies		E 11 1 00	A.UC.	00.15		
R5	Egg Harbor City Lake	Egg Harbor City	Atlantic	32.15	0	0
R6	Patcong Lake	Egg Harbor	Atlantic	21.49	0	0



Resource Code	Resource Name	Municipality	County	Distance to Closest Turbine (miles)	Visibility Hub Height (DSM + DTM)	Visibility Blade Height (DSM + DTM)
R7	Oswego Lake	Washington	Burlington	39.66	0	0
R8	Pohatcong Lake	Little Egg Harbor, Tuckerton	Ocean	28.31	0	0
R9	Settin Pond	Stafford Township	Ocean	35.25	0	1
R10	Lake Lily	Cape May Point	Cape May	33.79	0	0
R11	East Creek Pond	Dennis Township	Cape May	28.46	0	0
R12	Pancoast Mill Pond	Buena Vista	Atlantic	39.03	0	0
R13	Bargaintown Pond	Egg Harbor, Linwood, Northfield	Atlantic	20.35	0	0
R14	Harrisville Pond	Bass River Township, Washington	Burlington	36.03	0	0
R15	Wells Mills Reservoir	Ocean Township	Ocean	40.00	0	0
R16	Lighthouse Pond	Cape May Point, Lower Township	Cape May	33.65	0	0
R17	Five Acre Pond	Estell Manor	Atlantic	28.14	0	0
R18	Tuckahoe Lake	Upper Township	Cape May	22.32	0	0
R19	English Creek Pond	Egg Harbor City	Atlantic	23.53	0	0
R20	Atlantic City Reservoir	Absecon, Egg Harbor, Galloway	Atlantic	22.24	0	1
R21	Holiday Lake	Stafford Township	Ocean	36.36	0	0
R22	Shell Pond	Stafford Township	Ocean	34.95	0	1
R23	Lake Lenape	Hamilton	Atlantic	30.64	0	0
R24	Pickle Factory Pond	Dennis Township, Maurice River Township	Cape May, Cumberland	29.80	0	0
R25	Clint Millpond	Dennis Township, Middle Townships	Cape May	23.87	0	0
R26	Warners Mill Pond	Estell Manor	Atlantic	27.22	0	0
R27	Maple Lake	Estell Manor	Atlantic	29.81	0	0
R28	Little Goose Pond	Hamilton	Atlantic	32.11	0	0
R29	Big Goose Pond	Galloway, Hamilton	Atlantic	32.29	0	0
R30	Nescochague Lake	Mullica Township	Atlantic	38.15	0	0
R31	Moss Mill Lake	Galloway	Atlantic	26.14	0	0
R32	North Pond	Stafford Township	Ocean	32.97	0	1
R33	Marshelder Pond	Stafford Township	Ocean	34.02	0	1
R34	Haywood Oyster Pond	Stafford Township	Ocean	34.97	0	1
R35	Makepeace Lake	Hamilton	Atlantic	35.13	0	0
R36	Atlantic City Reservoir	Egg Harbor	Atlantic	23.40	0	0
R37	Pennsylvania Ponds	Middle Township	Cape May	27.19	0	0
R38	Stephen Lake	Estell Manor	Atlantic	28.15	0	0
R39	Lily Lake	Galloway	Atlantic	22.69	0	0
R40	Lake Absegami	Bass River Township	Burlington	31.07	0	0
R41	Meyers Pond	Stafford Township	Ocean	30.77	0	1
R42	Log Creek Pond	Stafford Township	Ocean	32.83	0	1
R43	Standing Pond	Stafford Township	Ocean	33.65	0	1
R44	Knoll Pond	Barnegat	Ocean	35.69	0	1
R45	Oyster Pond	Barnegat	Ocean	35.98	0	1
R46	Kay Pond	Middle Township	Cape May	28.04	0	0
R47	Ludlams Pond	Dennis Township	Cape May	25.66	0	0
R48	Johnson Pond	Dennis Township	Cape May	24.90	0	0
R49	Martha Pond	Bass River Township, Washington	Burlington	36.88	0	0
R50	Mill Pond	Port Republic	Atlantic	26.64	0	0
R51	Oswego Lake	Bass River Township, Washington	Burlington	39.11	0	0
R52	Manahawkin Lake	Stafford Township	Ocean	33.85	0	0
R53	Hoffmans Mill Pond	Maurice River Township	Cumberland	30.74	0	0
R54	Pumping Station Pond	Middle Township	Cape May	28.42	0	0
R55	Hands Mill Pond	Maurice River Township	Cumberland	29.82	0	0
R56	Magnolia Lake	Dennis Township	Cape May	20.03	0	0



Resource Code	Resource Name	Municipality	County	Distance to Closest Turbine (miles)	Visibility Hub Height (DSM + DTM)	Visibility Blade Height (DSM + DTM)
R57	Batsto Lake	Washington	Burlington	38.37	0	0
R58	Collins Lower Tide Pond	Barnegat	Ocean	35.68	0	1
R59	Harry Pond	Barnegat	Ocean	35.75	0	1
R60	Laurel Lake	Commercial Township, Millville	Cumberland	37.95	0	0
R61 R62	Daveys Lake Menantico Lake	Lower Township Vineland	Cape May Cumberland	33.65 38.61	0	0
R63	Cumberland Pond	Maurice River Township	Cumberland	35.37	0	0
R64	Lake Nummy	Dennis Township	Cape May	27.29	0	0
R65	Collins Upper Tide Pond	Barnegat	Ocean	35.89	0	1
R66	Arnold Pond	Barnegat	Ocean	36.37	0	1
Cemeteries						
R67	Absecon Presbyterian Church Cemetery	Absecon	Atlantic	21.51	0	0
R68	Absecon United Methodist Church Cemetery	Absecon	Atlantic	21.35	0	0
R69	Adams Cemetery	Port Republic	Atlantic	26.82	0	0
R70	Asbury Methodist Episcopal Church Cemetery	Egg Harbor Township	Atlantic	23.65	0	0
R71	Asbury United Methodist Cemetery	Middle Township	Cape May	21.32	0	0
R72	Atlantic City Cemetery/Greenwood Cemetery	Pleasantville	Atlantic	20.40	0	0
R73	Atlantic County Veterans Cemetery	Estell Manor	Atlantic	27.41	0	0
R74	Barnegat Memorial Cemetery	Barnegat Township	Ocean	37.68	0	0
R75	Batsto-Pleasant Mills Cemetery	Mullica Township	Atlantic	38.44	0	0
R76	Bethlehem Evangelical Lutheran Cemetery	Weymouth Township	Atlantic	31.73	0	0
R77	Calvary Baptist Church Cemetery	Dennis Township	Cape May	20.21	0	0
R78	Cape May County Veteran's Cemetery	Middle Township	Cape May	22.88	1	1
R79	Cedar Grove Cemetery	Ocean Township	Ocean	40.00	0	0
R80	Household of Ruth Cemetery	Middle Township	Cape May	26.43	0	0
R81	Saint Casimir Catholic Cemetery	Dennis Township	Cape May	26.62	0	0
R82	ST NICHOLAS ORTHODOX CHURCH CEMETERY	Millville	Cumberland	39.27	0	0
R83	St. Mary's Cemetery	Stafford Township	Ocean	36.26	0	0
R84	Estell Manor Community Church Cemetery	Estell Manor	Atlantic	30.58	0	0
R85	Bethlehem Missionary Baptist Church Cemetery	Buena Vista Township	Atlantic	39.99	0	0
R86	Lower Bank Cemetery	Washington Township	Burlington	33.71	0	0
R87	St. Mary's Cemetery	Lower Township	Cape May	31.64	0	0
R88	Cold Spring Cemetery	Lower Township	Cape May	30.54	0	0
R89	Tiffereth Israel Cemetery	Woodbine Borough	Cape May	23.12	0	0
R90	Heislerville Methodist Church Cemetery	Maurice River Township	Cumberland	34.01	0	0
R91	Seaside Cemetery	Upper Township	Cape May	18.16	0	0
R92	Holy Cross Cemetery	Hamilton Township	Atlantic	28.56	0	0
R93	Mt. Calvary Cemetery	Egg Harbor Township	Atlantic	21.33	0	0
R94	First Baptist Cemetery	Middle Township	Cape May	24.42	0	0
R95	Port Elizabeth United Methodist Church Cemetery	Maurice River Township	Cumberland	35.64	0	0
R96	Cumberland United ME Church Cemetery	Maurice River Township	Cumberland	35.45	0	0



Resource Code	Resource Name	Municipality	County	Distance to Closest Turbine (miles)	Visibility Hub Height (DSM + DTM)	Visibility Blade Height (DSM + DTM)
R97	Egg Harbor Cemetery	Egg Harbor City	Atlantic	32.40	0	0
R98	Eldora Cemetery	Dennis Township	Cape May	29.57	0	0
R99	Fairview Memorial Cemetery	Middle Township	Cape May	23.68	0	0
R100	Friends Central Cemetery	Linwood	Atlantic	19.54	0	0
R101	Friends Meeting Cemetery	Barnegat Township	Ocean	37.40	0	0
R102	Germania Cemetery	Galloway Township	Atlantic	29.85	0	0
R103	Green Bank Methodist Cemetery	Washington Township	Burlington	34.60	0	0
R104	Green Creek Bethel United Methodist Church Cemetery	Middle Township	Cape May	28.65	0	0
R105	Greenwood Cemetery	Tuckerton Borough	Ocean	28.76	0	0
R106	Head of River Cemetery	Estell Manor	Atlantic	27.66	0	0
R107	Hillside Cemetery	Bass River Township	Burlington	30.04	0	0
R108	Historic Union Cemetery	Dennis Township	Cape May	24.35	0	0
R109	John Wesley Cemetery	Middle Township	Cape May	23.06	0	0
R110	Laurel Memorial Cemetery	Egg Harbor Township	Atlantic	25.87	0	0
R111	Leeds Point Community Church Cemetery	Galloway Township	Atlantic	23.53	0	0
R112	Leesburg Cemetery	Maurice River Township	Cumberland	34.38	0	0
R113	Miller Cemetery	Bass River Township	Burlington	29.85	0	0
R114	Mount Pleasant United Methodist Cemetery	Pleasantville	Atlantic	20.58	0	0
R115	Mt. Olive Baptist Church Cemetery	Middle Township	Cape May	23.09	0	0
R116	Ocean Community Cemetery	Ocean Township	Ocean	40.00	0	0
R117	Ocean County Memorial Park	Ocean Township	Ocean	40.00	0	0
R118	Oceanville Cemetery	Galloway Township	Atlantic	23.25	0	0
R119	Old Manahawkin Cemetery	Stafford Township	Ocean	33.96	0	0
R120	Old Methodist Cemetery	Tuckerton Borough	Ocean	28.49	0	0
R121	Padre Pio Parish	Vineland	Cumberland	38.57	0	0
R122	Palestine Cemetery	Egg Harbor Township	Atlantic	22.63	0	0
R123	Pine Forest Pet Cemetery	Stafford Township	Ocean	38.27	0	0
R124	Port Elizabeth United Methodist ChurchCemetery	Maurice River Township	Cumberland	35.60	0	0
R125	Presbyterian Cemetery	Hamilton Township	Atlantic	30.43	0	0
R126	Reevestown Cemetery	Barnegat Township	Ocean	39.98	0	0
R127	Resurrection Cemetery	Dennis Township	Cape May	21.12	0	0
R128	Rodef Sholom Cemetery	Egg Harbor Township	Atlantic	22.42	0	0
R129	Seaville Methodist Cemetery	Upper Township	Cape May	19.41	0	0
R130	Smithville Methodist Episcopal Church Cemetery	Galloway Township	Atlantic	24.19	0	0
R131	St. Bernard Cemetery	Weymouth Township	Atlantic	31.85	0	0
R132	St. Mary's Cemetery	Vineland	Cumberland	38.61	0	0
R133	Steelmantown Cemetery	Upper Township	Cape May	25.58	0	0
R134	Tabernacle Methodist Church Cemetery	Lower Township	Cape May	29.77	0	0
R135	Trinity Methodist Cemetery	Upper Township	Cape May	18.26	0	0



Resource Code	Resource Name	Municipality	County	Distance to Closest Turbine (miles)	Visibility Hub Height (DSM + DTM)	Visibility Blade Height (DSM + DTM)
R136	Union Cemetery-Mays Landing	Hamilton Township	Atlantic	28.88	0	0
R137	Wesley Methodist Churchyard	Upper Township	Cape May	21.54	0	0
R138	Weymouth Cemetery	Hamilton Township	Atlantic	35.32	0	0
R139	Woodbine Cemetery	Upper Township	Cape May	25.75	0	0
R140	Woodland Cemetery	Dennis Township	Cape May	20.45	0	0
R141	Zion Cemetery	Egg Harbor Township	Atlantic	20.92	0	0
R142	Beach Avenue Cemetery	Stafford Township	Ocean	33.81	0	0
R143	Goshen Methodist Cemetery	Middle Township	Cape May	25.95	0	0
R144	Greenwood Cemetery	Stafford Township	Ocean	33.50	0	0
R145	Haleyville Cemetery	Commercial Township	Cumberland	36.80	0	0
R146	John C. Shinn Post #6 GAR Cemetery	Commercial Township	Cumberland	36.42	0	0
R147	Maurice River Friends Quaker Burial Ground	Maurice River Township	Cumberland	35.89	0	0
R148	Rio Grande Cemetery	Middle Township	Cape May	27.54	0	0
R149	Salem Cemetery	Pleasantville	Atlantic	20.09	0	0
R150	St. Elizabeth's Cemetery	Middle Township	Cape May	25.22	0	0
R151	Tuckahoe United Methodist Church Cemetery	Upper Township	Cape May	24.08	0	0
R152	West Creek Cemetery	Eagleswood Township	Ocean	29.89	0	0
R153	Woodbine Brotherhood Cemetery	Woodbine Borough	Cape May	26.17	0	0